
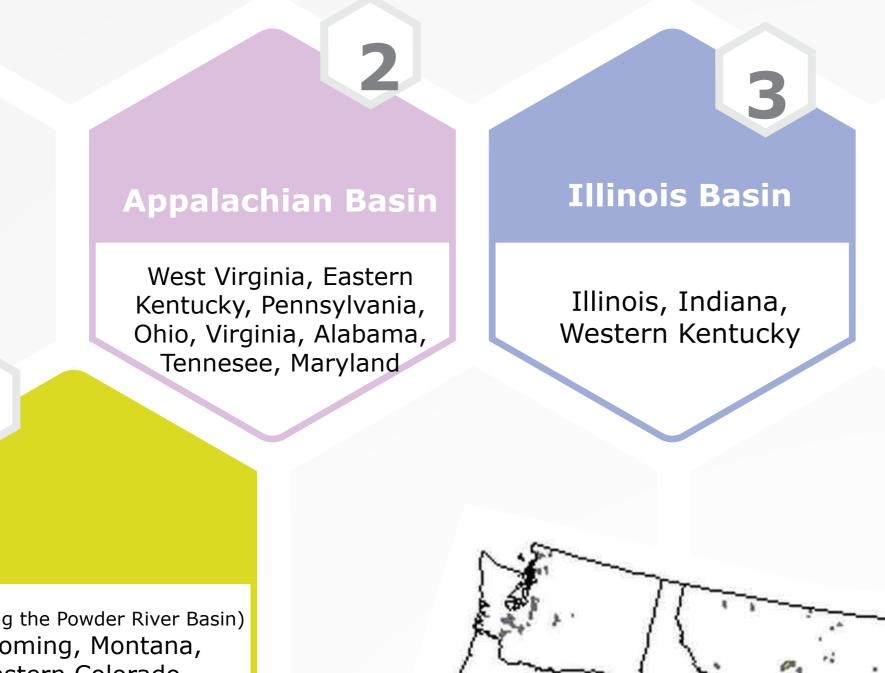
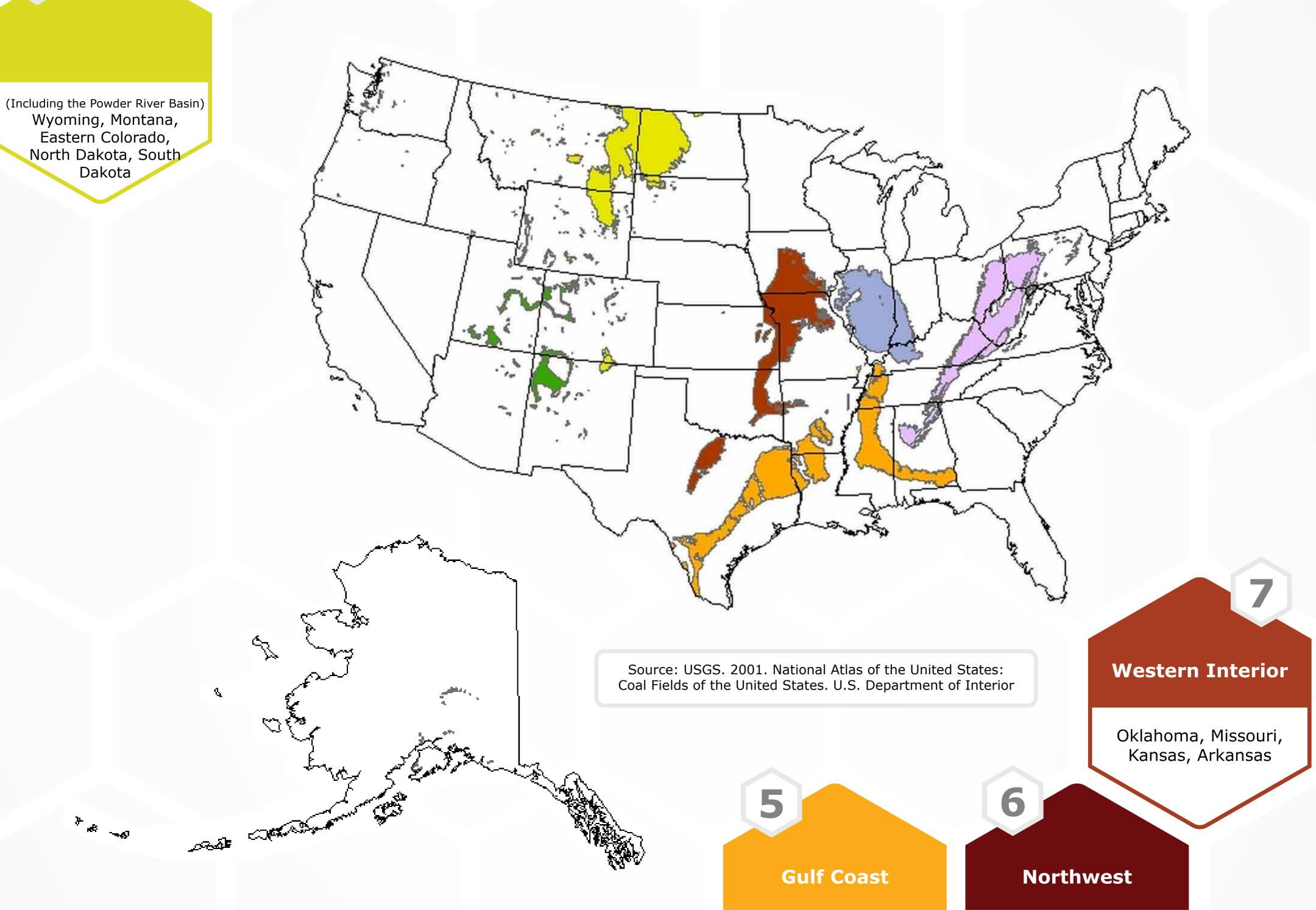
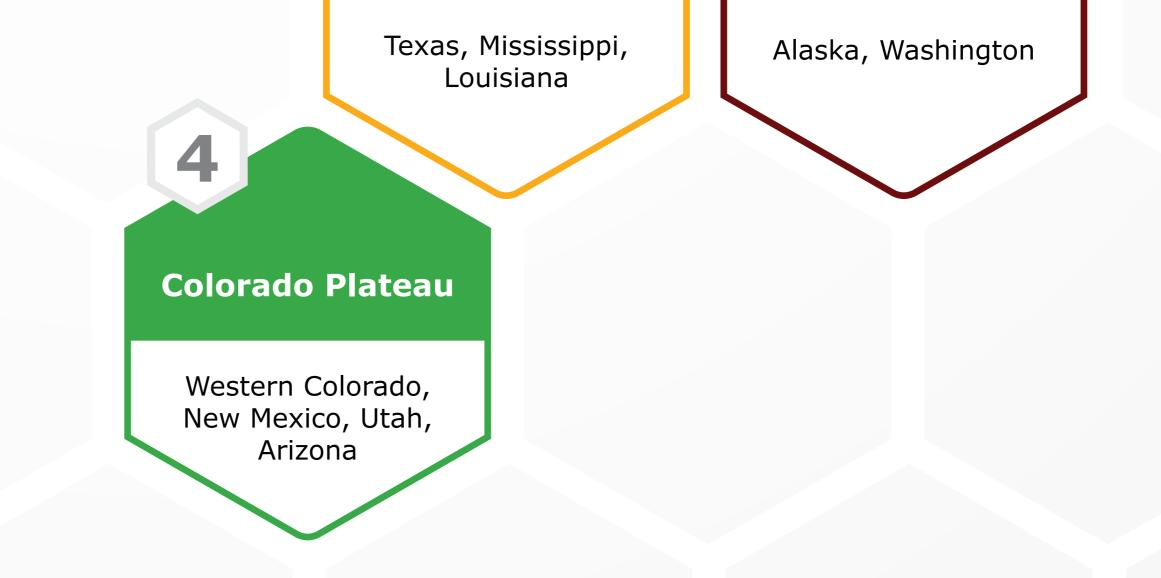
## Stream Protection Rule



## **Coal Regions**







*Note 1:* This map displays coal deposits in the seven coal-producing regions. The regions are numbered from 1-7 by the amount of coal produced in 2012, with Region 1 having the highest production and Region 7 the lowest.

*Note 2:* The bottom half of the hexagon for each region lists the states that currently produce coal within that region or, in the case of Washington, that have produced coal within the past decade.