

The boundaries of the regular blocks are 4,800 international meters on a side and contain 2,304 hectares. The regular boundaries are defined in terms of X and Y coordinates of the Universal Transverse Mercator Grid System based on the Geodetic Reference System (GRS) 1980 Ellipsoid.

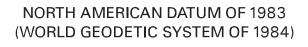
Onshore planimetric base compilation is from Alaska Department of Natural Resources, 1:250,000 U.S.G.S. quadrangle maps dated 1950's to 1980's.

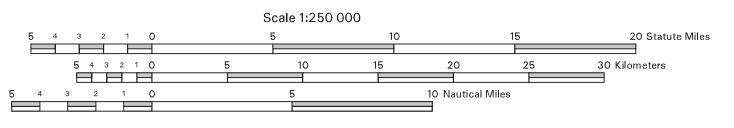
This revised diagram supersedes protraction diagram DEMARCATION POINT NR07-05, approved 01-FEB-1996.

The coordinate values appearing on this document were derived using NAD 83/WGS 84.

The State Seaward Boundary and Limit of "8(g) Zone" lines depicted hereon reflect the official federal position for Submerged Lands Act and OCS Lands Act purposes. The areas of the fractional blocks abutting these lines have been determined and are as depicted on the Supplemental Official OCS Block Diagrams (SOBD's). Consult the SOBD's for official descriptions and approval dates.

Copies of these diagrams and other information may be obtained at the appropriate MMS OCS Region, Office of Program Services.

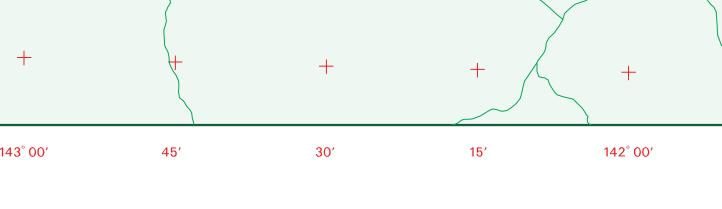




## OUTER CONTINENTAL SHELF OFFICIAL PROTRACTION DIAGRAM

Legend: \_\_\_\_\_ State Seaward Boundary Limit of "8(g) Zone"

UNITED STATES DEPARTMENT OF THE INTERIOR MINERALS MANAGEMENT SERVICE



## LOCATION DIAGRAM

| FLAXMAN ISLAND          | BARTER ISLAND                   | MACKENZIE<br>CAN NORTH<br>NB07-04 |
|-------------------------|---------------------------------|-----------------------------------|
| MT MICHELSON<br>NR06-06 | DEMARCATION<br>POINT<br>NR07-05 | MACKENZIE<br>CANYON<br>NR07-06    |
|                         |                                 |                                   |

This diagram is prepared in accordance with 30 CFR 256.8

For the Director

Seland & Anmahlen

Chief, Leasing Division, Mapping and Boundary Branch Denver, Colorado Date 30-SEP-1997

Revised

