

The boundaries of the regular blocks are 4,800 international meters on a side and contain 2,304 hectares. The regular boundaries are defined in terms of X and Y coordinates of the Universal Transverse Mercator Grid System based on the Geodetic Reference System (GRS) 1980 Ellipsoid.

Onshore planimetric base compilation is from NOAA 1:70 000 Digital Shoreline, v1B, September, 1994.

The areas along the Cordell Bank and the Gulf of the Farallones National Marine Sanctuary boundaries have been determined and are as depicted on the Supplemental Official OCS Block Diagrams (SOBD's). Consult the SOBD's for official descriptions and approval dates.

The Submerged Lands Act Boundary and Limit of "8(g) Zone" lines depicted hereon reflect the official federal position for Submerged Lands Act and OCS Lands Act purposes. The areas of the fractional blocks abutting these lines have been determined and are as depicted on the Supplemental Official OCS Block Diagrams (SOBD's). Consult the SOBD's for official descriptions and approval dates.

Copies of these diagrams and other information may be obtained at the appropriate MMS OCS Region.

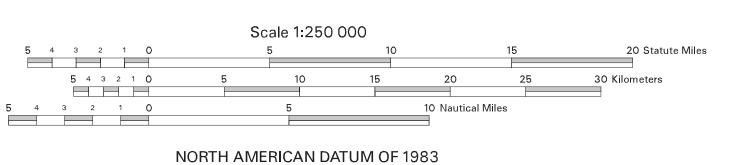
National Marine Sanctuary Federal Withdrawal

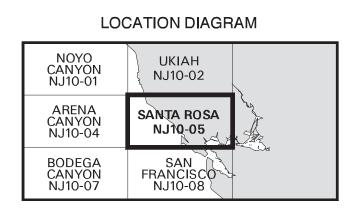
OUTER CONTINENTAL SHELF OFFICIAL PROTRACTION DIAGRAM


UNITED STATES DEPARTMENT OF THE INTERIOR

MINERALS MANAGEMENT SERVICE

(WORLD GEODETIC SYSTEM OF 1984)







NJ10-05