


U.S. Department of the Interior Minerals Management Service Gulf of Mexico OCS Region Leasing Activities Information

# WESTERN GULF OF MEXICO LEASE SALE 192 August 18, 2004

# UNLEASED SPLIT BLOCKS AND AVAILABLE UNLEASED ACREAGE OF BLOCKS WITH ALIQUOTS AND IRREGULAR PORTIONS UNDER LEASE OR DEFERRED

For Oil and Gas Leases in the Gulf of Mexico



#### UNLEASED SPLIT BLOCKS AND AVAILABLE UNLEASED ACREAGE OF BLOCKS WITH ALIQUOTS AND IRREGULAR PORTIONS UNDER LEASE OR DEFERRED

#### **INSTRUCTION TO BIDDERS**

This package identifies the unleased Federal acreage along the offshore Texas/Federal boundary, United States/Mexico maritime boundary and available unleased acreages of blocks with portions under lease or deferred. If a block is bid upon, all available unleased Federal acreage within that block must be bid upon.

Method of bidding – As described in the final Notice of Lease Sale 192.

Split and irregular blocks leased as a result of the sale will be legally described by using X and Y coordinates. Any specific questions pertaining to the unleased split blocks, or those with portions under lease, should be referred to Ms. Pat Bryars (504) 736-2763.

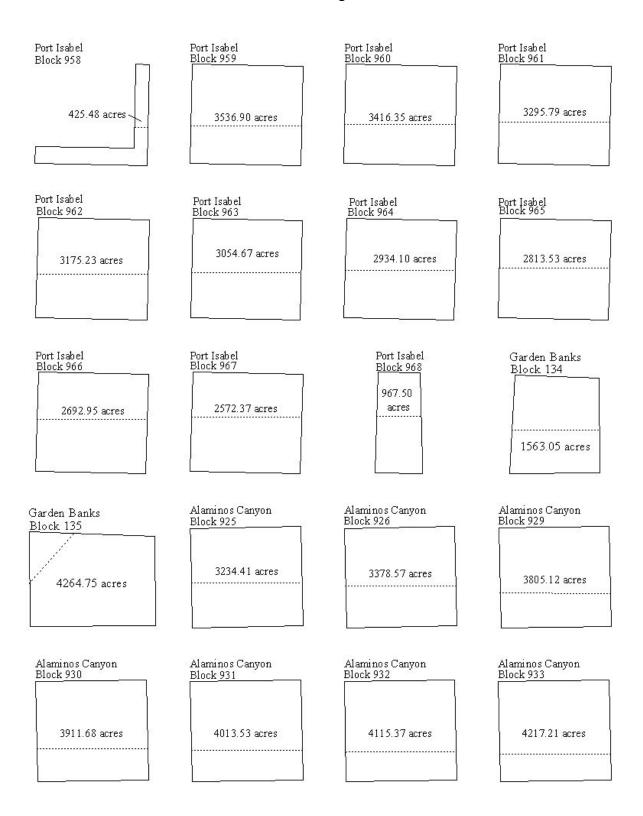
Blocks Listed By Map Area And Block Number Sequence (Protraction Number Order)


<u>MAP AREA NAME</u> <u>&amp; NUMBER</u>	<u>BLOCK</u>	<u>MAP AREA NAME</u> <u>&amp; NUMBER</u>	<u>BLOCK</u>	MAP AREA NAME & NUMBER	<u>BLOCK</u>
Port Isabel	958	Keathley Canyon	199	Sigsbee	344
NG14-06	959	NG15-05	969	Escarpment	345
	960		970	NG15-08	346
	961		971	(continued)	347
	962		972		348
	963		973		349
	964		974		
	965		975	South Padre Island	1027
	966		976	TX1	1043
	967		977		1044
	968		978		1049
			979		1064
Garden Banks			980		1069
NG15-02	134				1070
	135	Sigsbee Escarpment	12		1085
Alaminos Canyon	025	NG15-08	13		1090
NG15-04	925		14		1105
	926 020		58 50		1110
	929 930		59 60		1126
	930 931		104		1130
	931		104		1131
	932		105		1146
	941		150	South Padre Island	1160
	992		150	East	1161
	993		191	TX1A	1162
	996		196		A84
	1000		240		A85
	1001		241		A86
	1002		285		A87
	1003		286		A89
	1004		287		A90
	1005		288		
	1006		289		
	1007		290		
	1008		291		
	1009		292		
			293		
			294 205		
			295		
			296 207		
			297 298		
			298 342		
			342 343		
			545		
		1		I	


# **WESTERN GULF OF MEXICO LEASE SALE 192** Blocks Listed By Map Area And Block Number Sequence (*continued*)


<u>MAP AREA NAME</u> <u>&amp; NUMBER</u>	<u>BLOCK</u>	MAP AREA NAME <u>&amp; NUMBER</u>	<u>BLOCK</u>	MAP AREA NAME <u>&amp; NUMBER</u>	<u>BLOCK</u>
North Padre Island TX2	<ul> <li>883</li> <li>924</li> <li>939</li> <li>944</li> <li>959</li> <li>964</li> <li>965</li> <li>980</li> <li>985</li> <li>1001</li> <li>1006</li> <li>1007</li> <li>1022</li> <li>724</li> </ul>	Matagorda Island TX4	527 558 592 599 601 624 625 626 634 658 664 690 695 718 719	Galveston TX6	103 145 150 182 188 189 214 220 221 222 245 275 280 281 304
Mustang Island TX3	724 744 745 750 751 770 775 776 793 798 799 816 821 822 838 842 843 859	Brazos TX5	<ul> <li>335</li> <li>341</li> <li>364</li> <li>365</li> <li>367</li> <li>374</li> <li>400</li> <li>401</li> <li>402</li> <li>409</li> <li>410</li> <li>411</li> <li>438</li> <li>448</li> </ul>	High Island TX7	304 305 311 312 23 31 55 63 64 97 98 105 135 136 154 155
	864 879 880		449 450 452 477 479 489	High Island South TX7B High Island East & South TX7C	A-513 A-374 A-383 A-388 A-399 A-401


#### WESTERN GULF OF MEXICO LEASE SALE 192 Block Diagrams




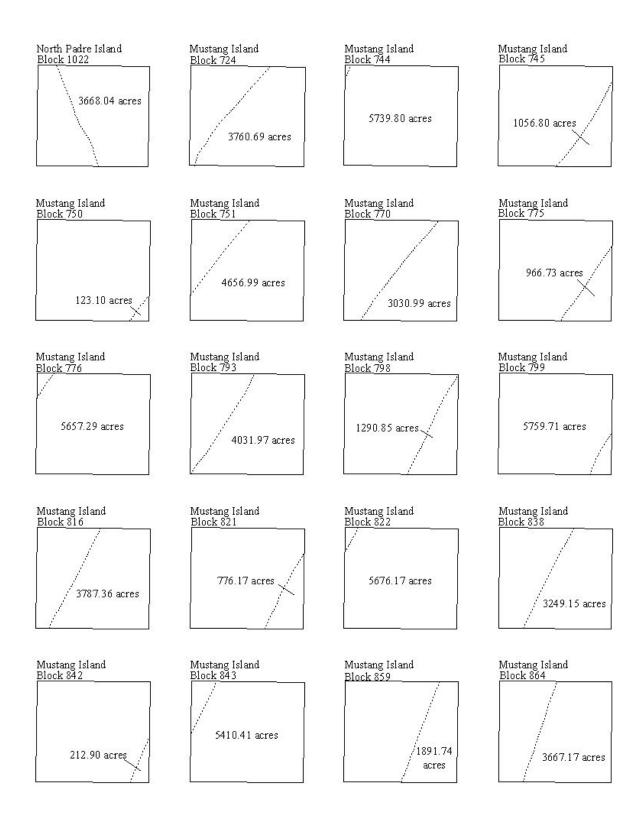





















### Block Diagrams

(continued)

