

Mineral Resources Program

Industrial Minerals Activities

Kathleen M. Johnson, Program Coordinator Sharon M. Swanson, Associate Program Coordinator

Acknowledgments

This presentation includes major contributions from the following USGS scientists:

- Nora Foley Ayuso
- William Langer
- James Bliss



Content Accuracy, Completeness, and Usability of USGS Data and Information

We make every effort to provide and maintain accurate, complete, usable, and timely information on our web sites. However, some USGS data and information accessed through these pages may, of necessity, be preliminary in nature and presented prior to final review and approval by the Director of the USGS. These data and information are provided with the understanding that they are not guaranteed to be correct or complete. Users are cautioned to consider carefully the provisional nature of these data and information before using them for decisions that concern personal or public safety or the conduct of business that involves substantial monetary or operational consequences. Conclusions drawn from, or actions undertaken on the basis of, such data and information are the sole responsibility of the user.



Mineral Resources Program Industrial Minerals Projects

Research Activities


- National Industrial Minerals Project
- Eastern, Central, & Western Regions of U.S.

Minerals Information Activities

- Information on production, consumption, reserves
- Trends in industry markets, supply and demand



Industrial Minerals - Background





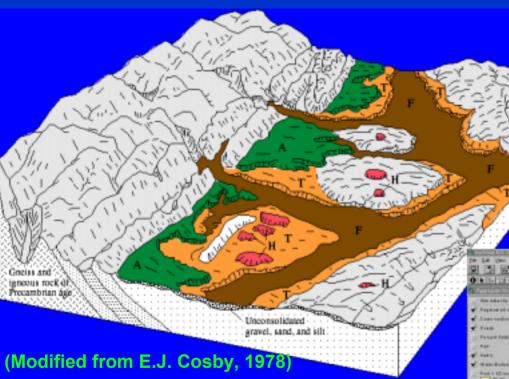
National Industrial Minerals Projects

Objectives:

- Develop new and emerging approaches, methods, and modeling applications in industrial minerals.
- Conduct research on a variety of science research topics.
- Provide a National perspective for scientific activities in industrial minerals.
- Utilize a readily available outlet for industrial minerals information.



Infrastructure Resources Project Sand and Gravel Models



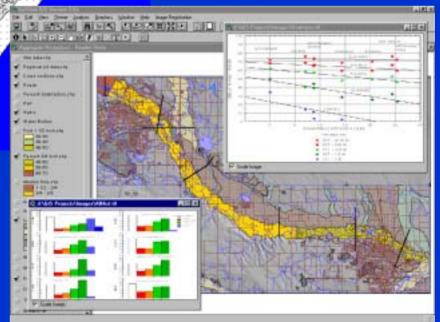
■Physical and mineralogical properties as a function of location along stream.

■Physical and mineralogical properties as a function of source area.

More efficient resource assessments

Objective decision-making support.





Research Topics Include:

- Processes that form industrial minerals
- Environmental consequences of extracting industrial minerals
- Identification of mineralogical and geochemical characteristics that may have an impact of health of humans or other biota
- Geosocietal factors of industrial minerals development and reclamation



Geophysical Applications Regional Models

Prediction of water table

Ground-Penetrating Radar



(U. S. Geological Survey photo by Dave Sutphin)





(U. S. Geological Survey photo by Nora Foley Ayuso)

Clay Studies

- Pb, As, Se, REE
- Behavior during formation of clay deposits and mobility during mining
- HAPs Elements associated with clays in brickmaking (Fluorine)

Kaolinite Studies - Gallium

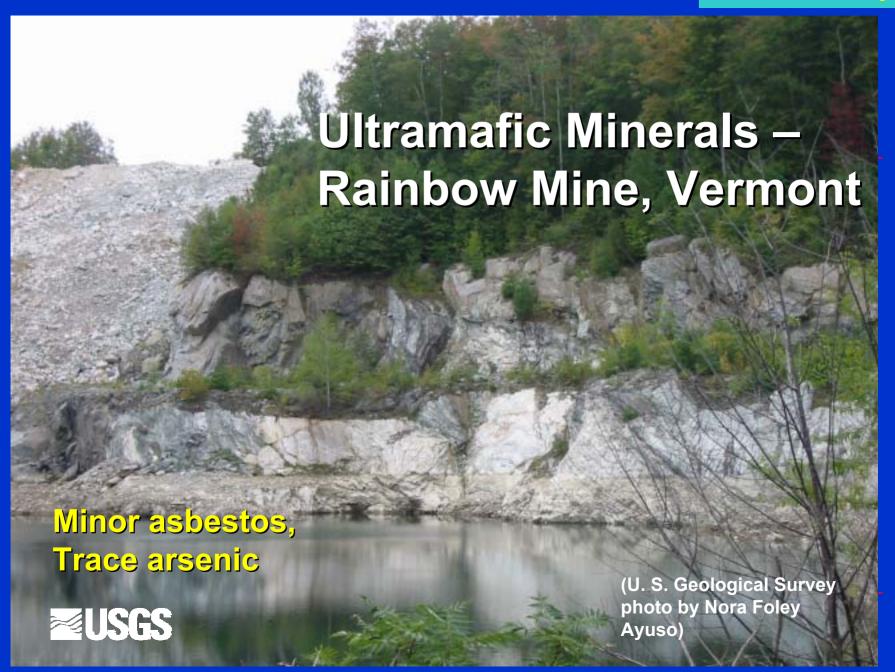
- Content in clays/residual environments
- No domestic sources imported from France,
 Kazakhstan, and Russia

Uses:

- Semiconductors
- Solid-state devices
- Conversion of electricity to coherent light

- Mirrors
- Solar neutrinos
- -Alloying





National Industrial Minerals Projects

Objectives:

- Develop new and emerging approaches, methods, and modeling applications in industrial minerals.
- Conduct research on a variety of science research topics.
- Provide a National perspective for scientific activities in industrial minerals.
- Utilize a readily available outlet for industrial minerals information.



Research Topics – FY 2003:

- Aggregates
- Clays
- Ultramafic minerals
- Geophysical applications
- Megaquarries

- Manufactured sand
- Carbonate rocks
- Diatomite
- Gallium
- Barite
- Diamonds
- Garnets



Industrial Minerals in Lacustrine Systems

- Regional to local controls on diatomite formation
- Controls on basin development: climate, tectonism, volcanism on metal and diatomite deposits
- Other minerals: gypsum, halite, sodium carbonate, zeolites, magnesite, lithium, clays



(Photo from Bureau of Land Management, Wyoming)

Barite

- Weighting agent in drilling fluids
- 87% barite imported (mostly from China)
- No government stockpile of barite



Garnet

- Preferred mineralogy, size, angularity
- Abrasives, filtration, gemstones
- Objective Determine controls in development of major garnet placer deposits



National Industrial Minerals Projects

Objectives:

- Develop new and emerging approaches, methods, and modeling applications in industrial minerals.
- Conduct research on a variety of science research topics.
- Provide a National perspective for scientific activities in industrial minerals.
- Utilize a readily available outlet for industrial minerals information.



Development of Industrial Minerals – Emerging Issues

Geosocietal Issues of Industrial Minerals Development:

- Visualization methods
- Sustainable mineral resource management



Visual Resource Management for the Mining Industry

Beauty, whether it is man-made or natural, can never be accurately measured. There is no reason, however, why it should not be modeled. By defining the variables associated with an object and a subject's perception of it, a reasonable understanding of aestheticism may be attained. (Coomber and Biswas)





Infrastructure Resources Project

Resource Conflicts

 Pump jacks, tanks, pipelines, pads, and access necessary for energy development.

Surface rights versus mineral rights.

Collaborative planning.

Objective decision-making support

Outside expertise







Megaquarries -- Topics of Study

- Economic factors
- Production trends
- Cost trends



Megaquarries - Goals

- Geologic modeling
- Characteristics of deposits
- Areas permissive/not permissive for development
- Distribution models, points of consumption, use
- Hypothetical development and economic scenarios



National Industrial Minerals Projects

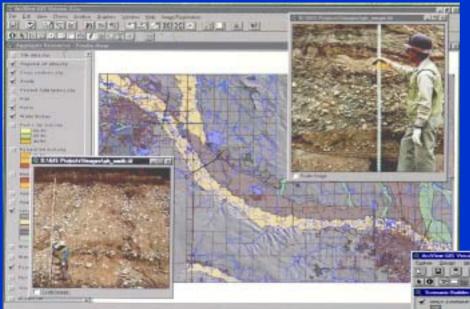
Objectives:

- Develop new and emerging approaches, methods, and modeling applications in industrial minerals.
- Conduct research on a variety of science research topics.
- Provide a National perspective for scientific activities in industrial minerals.
- Utilize a readily available outlet for industrial minerals information.



Infrastructure Resources Project

Decision Support System

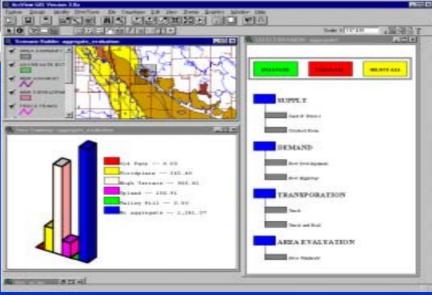


- **■Visualization**
- Education
- Calculate demand / reserves / transportation

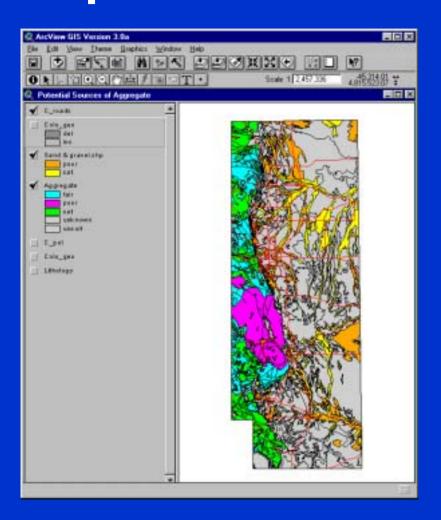
Objective decision-making support

Software development





Digital Aggregate Resource Maps



- Aggregate Resources of FRIRP
- ■Colorado Geological Survey "Atlas of sand, gravel and quarry aggregate resources"
- Objective decisionmaking support
- Collect, analyze, disseminate data



National Industrial Minerals Projects

Objectives:

- Develop new and emerging approaches, methods, and modeling applications in industrial minerals.
- Conduct research on a variety of science research topics.
- Provide a National perspective for scientific activities in industrial minerals.
- Utilize a readily available outlet for industrial minerals information.

