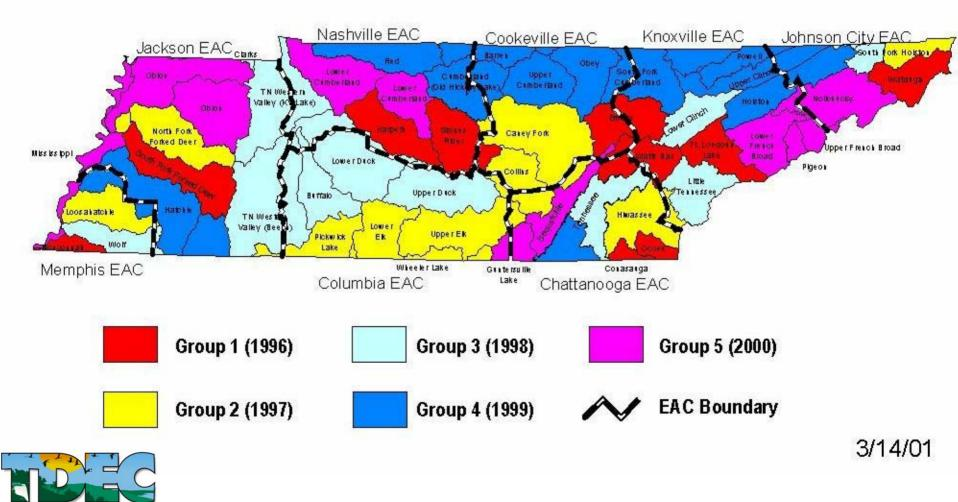
Clean Water-Dirty Water

Who knows the difference? Who makes a difference?

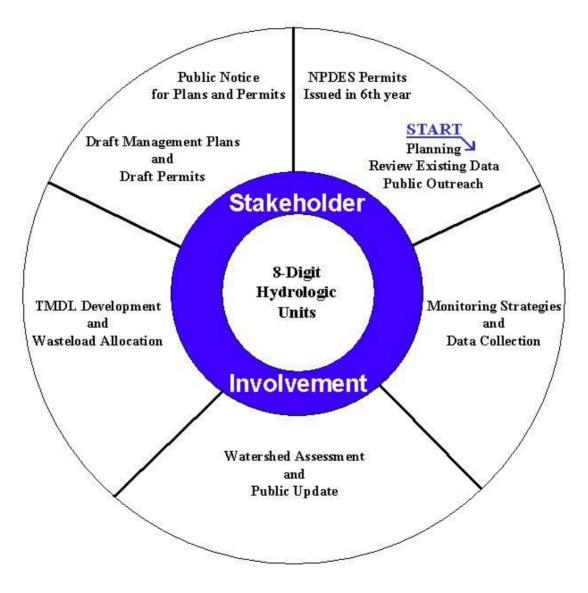


Tennessee Watershed Management Approach



TENNESSEE DEPARTMENT OF ENVIRONMENT AND CONSERVATION

Tennessee's Watershed Management Cycle





PROPOSED FINAL VERSION

YEAR 2002 303(d) LIST

September, 2002




TENNESSEE DEPARTMENT OF ENVIRONMENT AND CONSERVATION

Division of Water Pollution Control Planning and Standards Section 6th Floor, L & C Annex 401 Church Street Nashville, Tennessee 37243-1534



www.state.tn.us/environment/water.htm

2002 305(b) Report The Status of Water Quality in Tennessee



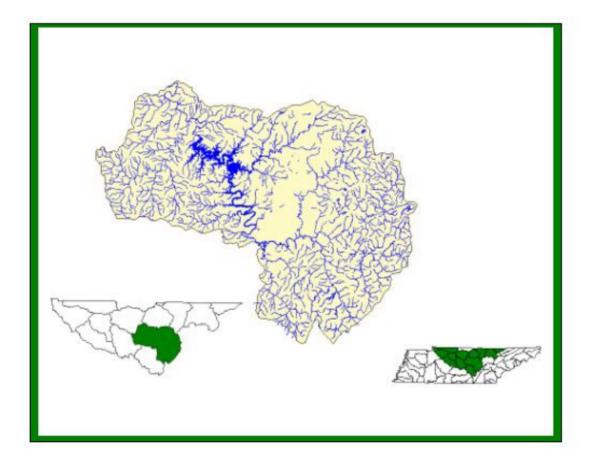
Division of Water Pollution Control Tennessee Department of Environment and Conservation



www.state.tn.us/environment/water.htm

CANEY FORK RIVER WATERSHED (05130108) OF THE CUMBERLAND RIVER BASIN

WATERSHED WATER QUALITY MANAGEMENT PLAN

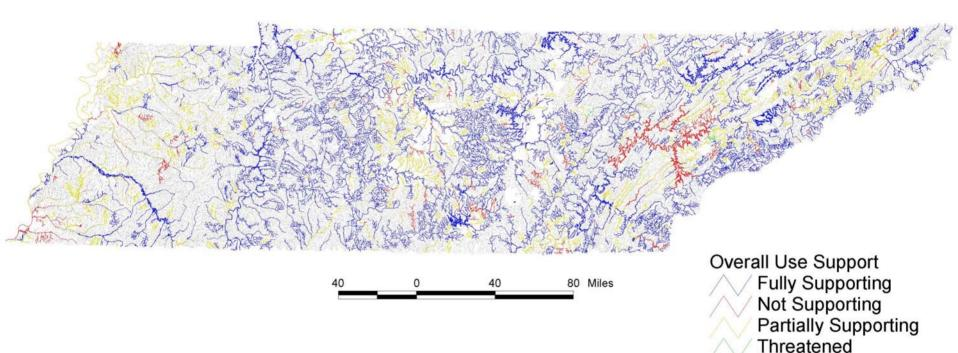




TENNESSEE DEPARTMENT OF ENVIRONMENT AND CONSERVATION DIVISION OF WATER POLLUTION CONTROL WATERSHED MANAGEMENT SECTION

www.state.tn.us/environment/wshed1.htm


Tennessee's 2002 Water Quality Assessment



Not Assessed



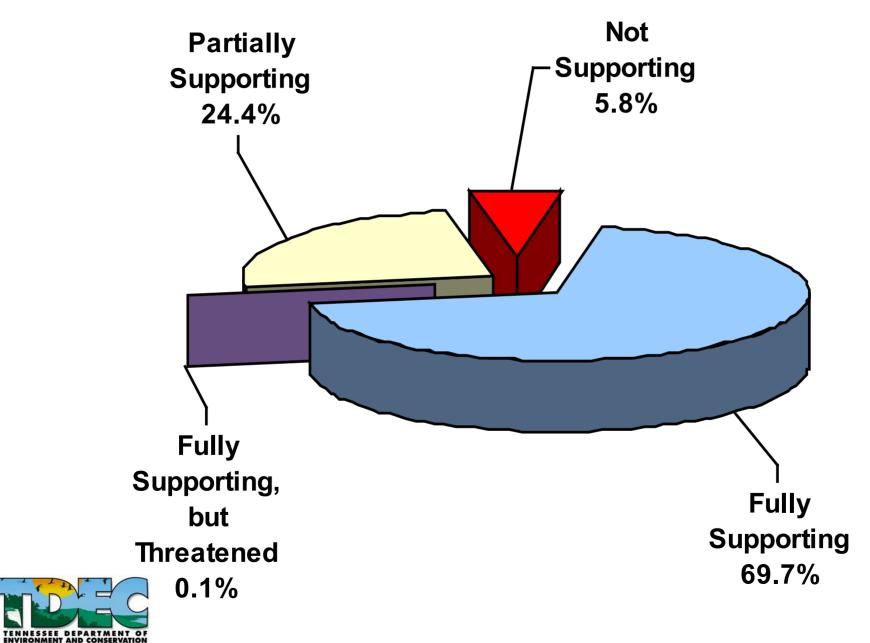
Tennessee's 2002 Water Quality Assessment



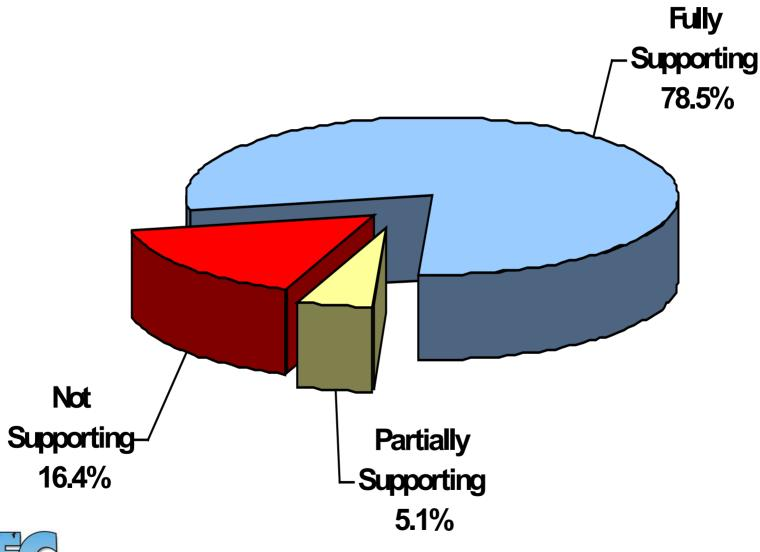
Not Assessed



Water Quality in Streams and Rivers

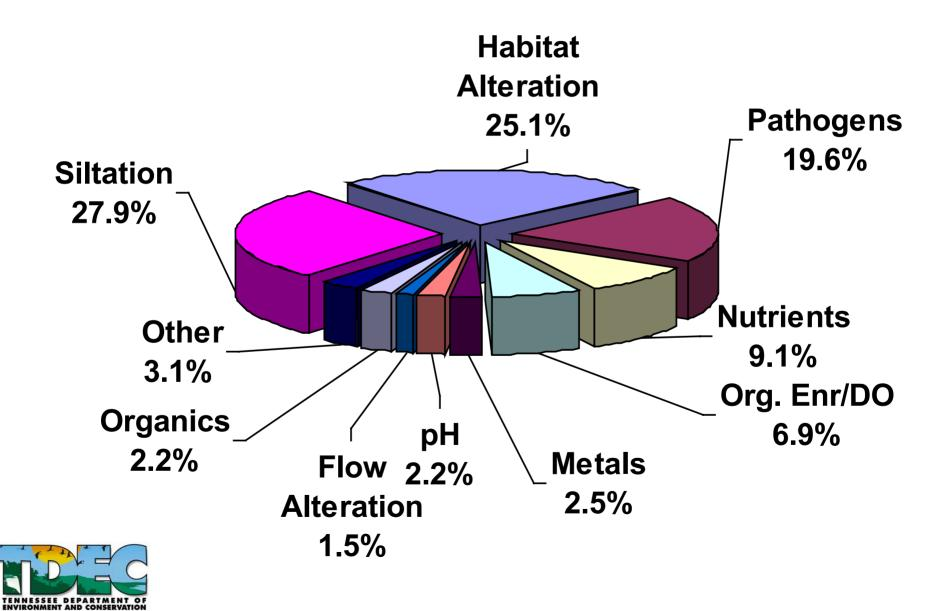


2002 Water Quality in Lakes and Reservoirs






2002 Relative Causes of Impacts in Rivers and Streams




Distribution of Streams Impaired by Siltation

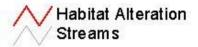







Distribution of Streams Impaired by Habitat Alterations







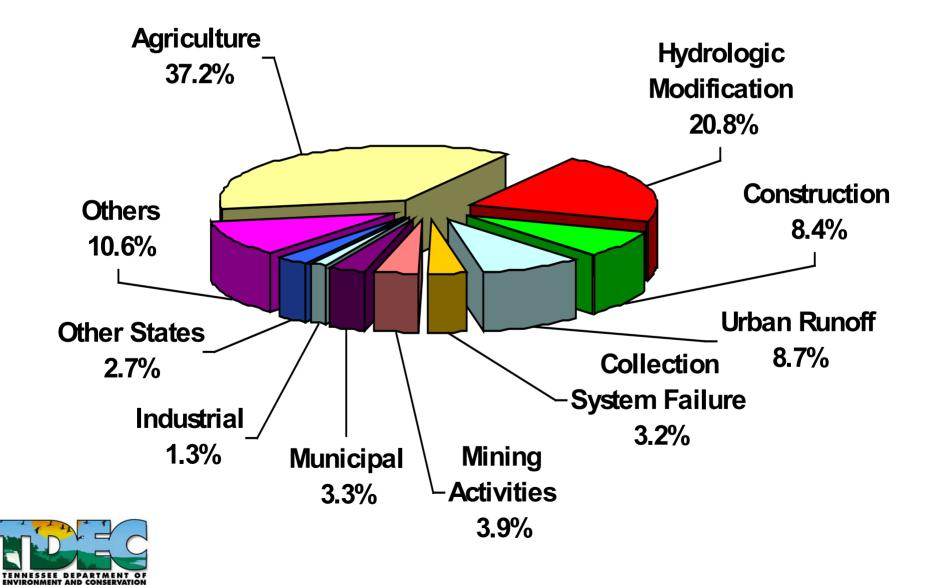
Distribution of Streams Impaired by Pathogens







2002 Relative Sources of Pollutants Causing Impacts in Rivers and Streams



Active Watershed Groups in Tennessee

 Friends of Drake Creek and Red River Friends of the Clinch and Powell Rivers •Friends of the Flk River •Friends of Harris Creek •Friends of the Nolichucky River •Friends of the Red River (\rightarrow RRWA) •Friends of Tellico Lake Green Gold Conservancy Harpeth River Watershed Association Little River Watershed Association Obed Watershed Association Sale Creek Action Team Swan Conservation Land Trust



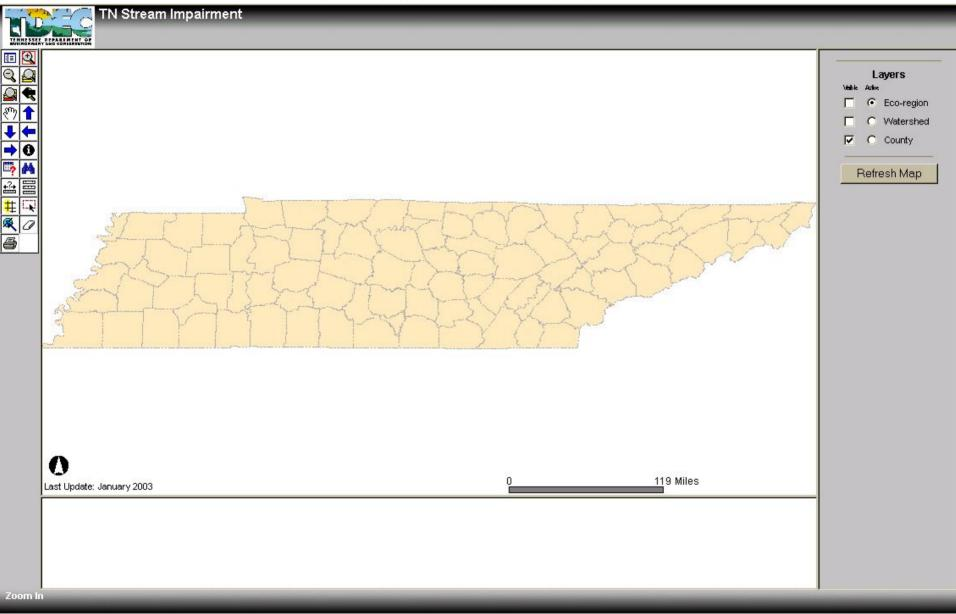
Active Watershed Groups in Tennessee

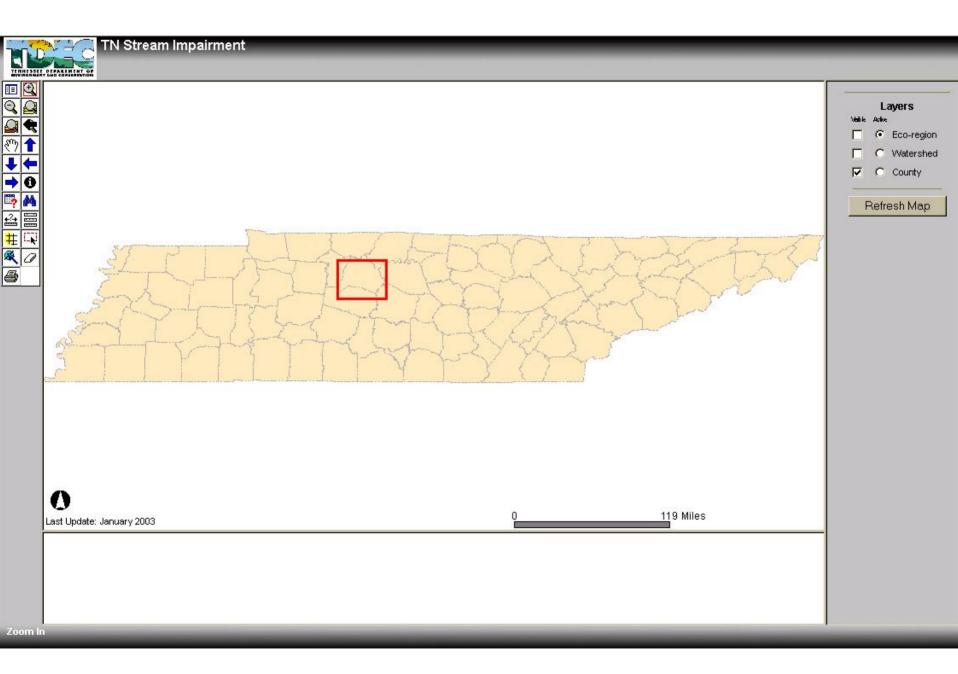
 Tennessee Citizens for Wilderness Planning Tennessee Clean Water Network Tennessee Conservation League Tennessee Scenic Rivers Association The Nature Conservancy **Clinch River Watershed Initiative Duck River Watershed Initiative** Hatchie River Watershed Initiative Wolf River Conservancy The Nature Conservancy Kingsport Tomorrow Cumberland River Compact

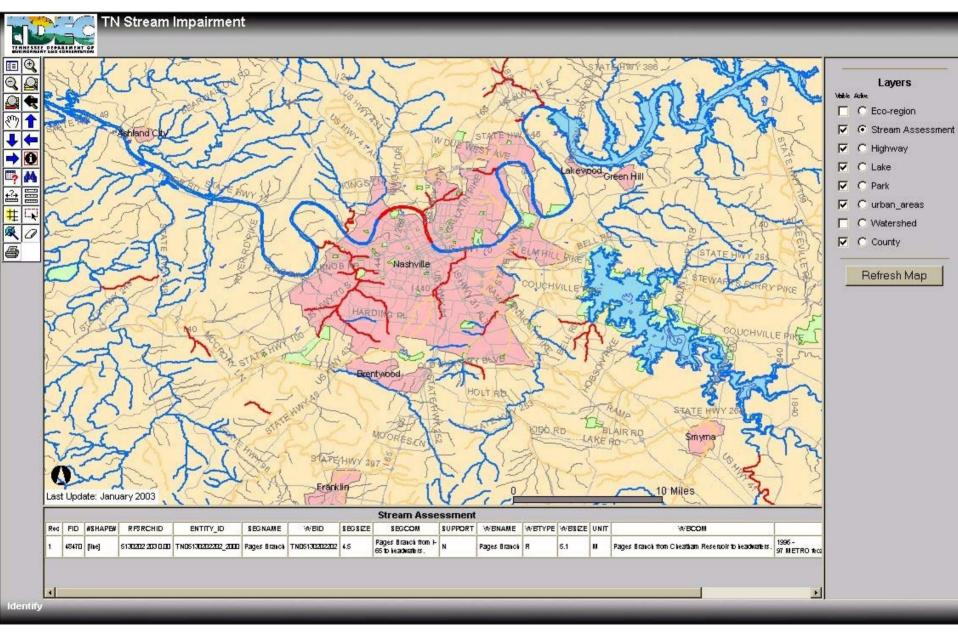


Tennessee's Online Assessment Website

www.state.tn.us/environment/water.htm





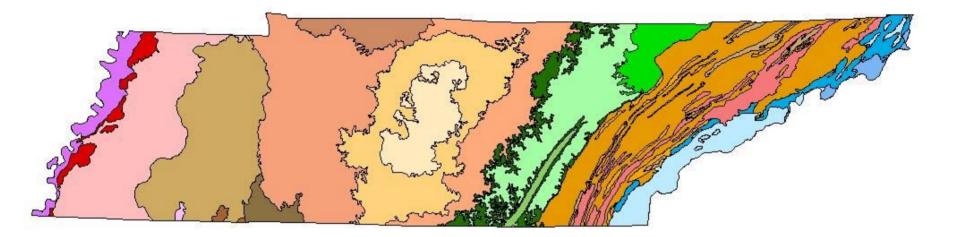


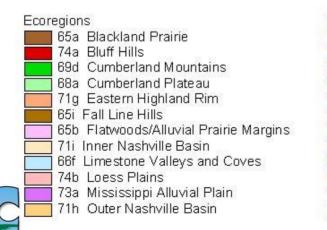
www.state.tn.us/environment/water.htm

Tennessee's Online Water Quality Assessment



Ecoregions of Tennessee





TENNESSEE DEPARTMENT OF ENVIRONMENT AND CONSERVATION

- 68c Plateau Escarpement
- 67i S. Dissected Ridges and Knobs
- 66d S. Igneous Ridges and Mountains
- 67h S. Sandstone Ridges
- 66e S. Sedimentary Ridges
- 67g S. Shale Valleys
- 67f S.Limestone/Dolomite Valleys and Low Rolling Hil
- 68b Sequatchie Valley
- 65e Southeastern Plains and Hills
- 66g Southern Metasedimentary Mountains
- 65j Transition Hills
- 71f Western Highland Rim
- 71e Western Pennyroyal Karst

www.state.tn.us/environment/water.htm

