

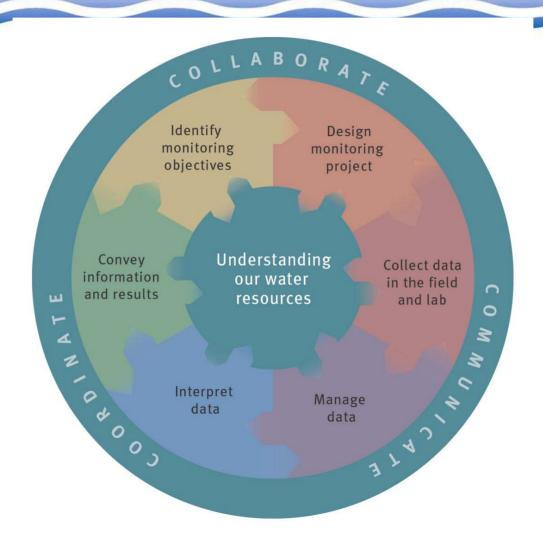
# NC Division of Water Quality Surface Water Monitoring





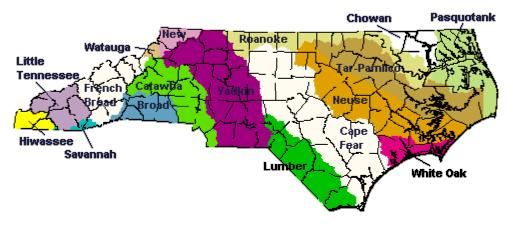
#### NATIONAL WATER QUALITY MONITORING COUNCIL

### Working Together for Clean Water



#### **NC Surface Waters**

- ~ 37,000 miles of streams
- ~ 300,000 acres of lakes
- ~2,000,000 acres of estuaries



# NC Ambient Water Quality Monitoring



- 370 Stations monthly by 7 regions
- >100K observations per year ( 58K lab results)
- Data at some stations since 1970s
- Currently over 5,000,000 NC records

#### Why Focus on Collaboration & Comparability?

Critical differences in project design, methods, data analysis, and data management make it difficult for monitoring information to be shared by more potential data users.





#### **NC DWQ Water Quality Tackle Box**



- Algae and aquatic plants
- Ambient chemistry
- Aquatic toxicity
- Benthic macroinvertebrates
- Fish community
- Fish contaminants
- Lakes
- NPDES Monitoring Coalitions
- University MODMON
- USGS flow and Continuous

# North Carolina – First State to Establish NPDES Monitoring Coalitions

The Strategy was first applied with Lower Neuse Basin Association

### **Discharger Monitoring Coalitions**

- NPDES Permittees enter into a contract with DWQ to perform ambient WQ mon.
- Relieved of permit required monitoring
- Collective funding of contractor
- Strategic site selection vs.ups/downs

### **Monitoring Coalitions**

- Hire a contractor to collect and analyze samples
- Exemption from their NPDES permit's upstream/downstream sampling requirements.
- Cost effective savings and improved data collection
- Committees Technical, Policy, Funding, Action

### **Discharger Monitoring Coalitions**

- Identify Monitoring Objectives
- Design Monitoring Program
- Collect Data in the Field and Lab
- Manage Data
- Interpret Data
- Convey Information and Results

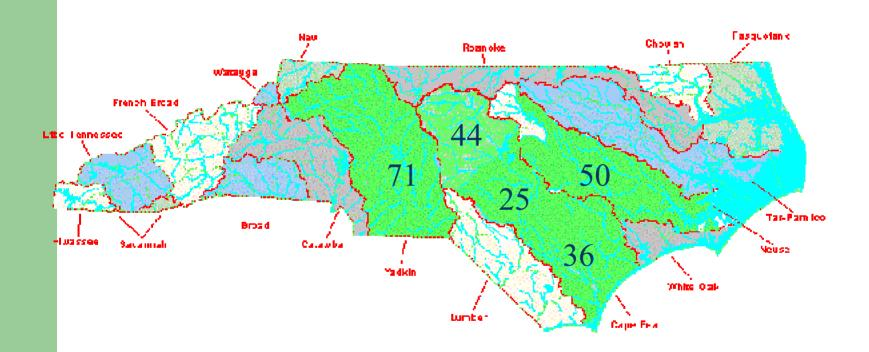
#### **Members of the Coalitions**



- Municipal WWTP's
- County WTP's
- Industrial Wastewater
- Military

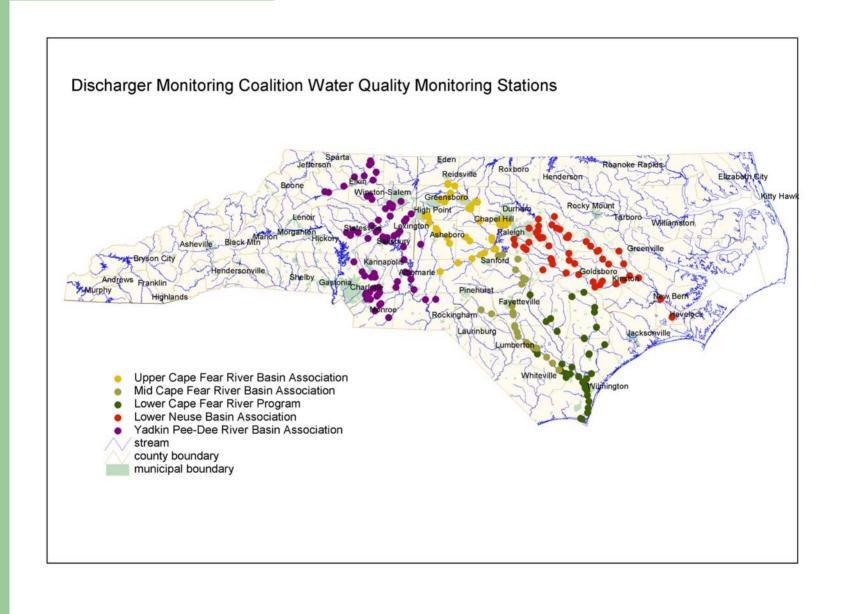
**University, COGs, Labs** 

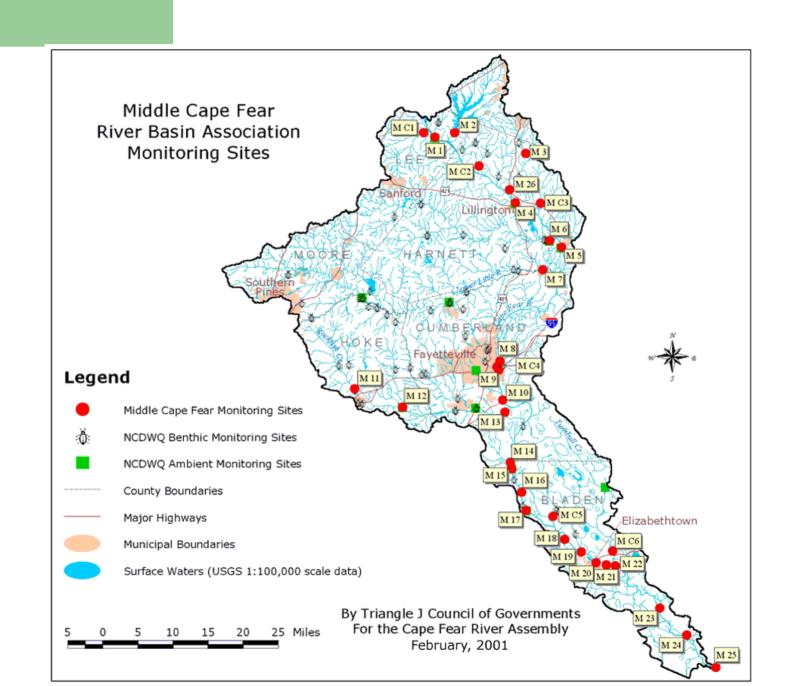
## **Areas Covered by Monitoring Coalitions**



#### **Status**

- 5 Coalitions in Three River Basins
- \* 125 Participating NPDES Permit Holders
  - Municipalities and Industry
- 233 Water Quality Monitoring Stations
  - Monthly Data & additional summer sampling field data
  - Additional funded projects
  - \* support for 2USGS Flow Stations





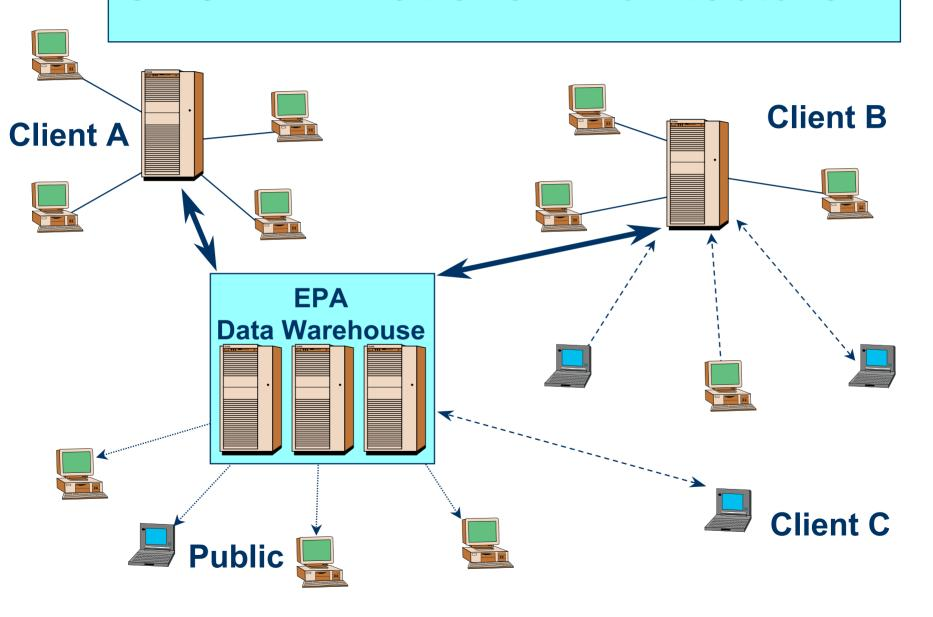
#### 2003 - Major Coalition Activities

- New Coalition in the Tar/Pamilco River Basin
  - Identify/Recruit Membership
  - Establish Locations and Parameters

# Design - EPA Wants it ALL But how do we pay for it?

- fixed station,
- intensive
- screening-level monitoring
- rotating basin
- judgmental
- probability design

### **STORET National Architecture**



### NC Discharger Monitoring Coalitions

### **QUESTIONS?**

www.esb.enr.state.nc.us/EU.html