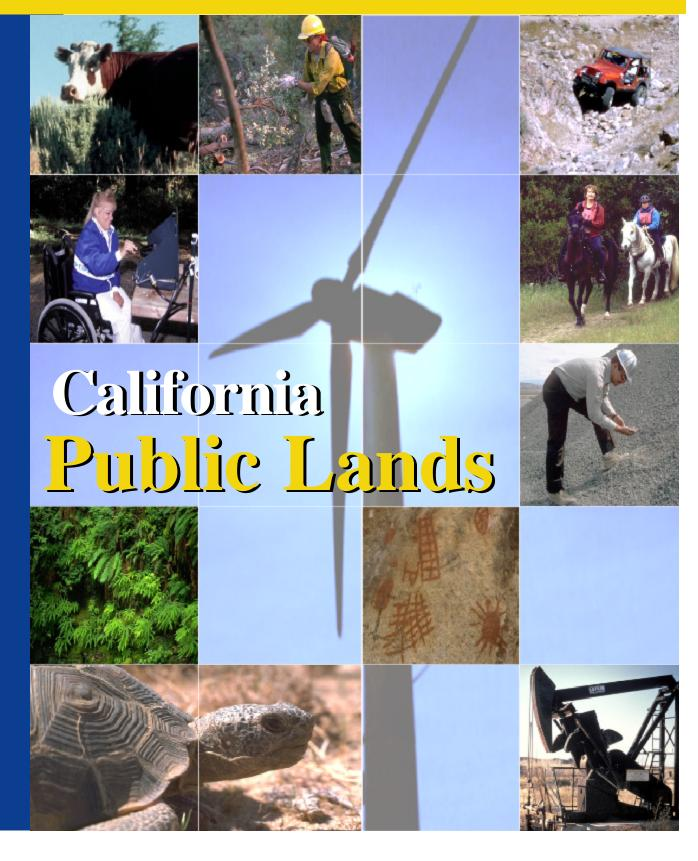


#### **U.S. Department of the Interior**

## **Bureau of Land Management**



## **Message from the State Director**

The Bureau of Land Management (BLM) is a conservation agency, responsible for the management of public lands and resources on behalf of the American people. Congress directed that public lands be managed under the "principles of multiple use and sustained yield."

Today, the BLM manages about 15 million acres of public lands in California, about 15% of the state's land area. However, 48% of the lands in the state exist in federal ownership, and another five million acres or 5% are in local and state government ownership. Private homeowners and businesses own about 47 million acres or 47% of the lands in California (see map and chart on page 4).

The Bureau also administers 44 million acres of subsurface mineral estate underlying federal surface land, 2.5 million acres underlying privately owned land, and 592,000 acres of Native American Tribal lands where BLM oversees mineral operations as part of its trust responsibility. The BLM in California also manages 1.6 million acres in northeastern Nevada for cattle grazing, wild horses, recreation, and wildlife habitat.

The lands managed by BLM are located within 50 miles of most major urban areas and encompass many ecosystems. Mountain ranges, chaparral lands, sand dunes, sagebrush plains of the high desert, rushing mountain rivers, statuesque redwood trees, riparian oak forest, wetlands, and the rugged Pacific coastline offer exceptional recreational endeavors, renewable energy sources, oil and natural gas, cattle grazing, and wildlife habitat for more than 800 species of plants and animals.

The Bureau actively involves local groups in onthe-ground operations through partnerships to create mutually beneficial projects and programs for the use, enhancement, and protection of natural resources. Partnerships greatly enhance these efforts and improve service for millions of public land users.

The Bureau seeks to fulfill energy, mineral, grazing, wildlife, recreation, and other needs of the nation and the people of California through cooperation, collaboration and consultation with advisory councils, elected officials, special interest, civic and industry groups, the public and many others.

We hope this brochure will assist you and we welcome your involvement in the management of your public lands in California.



## The Challenges of Conservation Management

To better understand the work and challenges facing the BLM in California, it is important to first understand the unique position of California in the West\*. The West gains more than one million people a year to its population base, and California alone contributes more than 500,000 people to that one million annual growth rate. The population of California expands annually at the rate equal to the other 11 western states with BLM lands combined (Graph 1).

California's population is almost 35 million. For comparison, the next western BLM state with significant public lands has a population of 6 million, a ratio of 6 to 1 (see Graph 2). California's population is projected to double in several decades, and public land use will dramatically rise with these new residents.

Another big impact on public land management is the extraordinary number of listings of threatened and endangered species for California. The endangered species list increased from 95 in 1990 to 294 by the year 2002 (Graph 3). California is richly endowed with many ecosystems that support hundreds of species, and approximately half of the federally listed species' habitat can be found on public lands.

The listings identify Bureau opportunities to restore important plant and wildlife habitat as well as protect vital natural resources. However, the listings are also perceived as impediments to responsible development of energy sources, extraction of minerals, and other uses of natural resources to support families and communities. It is the Bureau's responsibility to work with the public within our nation's laws to bring about a balanced use and protection of the land and resources.

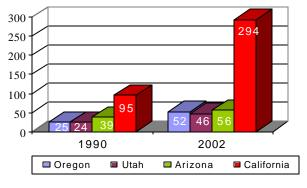
Graph 1: Population Increase 2000 to 2001

California	501,000
11 other Western BLM States (combined)	514,000
Total	1,015,000

Graph 2: Population Growth

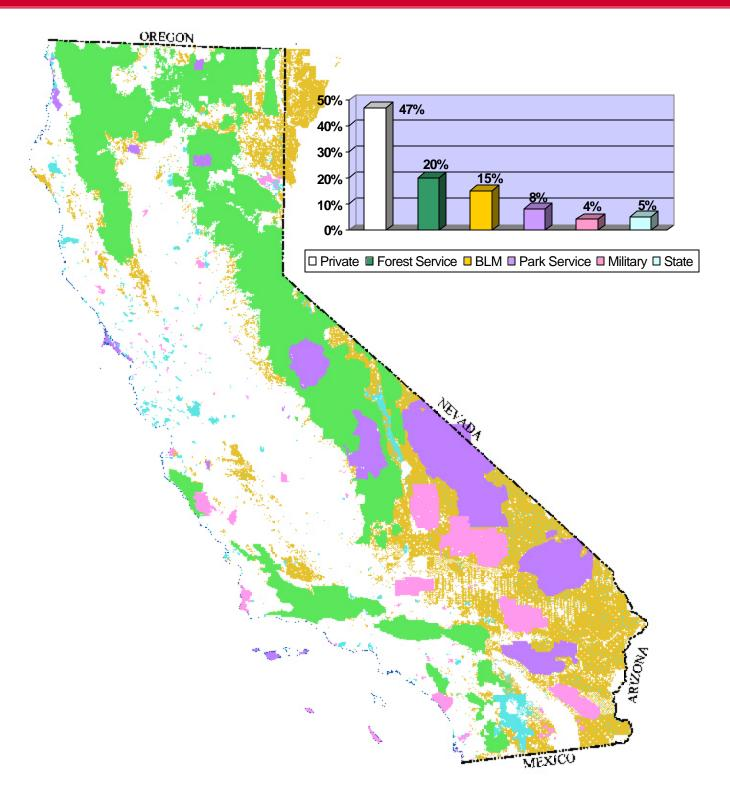
	2001 Population	Increase
STATE	(in millions)	from 2000
Alaska	0.6	7,300
Arizona	5.3	142,000
California	35.0	501,000
Colorado	4.4	64,000
Idaho	1.3	22,000
Montana	0.9	1,300
Nevada	2.1	87,000
New Mexico	1.8	7,900
Oregon	3.5	44,000
Utah	2.3	28,000
Washington	6.0	80,000

Graph 3: Increase in Threatened & Endangered Species

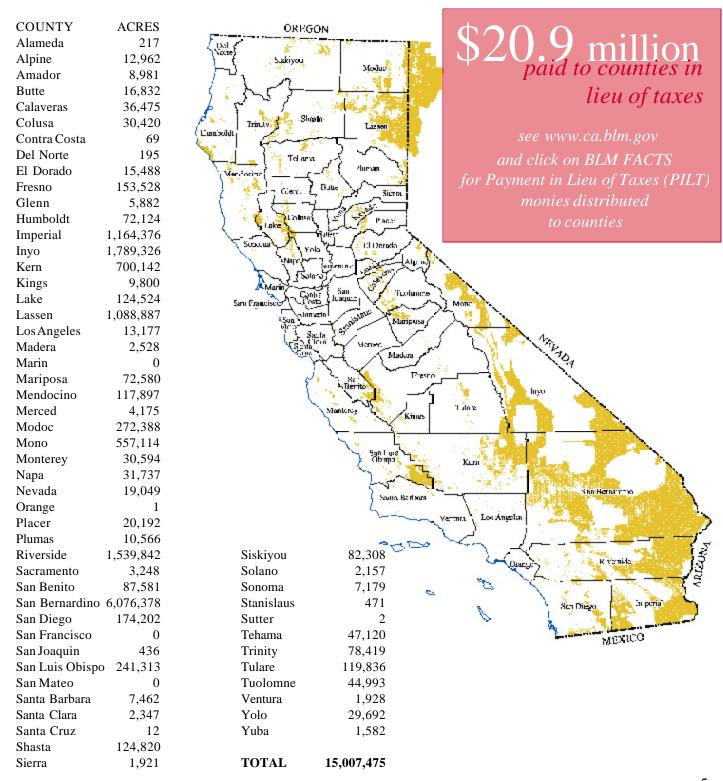


<sup>\* &</sup>quot;West" for this text consists of 12 BLM western states where most BLM lands reside. See names of specific states in Graph Two.

## California Land Ownership



## **BLM Public Lands by County**



### **Programs**

**Wild Horse and Burro Adoptions:** California is the #1 leader among 12 western states - over 1,100 adoptions annually.

**Fire/Fuels Reduction:** 150 local communities given \$3 million to reduce fuels. National Fire plan implementation to address wildland/urban interface issues.

Land Use Plans: 12 Management Framework
Plans - 4.5 million acres; 9 Resource Management
Plans - 12.5 million acres; 15 Land Use Plan
Updates 14.8 million acres; 13.3 million acres nonfederal lands under Habitat Conservation Plans; 7
National Monument/National Conservation Area
Plans - 700,000 acres; six time-sensitive BioRegion
Plan Amendments.

**Threatened and Endangered Species:** 294 federally listed in California, plus another 373 statelisted species

**Oil & Gas:** 3rd largest BLM on-shore producer; 4,400 producing wells on 292 leases; \$28 million in royalties.

**Geothermal:** California is the largest producer; 6 fields supply steam to 27 power plants; \$12 million in royalties. Energy for a million people.

**Wind Energy:** 3,000 wind turbines on public lands; \$500,000 in royalties; 22 right-of-ways on 2,800 acres.

**Biomass Program:** Juniper initiative underway in Alturas and Surprise Field offices; 1.5 megawatts from BLM fuels.

**Minerals Materials:** 1st in contract value (\$40 million); 200 active mineral sale contracts; \$1 million in royalties annually.

**Solid Leaseables:** 51 leases; 2.5 million tons of products; \$5 million annual royalties; significant royalties for local school districts.

**Mining Law:** 2nd largest producer of gold in U.S.; five active mines; 2nd largest number of mining claims; largest number of individual claimants.

**Abandoned Mines:** 13,000 on BLM lands; 100 evaluated for remediation.

**Law Enforcement:** At least 96,000 marijuana plants eradicated annually valued at \$384 million.

**Recreation Partnerships:** 225 agreements in California - most in the BLM.

**Visitor Use Days:** More than 9 million visits and 16 million visitor days annually.

**Cadastral Survey:** Survey over 600 miles of boundary lines annually.

**Noxious Weeds:** Conduct weed inventory, treatments, and evaluations annually.

**Archaeology/Cultural:** Conduct studies and protect thousands of sites. Coordinate with 109 Tribes in California.



Subscribe to **News.bytes**, our free weekly e-newsletter by visiting our website at www.ca.blm.gov

## Did you Know?

- ◆ Two National Conservation Areas: the California Desert and the King Range
- ♦ Three National Monuments: the Santa Rosa/San Jacinto Mountains, Carrizo Plain, California Coastal
- One Forest Reserve: Headwaters
- ♦ 129 Areas of Critical Environmental Concern
- ♦ 77 miles of public land along six National wild and scenic rivers
- ♦ 78 wilderness areas on 3.7 million acres
- ♦ 16.8 million barrels of oil produced annually
- ♦ 6.3 billion cubic feet of natural gas produced annually
- ♦ \$57 million in receipts annually
- ♦ 473,000 ounces of gold produced annually
- ♦ 132,000 animal unit months of forage support 147,000 head of livestock
- 6,200 rights-of-way for roads and powerlines
- ♦ Volunteers contribute 400,000 hours annually
- Public lands host 3,700 wild horses and 1,400 burros
- ♦ 1.5 million board feet of timber harvested annually
- ♦ 800 wildlife species in California
- ♦ 23,000 mining claims
- Fiscal Year 2002 Budget:
  labor \$65.5 million
  operations \$83.2 million
  State OHV grant funds \$5 million





# For more information concerning BLM California public lands, contact the BLM Field Office nearest you:

U.S. Department of the Interior Bureau of Land Management Mike Pool, State Director 2800 Cottage Way Suite W1834 Sacramento, CA 95825 Tel: 916.978.4400

#### **Alturas Field Office**

Tim Burke, Manager 708 W. 12th Street Alturas, CA 96101 Tel: 530.233.4666

#### **Arcata Field Office**

Lynda Roush, Manager 1695 Heindon Road Arcata, CA 95521-4573 Tel: 707.825.2300

#### **Bakersfield Field Office**

Ron Fellows, Manager 3801 Pegasus Drive Bakersfield, CA 93308 Tel: 661.391.6000

#### **Barstow Field Office**

Tim Read, Manager 2601 Barstow Road Barstow, CA 92311 Tel: 760.252.6000

#### **Bishop Field Office**

Bill Dunkelberger, Manager 785 N. Main Street, Suite E Bishop, CA 93514-2471 Tel: 760.872.4881

#### California Desert District Office

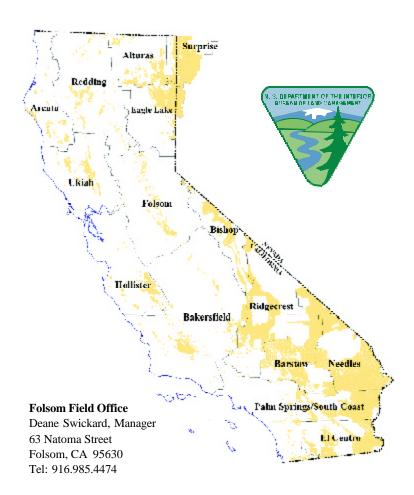
Linda Hansen, Manager 22835 Calle San Juan De Las Lagos Moreno Valley, CA 92553 Tel: 909.697.5200

#### Eagle Lake Field Office

Dayne Barron 2950 Riverside Drive Susanville, CA 96130 Tel: 530.257.0456

#### El Centro Field Office

Greg Thomsen, Manager 1661 S. 4th Street El Centro, CA 92243 Tel: 760.337.4400



#### **Hollister Field Office**

Bob Beehler, Manager 20 Hamilton Court Hollister, CA 95023 Tel: 831.630.5000

#### **Needles Field Office**

Molly Brady, Manager 101 W. Spikes Road Needles, CA 92363 Tel: 760.326.7000

#### Palm Springs/South Coast Field Office

Jim Kenna, Manager 690 W. Garnet Avenue N. Palm Springs, CA 92258 Tel: 760.251.4800

#### **Redding Field Office**

Chuck Schultz, Manager 355 Hemsted Drive Redding, CA 96002 Tel: 530.224.2100

#### **Ridgecrest Field Office**

Hector Villalobos, Manager 300 S. Richmond Road Ridgecrest, CA 93555 Tel: 760.384.5400

#### **Surprise Field Office**

Owen Billingsley, Manager 602 Cressler Street Cedarville, CA 96104 Tel: 530.279.6101

#### **Ukiah Field Office**

Rich Burns, Manager 2550 N. State Street Ukiah, CA 95482 Tel: 707.468.4000 vww.ca.blm.gov

BLM/CA/GI-2003/009+1120