U.S. Fish & Wildlife Service

Annual Report of Lands Under Control of the U.S. Fish and Wildlife Service

as of September 30, 2002

On the cover: Cahaba River National Wildlife Refuge

On October 19, 2000, H.R. 4286, the Cahaba River National Wildlife Refuge Establishment Act, was signed into Public Law 106-331. This law established the Cahaba River National Wildlife Refuge in Bibb County, Alabama, and directed the Secretary of the Interior to acquire up to 3,500 acres of lands and waters within the boundary of the refuge. In partnership with The Nature Conservancy, the Service began acquiring land for the refuge in September 2002 and currently has 1,120 acres.

The Cahaba River is Alabama's longest free-flowing stream and one of the longest in the nation. This river provides diverse habitat for fish and other aquatic life due to a wide variety of geological substrates including sandstone, limestone, shale, dolomite, and chalk. The newly established Cahaba River National Wildlife Refuge lies between the confluence of the Cahaba River and Little Cahaba River and the Piper Bridge. This section of the river is extremely rich in species biodiversity, contains an extensive series of shoals vegetated with the Cahaba lilly and waterwillow, and both sides of the river are forested with loblolly, longleaf pine, and upland hardwoods. The rolling uplands around the river are typically covered with pine or mixed pinehardwood forests.

The Cahaba River is recognized nationally for its unique biological diversity which includes rare and imperiled fish, mollusks, and plant species. Federally listed species within the new refuge include two fishes (the Cahaba shiner and the goldline darter) and five mollusks (the upland combshell, fine-lined pocketbook, triangular kidneyshell, round rocksnail, and cylindrical lioplax). This area is also historic and potential recovery habitat for five additional mollusk species, one candidate plant species (Aster *georgianus*), and one plant species of concern (Hymenocallis coronaria).

Although the freshwater fauna of the Cahaba River has experienced a dramatic decline in the past 50 years, the Cahaba River is still one of the nation's most biologically diverse rivers. It is also one of the most threatened. The river currently supports 64 rare and imperiled species; 15 fish, snail, and mussel species that are federally listed; 131 species of fish, more than any other river its size in North America; and 13 species (11 aquatic snails and 2 fish) found nowhere else in the world but the Cahaba River.

Degradation of water quality in the Cahaba River has and continues to be the greatest threat to aquatic species in the river. Urbanization, sewage pollution, siltation, and strip-mining activities in the upper Cahaba River Basin are the principle causes for the decrease in water quality. Inadequately treated effluent have caused problems such as euthrophication, increased acidity and conductivity, and other changes in water chemistry. Other threats include nonpoint source pollution which originates from land surface activities and stormwater runoff.

The Cahaba River National Wildlife Refuge offers protection to a unique section of the river and, through proper management, will contribute to the recovery plan goals for several federally listed species. The primary refuge objectives are to (1) preserve and manage a unique section of the biologically significant Cahaba River, (2) protect the habitat integrity and water quality of the Cahaba River, and (3) develop and implement environmental education and interpretation programs focusing on ecosystem management and stewardship responsibilities. For several years, The Nature Conservancy has been developing partnerships with corporations, local communities, and other conservation groups to protect the Cahaba River and its unique natural resources. The Service is working with these partnerships to encourage a stream management strategy that places a high priority on conservation and restoration.

The Cahaba River NWR is located approximately 25 miles southwest of Birmingham, 25 miles southeast of Tuscaloosa, and 70 miles northwest of Montgomery. This area has outstanding potential for fish and wildlife oriented public uses such as fishing, bird watching, and environmental education. Because of its proximity to Birmingham and Tuscaloosa, school groups and visitors will have access to the refuge.

Cover Photo Courtesy of Edward Orth, Birmingham, Alabama

Annual Report of Lands Under Control of the U.S. Fish and Wildlife Service as of September 30, 2002

Ме	ssage from the Director
Loc	ation Maps
Key	y to Real Property Numbers2
Ma	p of National Fish and Wildlife Management Areas4
Ma	p of Waterfowl Production Areas6
Sig	nificant Land Acquisition Accomplishments in Fiscal Year 20027
Tab	les
1	Summary by Categories
2	Summary by States, Associated Governments and Possessions
2A	FY 2002 Summary by States, Associated Governments and Possessions13
3	National Wildlife Refuges
4	Waterfowl ProductionAreas
5	Coordination Areas
6	Administrative Sites
7	National Fish Hatcheries
8	Wilderness Areas in National Wildlife Refuges and National Fish Hatcheries $\dots 45$
9	Migratory Waterfowl Refuges on Federal Water Resource Projects
Not	t es

Compiled By: Division of Realty

Message from the Director

On March 14, 2003, the National Wildlife Refuge System will celebrate 100 years of extraordinary growth and achievement. A century has passed since President Theodore Roosevelt established the first national wildlife refuge at Pelican Island, Florida, sparking the American wildlife conservation movement. For those of us who work for the U.S. Fish and Wildlife Service, there could hardly be a more significant, exciting or gratifying anniversary.

The National Wildlife Refuge System has been called America's best-kept secret. During this Centennial year, we will spread the word for the System to become recognized for what it truly is, one of America's greatest national treasures, and a resounding success story for wildlife conservation.

On March 14, 1903, without fanfare, President Roosevelt signed an executive order establishing Pelican Island as a federal bird reservation, the precursor to the National Wildlife Refuge System. Subsequently, Paul Kroegel was hired to become the first national wildlife refuge manager. He was paid \$1 a month. With a badge, a gun and a boat, Kroegel stood watch over Pelican Island until the 1920s. President Roosevelt would go on to establish an additional 54 national wildlife refuges during his two terms as President.

Tiny, mangrove-covered Pelican Island was the birthplace of an idea unique in the world—that wildlife and wild places should be protected. It was a proclamation on behalf of a nation with an emerging consciousness about the value of things wild and free. And it was a promise—radical for its time—to preserve wildlife and habitat for its own sake and the benefit of the American people. From this humble start at Pelican Island, the National Wildlife Refuge System has emerged. Today, the system has grown to nearly 95 million acres. It now includes 540 refuges and more than 3,000 waterfowl production areas spread across the 50 states and several U.S. territories.

Nearly 40 million people visit our national wildlife refuges every year. These include hunters, anglers, nature lovers, birders, hikers, and photographers—they all come for many reasons and often become vocal advocates, first in line to defend and protect our refuges and the goal of wildlife conservation.

The Refuge System story is as simple and compelling as one man and one boat protecting birds on Pelican Island. One President creating one system of refuges. But the Refuge System story is also as complex and challenging as seeking to understand the intricacies of ecosystems on millions of acres of land that include tundras, deserts, forests, great rivers, marshes, mountains, prairies, estuaries and coral reefs.

During this Centennial Celebration, I'd like to encourage all Americans to get out and experience nature. There is a national wildlife refuge located within an hours drive of every major U.S. city and I'd like to see more Americans take that drive and re-connect with nature.

Refuges are living, breathing places where the ancient rhythms of life can still be heard, where nature's colors are most vibrant, and where time is measured in seasons. They are gifts to ourselves and to generations unborn—simple gifts unwrapped each time a hunter sets a decoy, an angler casts the waters, a birder lifts binoculars, or a child overturns a rock. As we celebrate the remarkable success of the National Wildlife Refuge System during 2003, we should also heed Theodore Roosevelt's vision and warning: "Wild beasts and birds are by right not the property merely of the people who are alive today," he said, "but the property of the unknown generations, whose belongings we have no right to squander." For all of us who care about the future of wildlife in America, those words remain as much a call to action today as they were 100 years ago.

Here's to a second century of conservation on our National Wildlife Refuges.

Star Williams

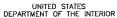
KEY TO REAL PROPERTY NUMBERS

2

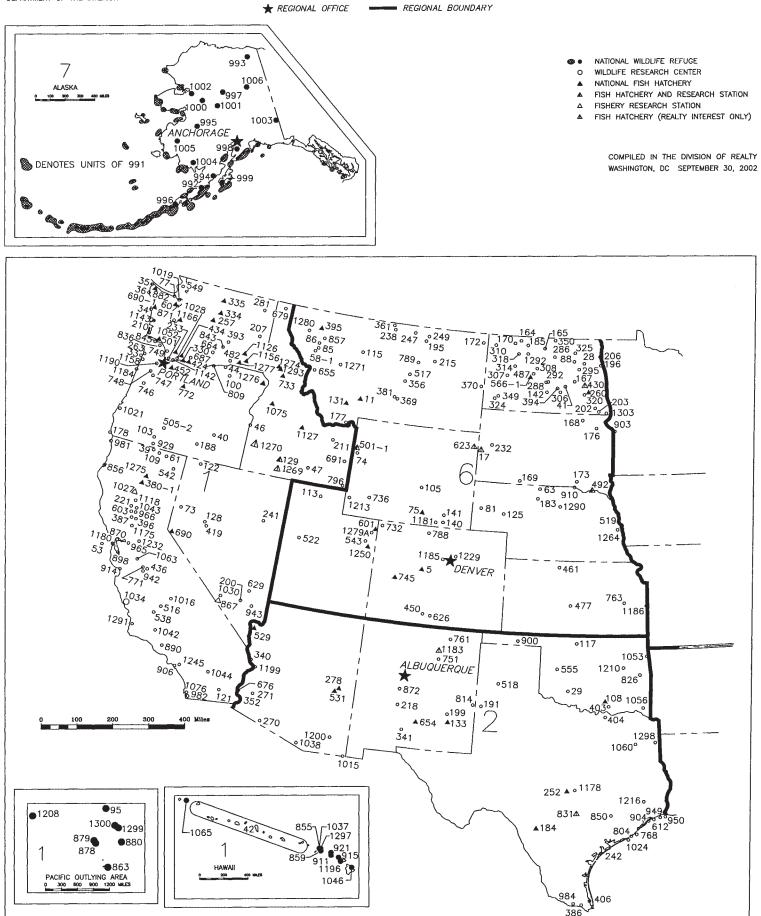
SEPTEMBER 30, 2002

National Fish Hatchery R National Wildlife Refuge Wildlife Management Area	Delevan NWR, CA Cross Creeks NWR, TN Eastern Neck NWR, MD Dale Hollow NFH, TN Anchuac NWR, TX John Heinz NWR at Tinicum, PA Greers Ferry NFH, AR Beuld Fish Technology Center, WY Alarmosa NWR, CO Pahranagat NWR, NV	Prime Hook NWR, DE Merrit Island NWR, FL Lake Woodruff NWR, FL Chootaw NWR, AL Messeiter NFH, NM Lee Metcoff NWR, MT Topperish NWR, WA Topperish NWR, WA Clarence Cannon NWR, MO Cedar Island NWR, NC	Cibola NWR, AZ & CA Kotenan NWR, ID Euroula NWR, AL & GA Harchile NWR, TN Cedar Point NWR, OH Conboy Lake NWR, OH Conboy Lake NWR, WA Lahontan NFH, NV Groys Lake NWR, ID Browns Park NWR, CO	Kooskia NFH, ID Sherburne NWR, MN Seerburne NWR, MN Fotchiskadden NWR, WY Hotchiska NFH, CO Williom L. Finley NWR, OR Ankeny NWR, OR Baskett Slough NWR, MA Las Vegas NWR, MA Las Vegas NWR, MA Pine Island NWR, FI		UL Bend NWR, MT Target Rock NWR, NY Wolf Creek NFH, KY St. Vincent NWR, FL Green Lcke NFH, ME Bear Lcke NWR, ID Buck Island NWR, VI Fishermon Island NWR, VA Mason Neck NWR, VA	San Bernard NWR, TX Amagansett NWR, NY Oyster Boy NWR, NY Hobe Sound NWR, FL Umatilla NWR, OR & WA Sectuok NWR, NY Wassaw NWR, GK Grulla NWR, NM & TX Sectuoyoh NWR, OK Ninigret NWR, RI
NFH NWR WMA	605 606 606 606 615 615 615 615 625 625 625 625 625	675 673 673 675 675 675 675 675 675 675 675 675 675	ر 679 680 683 684 684 682 691 691 732	733 734 734 745 745 747 747 743 743 753	754 761 763 763 763 766 770 771 771 771	791 791 792 795 795 800 801 803	805 805 805 805 807 807 807 807 807 807 807 807 807 807
	Mingo NWR, MO Columbia NWR, WA Slade NWR, ND Slade NWR, ND Sutter NWR, CA J.N. "Ding" Darling NWR, FL Tishorningo NWR, OK Hagerman NWR, TX Laguna Atascosa NWR, TX	Michigan Islands NWR, MI Wertheim NWR, NY Mark Twain NWR, IL, IA & MO Crab Orchard NWR, IL Stillwater NWR, NV North Attleboro NFH, MA Spring Creek NFH, MA Bo Ginn NFH, GA Bio Ginn NFH, GA Bio Ginn NFH, MI Pendills Creek NFH, MI	Boldhill Dam NFH, ND Pinelios NWR, FL Willard NFH, WA Arthur Marsholl Loxahatchee NWR, FL Merced NWR, CA Monte Visto NWR, CO Presquile NWR, VA Erogle Creek NFH, OR Shiowassee NWR, M Shiowassee NWR, W	Kirwin NWR, KS Martin NWR, MD & VA Eizobeth A. Morcon NWR, NY Divira NWR, KS McNary NWR, WA Norfolk NFH, AR Audubon NWR, ND Gavins Point NFH, AS Gavins Point NFH, AR Abernathy Fish Technology Cen., WA	1. Jackson NFH, WY Iroquois NWR, WY 2. Rumath Forest NWR, OR Boint Bank NFH, WA Bowden NFH, WA Catahoula NWR, LA Pixley NWR, CA War Horse NWR, M Buffalo Lake NWR, M Buffalo Lake NWR, M DeSoto NWR, IA & NE	Fish Springs NWR, UT Erie NWR, PA Fish Ferming Exp Station, AR Willow Beach NFH, AZ Alchesoy NFH, AZ Kern NWR, CA Great Swarrp NWR, NJ Modoc NWR, UT Jordan River NFH, MI	San Juan Islands NWR, WA Mackoy Islands NWR, NC & VA Washita NWR, OK & KA Washita NWR, OH Ottawa NWR, OH Detroit River UWR, M Wythevile NFH, VA Harris Neck NWR, GA Jones Hole NFH, UT
	392 395 400 400 400 404 404 404 404 404	4114 4115 4115 4115 4115 4115 4115 4115	430 435 455 455 455 455 455 455 455 455	461 467 467 483 487 483 483 487 487 487 487 487 492 498 498 498 501	503 - 1 505 - 1 505 - 2 513 513 513 513 513 513 513 513	5223 5255 5255 5255 5255 5255 5555 5555	555 551 555 555 559 581 583 583 583 583 583 583 583 583 583 583
REAL PROPERTY NUMBERS SEPTEMBER 30, 2002	Ruby Lake NWR, NV Aransas NWR, TX Sobine NWR, LA In McKinney Lake NFH, NC Black Coulee NWR, MT Back Bay NWR, VA Back Bay NWR, VA Henti Lake NWR, MT Henti Lake NWR, MT Henti Lake NWR, MT Henti Lake NWR, MT Henti Lake NWR, VA Chattahoochee Forest NFH, GA Corning NFH, AR	Tybee NWR, SC Leoremorth NFH, Wa Wheeler NWR, AL Valley City NFH, ND West Sister Island NWR, OH Great White Heron NWR, FL Weldka NFH, FL Weldka NFH, FL Piedmont NWR, GA	Kofa NWR, AZ Meridian NFH, MS Necedah NWR, Wi Carolina Sandhills NWR, SC New Landon NFH, MN Williams Creek NFH, AZ Little Pend Oreille NWR, WA Burffol Loke NWR, ND Florence Lake NWR, ND	Johnson Lake NWR, ND Lake George NWR, ND Lake la NWR, ND Lake NWR, ND Lake Zahi NWR, ND AcLean NWR, ND Shell Lake NWR, ND Shoet Lake NWR, ND Susquenana NWR, NJ Edwin B. Forsythe NWR, NJ	Stewart Loke NWR, ND Loke Alce NWR, ND Novubee NWR, MS Little White Salmon NFH, WA Erita NFH, WA Winthrop NFH, WA Havosu NWR, AZ San Andres NWR, NM Horicon NWR, WI White Lake NWR, ND	Willow Lake NWR, ND Imperial NWR, AZ & CA Lake Mason NWR, MT Reefroat NWR, KY & TN Creedman Coulee NWR, MT Chassahowitzka NWR, FL Parker River NWR, MA Sontee NWR, SC Holtbread Lake NWR, MT Lamesteer NWR, MT	1 Coleman NFH, CA Missisquoi NWR, MT Missisquoi NWR, MT Chincotegue NWR, MD & VA Santa Ang NWR, TX Colusa NWR, CA Colusa NWR, CA Cherow NFH, SC Great Meddows NWR, MA Orangeburg County NFH, SC Monomoy NWR, MA
TO RE SE	2441 2442 2442 2548 2548 2552 2532 2532	255 255 256 2563 2563 2663 2663 2663 266	271 275 275 275 275 275 275 275 275 275 275	295 307 307 307 307 307 307 307 307 307 307	0420 422 422 422 422 422 422 422 422 422	355 355 355 355 355 355 355 355 355 355	380 388 388 388 388 388 388 388 390 390 390 390 390 390 390 390 390 390
KEY T	Salton Sea NWR, CA Sheldon NWR, NV & OR St. Marks NWR, FL Crescent Lake NWR, NE Genoa NFH, WI Natchitoches NFH, LA Fallon NWR, NV Hagerman NFH, ID Entis NFH, MM	Lamar NFH, PA Hutton Lake NWR, WY Bamforth NWR, WY Long Lake NWR, ND Swanguarter NWR, NC Blackwater NWR, NC Harrison Lake NFH, Va Harrison Lake NFH, Va Crempedleau NWR, WI Des Lacs NWR, ND	J. Clark Salyer NWR, ND Arrowood NWR, ND Sand Lake NWR, SD Locreek NWR, SD Lostwood NWR, ND Medicine Lake NWR, MT Lake Andes NWR, SD Squar Creak NWR, ND Chautaugua NWR, IL Wauboy NWR, SD	Red Rock Lakes NWR, MT Oregon Islands NWR, OR Late Isom NWR, TN Seney NWR, MI, TN Vatertine NWR, NE Uvolde NFH, TX Upper Souris NWR, ND White River NWR, AR Hart Mtn. Ndt. Antelope Refuge, OR Hart Mtn. Ndt. Antelope Refuge, OR Muleshoe NWR, TX	Rice Lake NWR, MN Delid NWR, LA Tamarac NWR, MN Bowdoin NWR, MT Reliys Stough NWR, ND Bitter Lake NWR, NN Desert NWR, NN Swan Lake NWR, ND Storm Lake NWR, ND Storm Lake NWR, ND	Turnbull NNR, ND Turnbull NNR, WA Willopa NNR, WA Carnas NNR, ID Okefencke NNR, FL & GA Tazoo NNR, MS Charles M, Russell NNR, MT Charles M, Russell NNR, MT Patusart Research Refuge, MD Bosque dei Apache NNR, NM Moosehorn NNR, ME	Sacramento NWR, CA Union Stough NWR, IA Bombay Hook NWR, IA Agassiz NWR, MN Pea Island NWR, NC Bear Butte NWR, NC Bear Butte NWR, SD Carson NFH, WA Montezuma NWR, MT Lake Thibadeau NWR, MT Lacassine NWR, LA
	121 125 125 125 127 128 128 133	135 1441 159 1642 1660 1662 1662 1662	165 167 168 170 172 172 173 175	177 178 179 180 183 185 187 188	192 194 195 196 196 200 200 202 202	206 211 213 213 213 213 213 213 2208	2222 2225 2331 2225 2322 2225 24 2225 2225 2225 2225 2
	 3 Neosho NFH, MO 5 Leadville NFH, CO 6 Craig Brock NFH, ME 11 Bozernan Fish Technology Cen., MT 14 Ewin NFH, TN 15 Nashua NFH, NH 15 D. C. Boothy NFH, SD 18 Warm Springs NFH, GA 19 Edenton NFH, NC 22 White Sulphur Springs NFH, WV 	 23 Private John Allen NFH, MS 25 Petican Island NWR, FL 26 Mammoth Spring NFH, AR 27 Ereton NWR, LA 28 Stump Loke NWR, ND 29 Wichrigh Mountains Wildlife Ref., OK 30 Huron NWR, MN, LA 31 Passage Key NWR, FL 32 Shell Keys NWR, LA 33 Three Arch Rocks NWR, OR 	 54 Copdiis NWR, WA 55 Flattery Rocks NWR, WA 56 Quillayte Needles NWR, WA 38 Key West NWR, FL 39 Lower Klamath NWR, CA & OR 40 Malheur NWR, OR 41 Chase Lake NWR, ND 41 Island Boy NWR, FL 42 Hawaiian Islands NWR, MI 44 Cold Spring NWR, OR 	46 Deer Flat NWR, ID & OR 52 Culebor NWR, IP 53 Forditon NWR, RA 53 Forditon NWR, CA 58 Farration NWR, CA 58-1 National Bison Range, MT 59-1 National Bison Range, MT 59-1 Outleane NFH, WA 61 Clear Lake NWR, CA 63 Fort Nichara NWR, NE	65 Green Bay NWR, WI 67 Orangeburg NFH, SC 69 Orangeburg NFH, SC 73 Anaho isiond NWR, W 74 National Elk Refuge, WY 75 Saratoga NFH, WY 77 Dungeness NWR, WA 77 Bungeness NWR, WA 78 Big Loke NWR, MR 79 Big Loke NWR, NF 81 North Platte NWR, NF	 Berkshire Trout Hatchery, MA Nine-Pipe NWR, MT Nine-Pipe NWR, MT Routhon NWR, MT Buckberd Bilond NWR, GA Upper Mississipi River Wildlife & Fish Refuge, IL, IA, MN, W Solohnston Fishch NWR, Chack of Inset) Solonnston NWR, OR & SC MCKAy Creek NWR, OR 	 Upper Klamath NWR, OR Pathfinder NWR, WY Pathfinder NWR, WY UB Tishomingo NFH, OK UI Lake NWR, CA Uie Lake NWR, CA Beart River Migratory Bird Ref., UT Bearton Ladke NWR, MT Satt Plains NWR, SC Cope Romain NWR, SC Wolf Island NWR, GA

	∧ × HN 'VH V					
National Fish Hatchery National Wildlife Refuge Wildlife Management Area	Rocky Mountain Arsenal NWR, CO Big Bronch Marsh NWR, LA Stone Lakes NWR, CA Big Muddy Nat, Fish & Wildlife Refuge, MO Big Muddy Nat, Fish & Wildlife Refuge, MO Mashpee NWR, A. NWR, VA Son Diego NWR, CA Roppdrannock R. NWR, VA Son Diego NWR, LA Andoloy NWR, LA Mandoloy NWR, LA Andoloy NWR, LA Ouroy NFH, UT Fen Thousond Islands NWR, FL Fue Thousond Islands NWR, FL Fue Thousond Islands NWR, LA Bioder Chute NWR, NE Bioder Chute NWR, NC Silivio 0. Comte NWR, LA Bioder Chute NWR, SC Magic Valley Hatchery, ID Biodicot Valley Mad, MT Clarks River NWR, KY	Livingson Stone NFH, CA Livingson Stone NFH, CA Lookingglass Fish Hatchery, Wa Aroostook NWR, ME Colorado River WMA, UT Lost Trail NWR, MT Lost Trail NWR, MT Navasa Island NWR, BN Showangunk Grasslands NWR, NY Whittlesey Creek. NWR, M	Great River NWR, IL & MO Two Rivers NWR, IL & MO Middle Mississippi River NWR, IL & MO Big Ook NWR, IL & LA Cat Island NWR, LA John W. & Louise Seier NWR, NE Guddulpe-Niporno Dunes NWR, CA North Dakota WMA, ND Northern Taligrass Prairie NWR, MN	Coldwater River NWR, MS Oadur Forest NWR, HI Caddo Lake NWR, TX Patrryra Atali NWR (Pacific Area Inset) Kingman Ref NWR (Pacific Area Inset) Assobet NWR, MA Vieques NWR, PA Dakota Taligrass Praire, ND & SD Bayou Teche NWR, LA Red River NWR, LA	Cahaba River NWR, AL	
NFH NWR WMA	1259 1251 1255 1255 1244 1245 1245 1245 1245		1285 1286 1288 1289 1299 1299 1299 1293 1293	1296 1297 1298 1300 1301 1301 1303 1303 1303	1312	
REAL PROPERTY NUMBERS September 30, 2002	John Hay NWR, NH Little Sandy NWR, TX Pilot Knob NWR, MC San Joaquin River NWR, CA Midwoy Atoli NWR (Hawaii Inset) Lake Optelia NWR, La McCali NHF, ID McCali NHF, ID McCali NHF, ID McCali NHF, ID McCali NHF, ID McCali NHF, ID Lagan Cave NWR, AK Cameron Pratie NWR, LA Lagun Cartagena NWR, R Laguna Cartagena NWR, R Bond Swarnp NWR, GA Bond Swarnp NWR, GA Bond Swarnp NWR, CA Bond Swarnp NWR, CA Bond Swarnb NWR, GA Bond Swarnb NWR, GA Bond Swarnb NWR, GA	Lyons Ferry NFH, WA Sawtooth NFH, ID Dirtitess Area NWR, IA Cypress Creek NWR, IA Grand Boy NWR, AL & MS Hamden Siough NWR, MN Roanoke River NWR, NC Ace Basin NWR, SC Franz Loke NWR, WA Grays Harbor NWR, WA	Ohio River Islands NWR, KY, PA & WV Jarres River NWR, VA Dahomey NWR, MS Tallahatchie NWR, MS Tucannon NFH, WA Nestucca Bay NWR, OR Neal Smith NWR, IA Archie Carr NWR, FL Nisqually NFH, WA Ozark Cavefish NWR, MO	Wallikill River NWR, NJ & NY Rydell NWR, MN J & NY Balcones Canyonlands NWR, TX Balcones Canyonlands NWR, TX Balcones Canyonlands NWR, LA Morion Islands NWR, CA Mortenson Lake NWR, WY Grand Cate NWR, LA Moro NFH, NM Siletz Bay NWR, OR	Two Ponds NWR, CO Great Boy NWR, NH Lake Umbagag NWR, ME & NH Lake Umbagag NWR, ME & NH Handy Broke NWR, LA Realio Pond NWR, LA Bill Willams NWR, AZ Leslie Caryon NWR, AZ Leslie Caryon NWR, AZ	Guam NWR (Pacific Area Inset) Bald Knob NWR, AR Deep Fork NWR, OK Emiquen NWR, IL Cokeville Meadows NWR, WY Trinity River NWR, W Loke Wales Ridge NWR, FL Canaon Valley NWR, WV Pond Creek NWR, IN
0PERT 3 30, 20	1057 1057 1060 1065 1065 1065 1078 1078 1078 1078 1078 1092 1093 1093 1093 1093 1093 1093 11118 11118 11124		1149 1155 1155 1155 1156 1159 1166 1161	1174 1175 1176 1176 1178 1180 1181 1182 1183	1185 1186 1187 1189 1190 1190 1199 1199 1199	1208 1209 1210 1215 1216 1216 1225 1225 1225
KEY TO REAL PROPERTY September 30, 2002	Fox River NWR, WI Crower Suwannee NWR, FL Crower Suwannee NWR, FL Moopa Valley NWR, NV Crocodile Lake NWR, FL McFaddin NWR, TX McFaddin NWR, TX McFaddin NWR, TX Antioch Dunes NWR, CA Butte Sink WMA, CA Lower Hatchie NWR, TN Kirtland Warbler WMA, MI Cross Island NWR, MS Banks Lake NWR, GA Overflow NWR, AR Overflow NWR, AR Coverflow NWR, CA Salarks Rick AWR, CA Tijuand Slough NWR, CA Lucker Rio Grande Vulley NWR, TX	Bogue Chitto NWR, LA& MS Bogue Chitto NWR, LA& MS Alaska Martitme NWR, AK Arestic NWR, AK Arestic NWR, AK Innoko NWR, AK Innoko NWR, AK Kenuti NWR, AK Kenuti NWR, AK Kenai NWR, AK	Koyukuk NWR, AK Nowithon NWR, AK Selawik, NWR, AK Tetlin NWR, AK Togich NWR, AK Vukon Delta NWR, AK Yukon Flats NWR, AK Berrs Bluff NFH, SC Berrs Carolin NFH, MA	San Bernadino NWR, AZ Blue Ridge NWR, CA Frass River UA Frass River NWR, UA Bandon Marsh NWR, OR Bandon Marsh NWR, OR Massosoli NWR, MA Crystol River NWR, FL Crystol River NWR, FL	Harbor Island NWR, MI Ash Meadows NWR, NV Ediquor River NWR, NC Edigator River NWR, NC San Simeon Field Station, CA Sandy Point NWR, MI Currituck NWR, MI Kiloue Point NWR, MI Buenos Aires NWR, AZ Stewart B. McKinney NWR, CT	Chickasaw NWR, TN Bitter Creek NWR, CA Miller Creek NWR, CA Coacchello Yalley NWR, CA Hakalau Forest NWR, HI Coache River NWR, MR Steigerwald Lake NWR, WA Ozark Plateau NWR, OK Atchorfaloya NWR, LA Little River NWR, OK
	00000000000000000000000000000000000000	0 0 0 0 0 0 0 0 0 0 0 0 0 0 0 0 0 0 0	1001 1001 1002 1003 1005 1005 1005 1005 1005	1015 1016 1016 1019 1021 1025 1025 1026 1028	1029 1031 1032 1034 1035 1035 1036 1038 1038	1040 1045 1045 1046 1051 1051 1055 1055
	 B31 San Marcos NFH, TX B32 Conscience Point NWR, FL B35 Unitig Builer Hansen NWR, RN B35 Julia Builer Hansen NWR, NY B33 Milegheny NFH, PA B33 Milegheny NFH, PA B33 Milegheny NFH, PA B34 Scadels Volution NWR, MN B42 Pium Tree Island NWR, VA B43 Eewis and Clark NWR, NH B44 Nomans Land Island NWR, MA B45 Lewis and Clark NWR, MA B47 Wopack NWR, NH B48 Scadi Island NWR, MA B47 Wopack NWR, NH B48 Scadi Island NWR, MA B47 Wopack NWR, NH B48 Scadi Island NWR, MA B48 Scadi Island NWR, Int B48 Scadi Island NWR, MA B48 Scadi Island NWR		 868 Nansemond NWR, VA 870 Son Polo Bdy NWR, CA 871 Nissueliy NWR, WA 872 Sevilleta NWR, NM 876 Oxbow NWR, MA 877 Cabo Rojo NWR, PR 878 Boker island NWR (Pacific Area Inset) 879 Jarvis Island NWR (Pacific Area Inset) 881 Petit Manan NWR, ME 	 B32 Mackah NFH, WA B33 Supawna Meaddows NWR, NJ B34 Egmont Key NWR, FL B39 Trustom Pond NWR, RI B30 Hopper Mountain NWR, CA B30 Hopper Mountain NWR, CA B30 Hopper NWR, CA B30 Hopper NWR, CA B31 Hillaida NWR, CA B32 Hillaida NWR, MN B42 NWR, MN B43 Hillaida NWR, MN B44 NWR, NN B44 NWR B44 NWR<!--</td--><td>906 Sedi Beach NWR, CA 907 Feisenthal NWR, AR 909 Mississippi Sandhill Crane NWR, MS 910 Mississippi Sandhill Crane NWR, MS 911 Facirl Harbor NWR, HI 912 Finckney Island NWR, SC 914 Ellicott Slough NWR, CA 915 Kakhniai NWR, HI 920 Desecheo NWR, PR</td><td>921 James Campbell NWR, HI 923 Iron River NKR, WI 925 Solinos River NWR, CA 925 Morgan Broke NWR, MS 926 Panther Swamp NWR, MS 928 Green Colley NWR, OR 930 Blowing Wind Cave NWR, JA 931 Upper Ouachita NWR, LA 937 Featherstone NWR, VA</td>	906 Sedi Beach NWR, CA 907 Feisenthal NWR, AR 909 Mississippi Sandhill Crane NWR, MS 910 Mississippi Sandhill Crane NWR, MS 911 Facirl Harbor NWR, HI 912 Finckney Island NWR, SC 914 Ellicott Slough NWR, CA 915 Kakhniai NWR, HI 920 Desecheo NWR, PR	921 James Campbell NWR, HI 923 Iron River NKR, WI 925 Solinos River NWR, CA 925 Morgan Broke NWR, MS 926 Panther Swamp NWR, MS 928 Green Colley NWR, OR 930 Blowing Wind Cave NWR, JA 931 Upper Ouachita NWR, LA 937 Featherstone NWR, VA
	ແມນເມັນເປັນເມັນເປັນ ເປັນເປັນເປັນເປັນເປັນເປັນເປັນເປັນເປັນເປັນ	ο αρασταρούσια αραστορούσιος Ο αρασταρούσιος αραστορούσιος αραστορούσιος αραστορούσιος αραστορούσιος αραστορούσιος αραστορούσιος αραστορούσι Ο αρασταροματικό αραστορούσιος αραστορούσιος αραστορούσιος αραστορούσιος αραστορούσιος αραστορούσιος αραστορούσ	000000000000000000000000	ຒຒຒຒຒຒຒຒຒ຺ຑ <u>຺</u>	თთთთთთიიითშ	တတစာတစာတစ်စ်စ်စ်စ်



NATIONAL FISH AND WILDLIFE MANAGEMENT AREAS



4

.

1113

PUERTO RICO & VIRGIN IDS.

920

52 800

302 ⁹²⁸

1035

NATIONAL FISH AND WILDLIFE MANAGEMENT AREAS

1

AMAICA

LHAITI

MLES

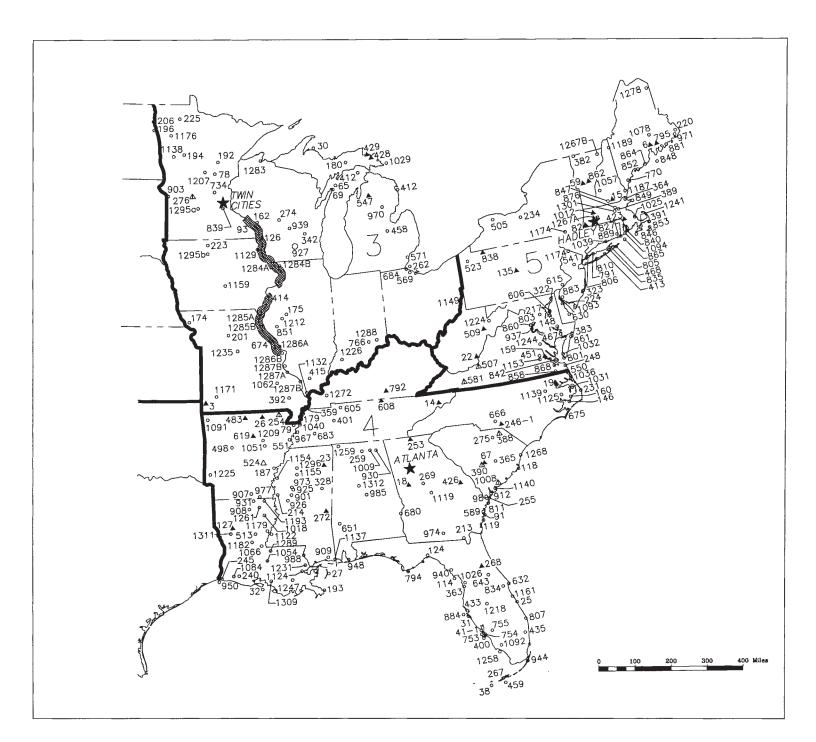
1281

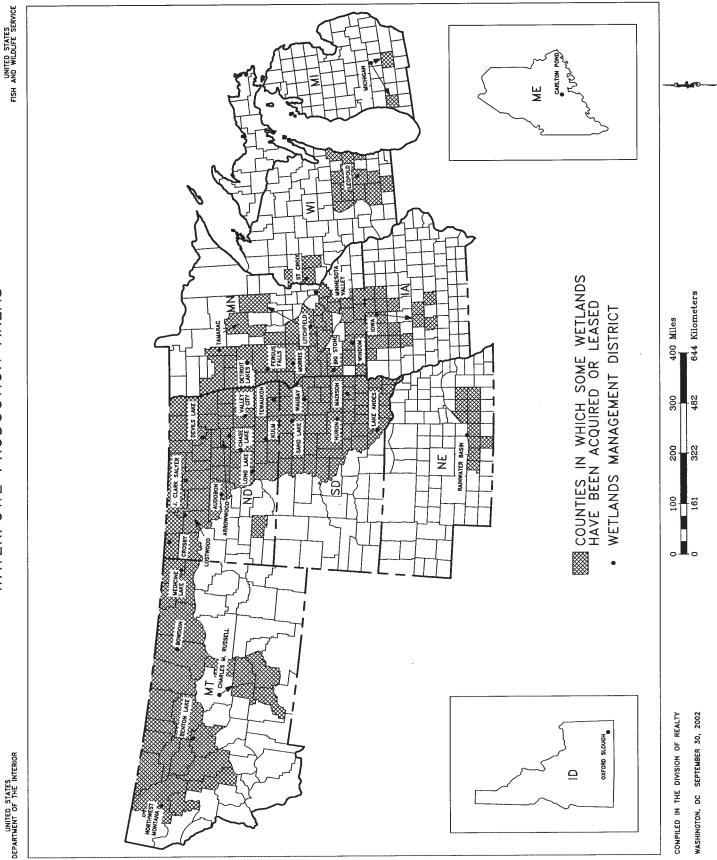
NAVASSA ISLAND

REGIONAL OFFICE ------ REGIONAL BOUNDARY

- NATIONAL WILDLIFE REFUGE .
- WILDLIFE RESEARCH CENTER 0
- . NATIONAL FISH HATCHERY
- FISH HATCHERY AND RESEARCH STATION ▲ FISHERY RESEARCH STATION Δ
- FISH HATCHERY (REALTY INTEREST ONLY) ▲

COMPILED IN THE DIVISION OF REALTY WASHINGTON, DC SEPTEMBER 30, 2002





Significant Land Acquisition Accomplishments in Fiscal Year 2002

The U.S. Fish and Wildlife Service acquired fee title or other interest in nearly 234,000 acres of land in Fiscal Year 2002, and the number of national wildlife refuges increased from 537 in FY 2001 to 540 during FY 2002. Although four new refuge units were established as part of the National Wildlife Refuge System (NWRS)—the Detroit River International Wildlife Refuge (IWR) in Michigan, Bayou Teche National Wildlife Refuge (NWR) in Louisiana, the Red River NWR in Louisiana, and the Cahaba River NWR in Alabama—the Wyandotte NWR was renamed and became a part of the Detroit River IWR. Therefore, there was a net increase of three refuges. It should also be noted that the acquisition boundary of the Northern Tallgrass Prairie NWR in Minnesota was extended into the State of Iowa, and Waseca County in Minnesota was added as the 203rd Waterfowl Production Area (WPA) County.

The remaining acreage at the New London National Fish Hatchery (NFH) was transferred to the State of Minnesota, and the lease on tribal lands for the Mescalero NFH was terminated (also see Notes section). These hatcheries no longer appear in this report (also see Notes section).

Detroit River IWR: Public Law 107-91. signed by the President on December 21, 2001, establishes the Detroit River International Wildlife Refuge. The new refuge is located in the area of the Lower Detroit River, downstream from the confluence of the Rouge River to the mouth of Lake Erie, in the State of Michigan. The Detroit River is an international waterway that flows through a metropolitan region of over five million people. Originally the river had extensive marshes along its banks and expansive upland habitat supporting abundant wildlife. It is estimated that 95 percent of the original wetlands were lost due to development. The Act authorizes the Fish and Wildlife Service to acquire lands and other interests within the new boundary that encompasses land around the Detroit River. The existing 327-acre

Wyandotte NWR is included in the boundary and is renamed the Detroit River International Wildlife Refuge. The Act encourages cooperative agreements for managing the lands that remain in state, local or private ownership, and provides for a study of the north reach of the Detroit River for potential future inclusion of fish and wildlife habitats and aquatic communities in the refuge.

Bayou Teche NWR: Established to protect, preserve and restore habitat for the Louisiana black bear population in St. Mary Parish, the Bayou Teche National Wildlife Refuge is the newest addition in the Louisiana Black Bear Project that also includes Bayou Cocodrie and Tensas River NWRs. The Louisiana black bear was federally listed as a threatened species in 1992. Both the Black Bear Conservation Committee, made up of representatives from over 50 agencies and organizations, and the Service prepared a restoration or recovery plan for the bear that includes the Bayou Teche habitat. This refuge represents the historic habitat of the only Louisiana black bear population that previously had no public land for a habitat base. These wooded areas that link the existing bear populations are important for ensuring the genetic variation necessary for the bears' long-term survival. The woodlands also offer a diverse habitat that is used by migratory waterfowl and other forms of terrestrial and aquatic life. The area is the first landfall for many neotropical birds after their flight across the Gulf of Mexico.

Red River NWR: Public Law 106-300 authorizes the establishment of the Red River National Wildlife Refuge in the area of Louisiana known as the Red River Valley, located along the Red River Waterway in Caddo, Bossier, Red River, Natchitoches, and De Soto Parishes. The refuge is established to protect and restore wetland habitats that will support migratory and non-migratory birds and other wildlife associated with the river basin ecosystems. The refuge will provide habitat and sanctuary for over 350 species of birds, including migratory and resident waterfowl, shore birds, and neotropical migratory birds. Reforestation and restoration of the native habitats will benefit a wide array of species. The refuge also offers recreational, research, and educational opportunities. The refuge lands, along with privately owned lands in the Red River Valley, will play an important role in the restoration of this ecosystem.

Cahaba River NWR (also see cover):

Public Law 106-331 authorizes the establishment of the Cahaba River National Wildlife Refuge in Bibb County, Alabama. The refuge is located about five miles west of the City of Blockton, just north of the confluence of the Little Cahaba and Cahaba Rivers. This section of the river is extremely rich in species biodiversity and contains an extensive series of shoals vegetated with the Cahaba lily and waterwillow. Both sides of the river are forested with loblolly, longleaf pine and upland hardwoods. The refuge was established in the Cahaba River watershed to protect species of rare and imperiled fish and mollusks, such as the Cahaba shiner, goldline darter, round rocksnail, and cylindrical liopax. It also protects one candidate plant species and one plant species of concern. In addition, the refuge supports populations of resident game such as white-tailed deer, wild turkey, gray squirrels, and wood ducks.

Waseca County WPA: Administered as part of the Minnesota Valley Wetland Management District in Minnesota, Waseca County became the 203rd Waterfowl Production Area county within which fee or less-than-fee interests in small wetlands can be acquired for waterfowl production.

Also, there were several major additions to our existing national wildlife refuges. A 21,378-acre tract on South Padre Island near Brownsville, Texas, was acquired from The Nature Conservancy and added to the Laguna Atascosa NWR. This is a staging area for peregrine falcons in the spring and fall, and it is an important wintering area for the endangered piping plovers. It also provides excellent habitat for snowy plovers and other shorebird species. The Peregrine Fund and others began releasing endangered aplomado falcons in the project area with the goal of reestablishing a self-sustaining population there. In the last few years the Atlantic ridley sea turtles began nesting in small numbers on the Gulf side of the Island.

A total of 33,805 acres on the Alaska **Peninsula NWR** were acquired through donation. This tract was acquired with funds from the Mellon Foundation with the assistance of The Conservation Fund (TCF). These lands are located on both sides of the mouth of Morzhovoi Bay. The nearest villages are Cold Bay, located about 15 miles northeast, and False Pass, about the same distance southwest. Morzhovoi Bay, at the southern end of the Alaska Peninsula provides habitat for important species of water birds and land mammals, and these wetlands are recognized as Wetlands of International *Importance*. The entire populations of Pacific flyway brant and emperor geese, as well as the threatened Steller's eider rely on the abundance of nutrient-rich foods found at the Izembek Refuge. Resident tundra swans, numerous species of ducks, and over 20 species of shorebirds forage on the Refuge. Caribou use the Morzhovoi Bay area as winter range and an important migration corridor. Predators, such as brown bears, wolves, and wolverines are attracted to the abundance of prey species in the area. As a result of this and a previous donation, Morzhovoi Bay is now protected in the National Wildlife Refuge System.

The Service also completed the acquisition of lands located on the extreme northern portion of the **Kenai NWR**. These 4,247 acres are within the Kenai Wilderness Area. The lands are referred to as Point Possession as this was the site where Captain James Cook came ashore and claimed the Alaskan Territory in the name of the King of England during his quest for the Northwest Passage. The lands lie directly across the Turnagain Arm of Cook Inlet and are visible from the City of Anchorage.

The Canaan Valley NWR was established in 1994 to preserve the unique plant and wildlife communities of the nationally significant Blackwater River wetlands and to perpetuate migratory birds, threatened, and endangered species. This year's 11,953-acre acquisition increased the refuge to 15,245 acres. The addition preserves 4,600 acres of the largest high elevation wetlands east of the Rocky Mountains. The valley has one of the largest shrub swamps and the fourth largest bog in the eastern United States. The climate supports a relict boreal ecosystem which includes at least 580 species of plants, 109 of which have distinctly northern ranges. Fifty-two

plant species and 16 animal species, listed as species of concern by the State of West Virginia Division of Natural Resources, are known or thought to occur on the property. Canaan Valley offers important staging habitat for the American woodcock and contains a large breeding population. The refuge supports populations of the threatened Cheat mountain salamander and endangered West Virginia northern flying squirrel. Threatened bald eagles use the valley in the winter. Endangered Indiana bats may forage and/or roost in the valley during the summer months.

The acquisition of approximately 6,200 acres in partnership with the Trust for Public Lands/Hancock Timber Resource Group increases the size of the **Lake Umbagog NWR** to over 16,000 acres. The new acreage includes maple and birch upland forest, spruce bog, and a large emergent marsh. In addition to protecting critical wetlands, this acquisition links together many of the previously acquired refuge holdings and also provides significantly improved public access. One of New Hampshire's most wild and scenic lakes, Lake Umbagog and the surrounding wetlands support enormous concentrations of wildlife including waterfowl, songbirds, loons, osprey, bald eagles, and moose.

The Centennial Valley Conservation Easement Program in Beaverhead and Madison Counties, Montana, protects and provides an additional vital habitat corridor between the Red Rock Lakes **NWR**, the surrounding National Forest and Bureau of Land Management lands, The Nature Conservancy conservation easements, and the Partners for Wildlife projects. The acquisition of 6,146 acres of easements by the Service in FY 2002 complements the other activities undertaken by The Nature Conservancy, the Montana Land Reliance, and the Montana Department of Fish, Wildlife and Parks. The project area is within a watershed of the Upper Red Rock River ecosystem. There are 24 plant and animal species of special concern in the Centennial Valley.

There are a number of inholdings within the **Charles M. Russell NWR** in northeastern Montana. During the fiscal year, the Service acquired 2,740 acres from the Rocky Mountain Elk Foundation. This refuge includes wilderness, national historic sites, wild and scenic river segments, habitat for endangered and threatened species, and migratory bird and resident species habitat. The refuge also provides habitat and release sites for the endangered black-footed ferret and protection for the endangered pallid sturgeon. Acquisitions at CMR are coordinated with the Montana Fish, Wildlife and Parks Department.

San Joaquin River NWR currently consists of 13,117 acres of sloughs, lakes, seasonally flooded wetlands, grasslands, pasture, cropland, and riparian habitat. The Service in cooperation with the State of California was able to secure \$7,000,000 in grant monies to put toward completion of the 4,040-acre acquisition of Mapes Ranch. The Mapes Ranch comprises over 50 percent of the entire refuge boundary. To date the Service has fee and easement interests in almost 9,724 acres of valuable wildlife habitat.

A significant inholding of 1,298 acres was acquired at the **Great Dismal Swamp NWR**. The Service has been working with the landowners since the 1970s. This tract contains unfragmented habitat which collectively provides protected feeding and breeding areas for black bear, turkey, great blue heron, neotropical migratory birds, wood ducks, and amphibians and reptiles such as the canebrake rattlesnake.

State	Unit Name	Acres	Date Est.
Alabama	Cahaba River NWR	1,120	09/25/02
Louisiana	Bayou Teche NWR	9,074	10/31/01
Louisiana	Red River NWR	3,857	08/22/02
Michigan	Detroit River IWR	326	12/21/01
Minnesota	Waseca County WPA	249	02/07/02

A complete list of new additions to the National Wildlife Refuge System is as follows:

TABLE 1 - SUMMARY BY CATEGORIES

CATEGORY		RESERVED FROM PUBLIC DOMAIN		ACQUIRED BY OTHER FEDERAL AGENCY		DEVISE	PURCI	ASED	AGREEMENT	TOTAL
		SOLE OR PRIMARY	SECONDARY	SOLE OR PRIMARY	SECONDARY	GIFT	ACRES	COST (\$)	OR LEASE	AUKES
NATIONAL WILDLIFE REFUGES	540	81,301,616.64	713, 174.61	3,115,807.54	941,661.35	703,140.82	4,054,794.60	1,662,780,890.69	1,273,885.82	92,104,081.38
WATERFOWL PRODUCTION AREAS	203	15,897.64	0.00	26,766.89	0.00	11,768.32	681,127.29	187,198,559.07	2,204,030.28	2,939,590.42
COORDINATION AREAS	50	56,586.61	0.00	139,342.97	55,739.14	0.00	681.13	13,480.00	63,544.00	315,893.85
TOTAL	793	81,374,100.89	713, 174.61	3,281,917.40	997,400.49	714,909.14	4,736,603.02	1,849,992,929.76	3,541,460.10	95,359,5 65.65
ADMINISTRATIVE SITES	48	49.95	0.00	7.40	0.00	36.75	1,025.15	10,570,271.05	48.04	1,167.29
NATIONAL FISH HATCHERIES	69	3,607.09	987.09	2,596.85	3,682.01	1,337.18	4,932.17	2,750,204.59	4,361.78	21,504.17
TOTAL	117	3,657.04	987.09	2,604.25	3,682.01	1,373.93	5,957.32	13,320,475.64	4,409.82	22,671.46
GRAND TOTAL	910	81,377,757.93	714,161.70	3,284,521.65	1,001,082.50	716,283.07	4,742,560.34	1,863,313,405.40	3,545,869.92	95,382,237.11

REPORT DEFINITIONS

THE FOLLOWING DEFINITIONS ARE USED SOLELY FOR ADMINISTRATIVE PURPOSES IN GROUPING LAND USE CATEGORIES FOR THIS REPORT AND DO NOT NECESSARILY REFLECT THE DEFINITIONS FOUND IN 50 CFR 25.12

ADMINISTRATIVE SITE:	LAND USED TO SUPPORT ADMINISTRATIVE PROGRAMS, SUCH AS MAINTENANCE FACILITIES OR OFFICES, AND OFF-SITE VISITOR CENTERS (TABLE 6)
COORDINATION AREA:	ANY AREA ADMINISTRATED AS PART OF THE NATIONAL WILDLIFE REFUGE SYSTEM AND MANAGED BY THE STATE UNDER COOPERATIVE AGREEMENTS BETWEEN THE SERVICE AND A STATE FISH AND WILDLIFE AGENCY (TABLE 5).
MIGRATORY WATERFOWL REFUGE ON A FEDERAL WATER RESOURCE PROJECT:	FEDERAL LAND MANAGED BY THE SERVICE AS PART OF THE NATIONAL WILDLIFE REFUGE SYSTEM TO MITIGATE A FEDERAL WATER RESOURCE PROJECT FOR THE BENEFIT OF MIGRATING WATERFOAL (AND OTHER WILDLIFE) UNDER THE FISH AND WILDLIFE COORDINATION ACT (TABLE 9).
NATIONAL FISH HATCHERY:	FACILITY WHERE FISH ARE RAISED. HATCHERY OBJECTIVES ARE TO REPLENISH DEPLETED STOCKS, TO MITIGATE FEDERAL WATER PROJECTS, TO ASSIST WITH THE MANAGEMENT OF FISHERY RESOURCES ON FEDERAL (PRIMARILY SERVICE) AND INDIAN LANDS, AND TO ENHANCE RECREATIONAL FISHERIES (TABLE 7.)
NATIONAL WILDLIFE REFUGE:	ANY AREA OF THE NATIONAL WILDLIFE REFUGE SYSTEM, EXCEPT COORDINATION AREAS AND WATERFOUL PRODUCTION AREAS (TABLE 3).
WATERFOWL PRODUCTION AREA:	ANY WETLAND OR POTHOLE AREA ACQUIRED PURSUANT TO THE MIGRATORY BIRD HUNTING AND CONSERVATION STAMP ACT OR OTHER STATUTORY AUTHORITY AND ADMINISTERED AS PART OF THE NATIONAL WILDLIFE REFUGE SYSTEMS AND IDENTIFIED BY COUNTY DESIGNATION (TABLE 4).
WILDERNESS AREA:	SERVICE LAND DESIGNATED BY CONGRESS TO BE MANAGED AS A UNIT OF THE NATIONAL WILDERNESS PRESERVATION SYSTEM, IN ACCORDANCE WITH THE TERMS OF THE WILDERNESS ACT OF 1964. ALL SERVICE WILDERNESS AREAS OCCUR WITHIN NATIONAL WILDLIFE REFUGES, WITH THE EXCEPTION OF MOUNT MASSIVE WILDERNESS AREA WHICH IS LOCATED AT THE LEADVILLE NATIONAL FISH HATCHERY (TABLE 8).

NOTE: FOR CONVERSION TO METRIC UNITS

1 ACRE = .405 HECTARES

STATE		RESERVE PUBLIC		ACQUIRED FEDERAL	by other Agency	DEVISE OR	PURCH	IASED	AGREEMENT	TOTAL
STATE		SOLE OR PRIMARY	SECONDARY	SOLE OR PRIMARY	SECONDARY	GIFT	ACRES	COST (\$)	OR LEASE	AURES
ALABAMA	10	0.00	0.00	8,322.98	37,821.62	1,214.59	10,850.91	25,052,957.00	1,317.69	59,527.79
ALASKA	49	76,243,205.75	66,651.00	1.89	0.00	43,221.98	275,455.23	125,386,511.65	145,693.53	76,774,229.38
ARIZONA	15	1,548,669.60	27,270.45	4,212.93	12,501.23	1,200.00	123,818.50	17,415,217.00	8,606.91	1,726,279.62
arkansas	13	8,881.60	0.00	163,974.36	823.77	3,841.20	183,098.78	64,354,626.98	711.40	361,331.11
CALIFORNIA	42	81,073.38	67,454.86	35,380.77	6,467.84	9,687.99	149,667.59	186,334,375.06	122,605.16	472,337.59
COLORADO	11	16,602.00	0.00	963.21	17,000.00	90.43	48,227.72	13,405,978.36	1,766.07	84,649.43
CONNECTICUT	1	0.00	0.00	0.00	4.90	243.79	621.93	15,753,590.00	1.72	872.34
DELAWARE	2	0.00	0.00	541.50	0.00	29.60	24,602.16	7,856,752.76	953.19	26,126.45
FLORIDA	30	4,853.76	154.00	32,609.64	138,262.70	4,386.68	247,072.41	123,561,105.45	550,657.60	977,996.79
GEORGIA	10	0.00	0.00	39,373.66	3,275.80	25,579.36	408, 365. 39	8,856,027.04	4,039.33	480,633.54
HAWAII	13	254,418.10	0.00	72.80	61.15	91.38	43,791.46	38, 574, 518.60	945.55	299,380.44
IDAHO	15	26,624.92	26,758.15	1,125.46	1,070.32	181.26	20,787.51	. 3,657,832.86	15,617.48	92, 165. 10
ILLINDIS	11	65.15	0.00	43,165.64	60,719.81	3,912.29	31,962.97	17,449,675.94	409.82	140,235.68
INDIANA	3	0.00	0.00	219.03	51,000.00	412.58		7,906,192.60	0.00	64,613,49
Indiana	27	333.66	0.00	i 0.00	47,237.94	81.22	12,981.88 64,428.70	36,671,425.96	712.01	112,793.53
	2/	0.00	0.00	116.50		199.20				58,695.05
KANSAS		0.00	0.00	0.00	29,241.21	0,00	29,131.77	5,573,019.40	6.37	
KENTUCKY	3 24	10,462.65	2,892.30	251,417.20	0.00	16,577.79	9,057.81 247,748.04	6,525,841.15 109,764,582.16	0.00	9,078.28 545,451.92
LOUISIANA		0.00	2,092.30	11,536.27	0.00					1
MAINE	12					4,252.99	44,856.99	30,921,517.02	734.82	61,381.07
MARYLAND	5	0.00	0.00	11,855.89	0.00	3,940.59	29,165.62	14,823,503.23	68.21	45,030.31
MASSACHUSETTS	12	0.00	0.00	4,454.53	0.00	720.69	11,539.95	17,824,348.74	81.58	16,796.75
MICHIGAN	13	2,999.51	121.70	7,506.64	1,653.32	424.25	102, 187. 51	6,589,041.02	351.00	115,243.93
MINNESOTA	59	288,18	0.00	164,451.26	15,674.97	3,679.43	287,920.03	97,157,483.08	75,407.54	547,421.41
MISSISSIPPI	12	4.0.08	0.00	72,576.62	7,070.45	4,979.21	130,879.37	77,478,243.03	10,493.60	226,039.33
MISSOURI	12	0.00	0.00	11,087.58	13,607.00	90.00	45,814.99	7,780,809.42	259.43	70,859.00
MONTANA	53	433, 134. 99	388,952.77	96,735.26	155,325.01	6,550.57	90,246.27	21,134,716.08	157,528.48	1,328,473.35
NEBRASKA	17	15,786.88	2,684.81	70,015.85	0.00	4,781.65	81,719.87	16,221,546.74	3,341.89	178,330.95
Nevada	11	2,218,410.57	18,261.22	0.00	623.20	2,539.11	85,817.81	22,976,078.25	63,964.22	2,389,616.13
NEW HAMPSHIRE	5	0.00	0.00	1,054.00	0.00	1,836.60	12,896.18	10,223,063.96	35,21	15,821.99
NEW JERSEY	4	. 0.00	0.00	6,86	1.%	4,025.79	64,256.86	104,214,144.10	2,905.35	71,196.82
NEW MEXICO	10	15,766.26	57,215.48	0.00	438.52	220,200.00	90,697.03	5,317,666.69	734,60	385,051.89
NEW YORK	12	0.00	0.00	1,829.19	0.00	5,624.04	19,681.25	10,345,319.67	1,946.95	29,081.43
NORTH CAROLINA	12	0.00	0.00	50,964.86	11.38	237,752.65	125,378.66	.32,893,903.52	9,840.30	423,947.85
North Dakota	108	18,537.86	0.00	138,434.97	14,962.69	4,333.98	318,787.45	29,174,186.86	1,070,969.53	1,566,026.48
OHIO	3	77.13	0.00	0.00	0.00	2,445.42	5,754.14	3,931,593.55	598.20	8,874.89
OKLAHOMA	10	77,966.20	0.00	622.49	61,224.08	450.55	25,906.49	13,477,664.31	3,861.89	170,031.70
OREGON	28	267,494.20	4,608.28	63,243.93	9,826.80	1,379.52	225,251.20	43,827,403.30	786.47	572,590.40
PENNSYLVANIA	4	0.00	0.00	87.26	45.04	243.14	9,672.39	9,855,576.75	0.00	10,047.83
RHODE ISLAND	5	0.00	0.00	581.96	0.00	630.89	810.16	15,369,500.00	156.20	2,179.21
SOUTH CAROLINA	9	0.00	0.00	55,214.67	100.00	8,862.73	54,865.19	19,816,578.22	43,915.16	162,957.75
South Dakota	51	1,848.76	0.00	28,782.89	581.00	7,969.75	163,612.51	29,398,902.79	1,097,669.97	1,300,464.88
TENNESSEE	8	0.00	0.00	7,925.87	53,310.81	8, 26	40,038.97	31,808,628.19	15,682.07	116,965.98
TEXAS	22	0.00	0.00	40,742.73	19,811.86	13,741.64	394,709.41	172,856,736.63	65,313.11	534,318.76
UTAH	9	65,780.81	0.00	2,382.91	0.00	4,272.21	34,673.44	3,468,528.72	4,917.28	112,026.65
/ERMONT	4	0.00	0.00	0.00	0.00	346.36	32,797.82	7,325,897.37	86.00	33, 230. 18
/IRGINIA	14	0.00	0.00	5,994.33	0.00	53,594.95	68,827.42	75,365,530.14	4,572.15	132,988.85
JASHINGTON	39	40,486.42	2,182.11	35,062.66	187,347.02	839.03	70,151.51	36,783,849.78	8,887.26	344,956.01
JEST VIRGINIA	4	0.00	0.00	18.90	0.00	166.87	18,381.08	42,934,380.56	28.34	18,595.19
VISCONSIN	26	747.93	0.00	99,468.37	40,341.00	174.64	95,700.33	20,454,897.32	37.76	236,470.03
WOMING	15	23,201.58	11,501.57	16,079.93	13, 549. 63	4,474.22	26,095.73	11,080,200.76	6,954.47	101,857.13
AMERICAN SAMOA	1	0.00	37,453.00	1,613.00	0.00	0.00	0.00	0.00	0.00	39,066.00
BAKER ISLAND	1	0.00	0.00	31,736.89	0.00	0.00	0.00	0.00	0.00	31,736.89
GLIAM	1	0.00	0.00	772.10	0.00	0.00	0.00	0.00	22,456.00	23, 228. 10

TABLE 2 -	SUMMARY	BY	STATES,	ASSOCIATED	GOVERNMENTS	and	POSSESSIONS
-----------	---------	----	---------	------------	--------------------	-----	-------------

STATE		RESERVE PUBLIC		ACQUIRED BY OTHER FEDERAL AGENCY		DEVISE	PURCH	IASED	AGREEMENT EASEMENT	TOTAL ACRES
SIAIE		SOLE OR PRIMARY	SECONDARY	SOLE OR PRIMARY	SECONDARY	GIFT	ACRES	COST (\$)	OR LEASE	AULO
HOWLAND ISLAND	1	0.00	0.00	32,550.25	0.00	0.00	0.00	0.00	0.00	32, 550. 25
JARVIS ISLAND	1	0.00	0.00	37,519.17	0.00	0.00	0.00	0.00	0.00	37,519.17
JOHNSTON ATOLL	1	0.00	0.00	0.00	0.00	0.00	0.00	0.00	100.00	100.00
KINGMAN REEF	1	0.00	0.00	426,392.00	0.00	0.00	0.00	0.00	0.00	426,392.00
MIDWAY ISLANDS	1	0.00	0.00	298, 362. 30	0.00	0.00	0.00	0.00	0.00	298,362.30
NAVASSA ISLAND	1	0.00	0.00	364,950.00	0.00	0.00	0.00	0.00	0.00	364,950.00
PALMYRA ATOLL	1	0.00	0.00	504,576.00	0.00	0.00	0.00	0.00	0.00	504,576.00
PUERTO RICO	5	0.00	0.00	5,788.54	68.00	0.00	1,270.00	2,999,265.63	787.10	7,913.64
VIRGIN ISLANDS	3	0.00	0.00	45.15	0.00	0.00	525,94	3,382,470.00	0.00	571.09
GRAND TOTAL	910	81,377,757.93	714, 161.70	3,284,521.65	1,001,082.50	716,283.07	4,742,560.34	1,863,313,405.40	3,545,869.92	95,382,237.11

TABLE 2A - 2002 FISCAL	YEAR SUMMARY BY STATES	, ASSOCIATED GOVERNMENTS AND POSSESSIONS

PTATE	RESEF	NED FROM C DOMAIN	ACQUIRED FEDERAL	By other Agency	DEVISE OR	PURCH	IASED	AGREEMENT EASEMENT	TOTAL ACRES
STATE	SOLE OR PRIMARY	SECONDARY	SOLE OR PRIMARY	SECONDARY	GIFT	ACRES	COST (\$)	OR LEASE	
ALABAMA	4 0.00	0,00	0.00	0.00	0.00	1,301.65	2,370,700.00	0.00	1,301.65
	8 0.00	0.00	0.00	0.00	33,805.67	923.64	1,005,260.00	.11	34,730.17
	1 0.00	0.00	0.00	0.00	0.00	0.00	0.00	7,030.72	7,030.72
ARKANSAS	3 0.00	0.00	0.00	0.00	0.00	1,840.00	2,742,585.00	(131.26)	1,840.00
CALIFORNIA	7 0.00	0.00	0.00	0.00	61.17	740.20	3,757,768.66	1,303.12	2,104.49
COLORADO	3 0.00	0.00	0.00	0.00	0.00	611.61	191,000.00	(511.79)	711.11
CONNECTICUT	1 0.00	0.00	0.00	0.00	0.00	36.30	491,850.00	0.00	36.30
DELAMARE	1 0.00	0.00	0.00	0.00	0.00	108.45	835,000.00	0.00	108.45
FLORIDA	5 0.00	0.00	0.00	0.00	(107.44)	105.87	8,667,325.00	0.00	(1.57)
IDAHO	1 0.00	0.00	0.00	0.00	0.00	148.90	203,000.00	0.00	148.90
ILLINOIS	3 0.00	0.00	0.00	0.00	0.00	1,040.50	592,700.00	0.00	1,040.50
INDIANA	1 0.00	0.00	0.00	0.00	0.00	18.42	12,300.00	0.00	18.42
ICHA	9 0.00	0.00	0.00	0.00	0.00	2,308.78	4,236,863.04	0.00	2,308.78
LOUISIANA	9 0.00	0.00	0.00	0.00	0.00	14,728.20	7,345,740.00	2,280.00	17,860.71
MAINE	3 0.00	0.00	0.00	0.00	0.00	3,329.64	1,470,236.35	60.34	3,389.98
MARYLAND	2 0.00	0.00	0.00	0.00	0.00	238.51	926,396.62	.27	238.78
MASSACHUSETTS	3 0.00	0.00	0,00	0.00	0.00	167.12	1,705,937.00	0.00	167.12
MICHIGAN	1 0.00	0.00	0.00	0.00	0.00	(279.02)	0.00	0.00	(279.02)
MINNESOTA	3 0.00	0.00	0.00	0.00	20.74	2,287.02	2,179,126.32	1,637.20	3,944.96
MISSISSIPPI	7 0.00	0.00	0.00	0.00	80.00	921.41	1,454,451.00	0.00	1,001.41
MONTANA	5 0.00	0.00	0.00	0.00	7.85	3,109.00	1,518,400.00	15,661.73	18,778.58
NEBRASKA	4 0.00	0.00	(159.30)	0.00	163.00	543.22	453,900.00	(553.00)	546.92
NEVADA	3 0.00	0.00	0.00	0.00	0.00	1,971.86	2,060,832.00	0.00	1,971.86
NEW HAMPSHIRE	1 0.00	0.00	0.00	0.00	0.00	8,204.30	3,682,371.00	0.00	8,204.30
NEW JERSEY	3 0.00	0.00	0.00	0.00	46.29	445.29	5,983,089.33	.25	491.83
NEW YORK	1 0.00	0.00	0.00	0.00	0.00	74.79	69,495.00	0.00	74.79
NORTH CAROLINA	2 0.00	0.00	0.00	0.00	0.00	1,297.90	1,112,180.00	(3,930.08)	1,297.90
NORTH DAKOTA	9 0.00	0.00	0.00	0.00	0.00	625.02	336,760.00	34,348.88	34,991.90
OHIO	1 0.00	0.00	0.00	0.00	0.00	0.00	0.00	.05	.05
OKLAHOMA	2 0.00	0.00	0.00	0.00	0.00	1,108.35	880,815.00	0.00	1,108.35
OREGON	2 0.00	0.00	0.00	0.00	0.00	139.83	253,000.00	0.00	139.83
RHODE ISLAND	2 0.00	0.00	0.00	0.00	0.00	26.70	1,700,000.00	0.00	26.70
SOUTH CAROLINA	1 0.00	0.00	0.00	0.00	0.00	510.67	1,163,965.00	D.00	510.67
South Dakota	i4 0.00	0.00	0.00	0,00	1,560.36	941.63	622,466.50	59,866.02	62,426.01
TENNESSEE	2 0.00	0.00	0.00	0.00	0.00	1,497.99	2,612,500.00	0.00	5,046.99
TEXAS	6 0.00	0.00	160.00	0.00	529.55	2,692.33	1,840,108.25	680.08	4,061.96
UTAH	2 0.00	0.00	0.00	0.00	0.00	0.00	0.00	0.00	0.00
VERMONT	1 0.00		0.00	0.00	0.00	263.44	227,500.00	0.00	263.44
VIRGINIA	2 0.00		0.00	0.00	0.00	484.54	4,833,984.00	0.00	484.54
WASHINGTON	5 0.00		0,00	0.00	19.50	941.29	3,341,000.00	80.30	1,041.09
WEST VIRGINIA	1 0.00		0.00	0.00	0.00	11,961.43	16,000,000.00	0.00	11,961.43
WISCONSIN	8 0.0		0.00	0.00	0.00	596.19	1,699,888.94	0.00	596.19
WYOMING	2 1,742.70		170.00	0.00	0.00	0.00	0.00	320.00	2,232.76
VIRGIN ISLANDS	1 0.0	0.00	0.00	0.00	0.00	.82	30,100.00	0.00	.82
GRAND TOTAL 2	5 1,742.7	5 0.00	170.70	0.00	36,186.69	68,013.79	90,610,594.01	118,142.94	233,960.77

STATE AND UNIT		RESERVE	ED FROM DOMAIN) by other Agency	DEVISE OR	PURCH	ASED	AGREEMENT	TOTAL ACRES
STATE AND UNIT		SOLE OR PRIMARY	SEC	CONDARY	SOLE OR PRIMARY	SECONDARY	GIFT	ACRES	COST (\$)	OR LEASE	
LABAMA		0.00		0.00	0.00	0.00	135.05	6,087.59	21,093,794.00	575.00	6,797.6
BON SECOUR				0.00	0.00	0.00	0.00	1,120.00	2,103,000.00	0.00	1,120.0
CAHABA RIVER		0.00			0.00	E 4,218.00	0.00	0.00	0.00	0.00	4,218.0
CHOCTAW		0.00		0.00		-	0.00	24.19	80,000.00	0.00	7,953.1
EUFAULA	(1)	0.00		0.00	0.00	,,					
FERN CAVE		0.00		0.00	0.00	0.00	0.00	199.23	110,000.00	0.00	199.2
FSA INTEREST AL	** *	0.00		0.00	0.00	0.00	0.00	0.00	0.00	742.69	742.6
GRAND BAY	(27)	0.00		0.00	0.00	0.00	895.86	1,822.00	710,613.00	0.00	2,717.8
KEY CAVE		0.00		0.00	0.00	0.00	0.00	1,060.00	0.00	0.00	1,060.0
SAUTA CAVE		0.00		0.00	0.00	0.00	0.00	264.00	575,000.00	0.00	264.0
WATERCRESS DARTER		0.00		0.00	0.00	0.00	0.00	24.52	230,850.00	0.00	24.
WHEELER		0.00		0.00	8,322.98	т 25,674.62	183.68	249.38	149,700.00	0.00	34,430.0
STATE TOTAL	10	0.00		0,00	8,322.98	37,821.62	1,214.59	10,850.91	25,052,957.00	1,317.69	59,527.7
LASKA ALASKA MARITIME		3,361,307.44	N	65,695.00	0.00	0.00	0.00	11,035.02	7,677,891.80	27,209.33	3,465,246.7
ALASKA PENINSULA		3,456,905.00	ĺ	0.00	0.00	0.00	34,320.12	43,184.99	209,100.00	.34	3,534,410.4
ARCTIC		19,263,110.00	LM	0.00	0.00	0.00	0.00	22,812.00	0.00	.40	19,285,922.
BECHAROF		1,200,000.00		0.00	0.00	0.00	0.00	17.75	204, 300.00	0.00	1,200,017.
		3,850,000.00		0.00	0.00	0.00	0.00	319.99	196,500.00	1.22	3,850,321.
INNOKO			N	893.00	0.00	0.00	7,981.78	0.00	0.00	0.00	311,075.
IZEMBEK		-	N	0.00	0.00	0.00	0.00	159.91	68,000.00	0.00	1,430,159.
KANUTI		1,430,000.00					0.00	3,675.90	7,319,299.96	30.33	1,908,178.
KENAI		1,904,472.00		0.00	0.00	0.00	883.33		105,817,995.84	101,000.24	1,933,392.
KODIAK		1,656,169.40		0.00	0.00	0.00		175,339.06 0.00	0.00	.53	
KOYUKUK		3,550,000.00		0.00	0.00	0.00	0.00				3,550,000.
NOWITNA		1,560,000.00		0.00	0.00	0.00	0.00	0.00	0.00	0.00	1,560,000.
SELAWIK		2,150,000.00	1	0.00	0.00	0.00	0.00	0.00	0.00	2.01	2,150,002.
TETLIN		700,000.00		0.00	0.00	0.00	0.00	5.00	15,500.00	53.54	700,058.
TOGIAK		4,097,430.00		0.00	0.00	0.00	0.00	1,309.66	1,707,000.00	1.28	4,098,740.
YUKON DELTA		19,131,581.00	BIA	63.00	0.00	0.00	0.00	17,093.00	0.00	17,357.48	19,166,094.
YUKON FLATS		8,630,000.00		0.00	0.00	0.00	0.00	399.85	176,000.00	. 53	8,630,400.
STATE TOTAL	16	76,243,175.84	ļ	66,651.00	0.00	0.00	43, 185. 23	275,352.13	123,391,587.60	145,657.23	76,774,021.
RIZONA BILL WILLIAMS RIVER		2,781.00	R	943.07	0.00	R 756.00	0.00	1,574.69	1,600,000.00	0.00	6,054.
BUENOS AIRES		0.00		0.00	0.00	0.00	0.00	116,312.99	13,703,291.00	1,462.77	117,775.
CABEZA PRIETA		860,000.00		0.00	0.00	0.00	0.00	41.32	18,300.00	0.00	860,041.
CIBOLA	(2)	3,577.92		0.00		R 623.38	0.00	191.81	382,000.00	0,00	8,606.
HAVASU	(2)		R	10,418.30		R 9,816.98	0.00	40.00	8,000.00	0.00	30,279.
	(2)	0.00		15,861.27	0.00	R 1,304.87	0.00	643.62	201,724.00	0.00	17,809.
IMPERIAL KOFA	121	665,400.00	ľ.	0.00	0.00	0.00	0.00	1,080.00	396,000.00	0,00	666,480.
LESLIE CANYON	ľ	0,00		0.00	0.00	0.00	1,200.00	1,564.76	250,000.00	7,030.72	9,795.
SAN BERNARDINO		0.00		0.00	0.00	0.00	0.00	2,367.87	830,600.00	.70	2,368.
STATE TOTAL	9	1,541,763,46		27,222.64	4,212.93	12,501.23	1,200.00	123,817.06	17,389,915.00	8,494.19	1,719,211.
····		.,		,							
RKANSAS BALD KNOB		0.00		0.00	0.00	0.00	0.00	14,759.95	9,182,000.00	0.00	14,759.
BIG LAKE		8,875.60		0.00	1,597.34	0.00	0.00	562.91	31,854.69	.25	11,036.
	l	0.00		0.00	6,091.19	0.00	787.12	50,080.92	37,419,678.42	0.00	56,959.
CACHE RIVER		0.00		0.00	64,813.34	0.00	0.00	88.80	100,000.00	0.00	64,902
Cache River Felsenthal			1	0.00	3,161.47	0.00	0.00	0.00	0.00	297.20	3,458
FELSENTHAL	** *	0.00					1			_	
FELSENTHAL FSA INTEREST AR	** *	0.00 0.00		0.00	4,068.00	0.00	28.85	2,201.45	339,903.00	.73	
	** *				4,068.00 0.00	0.00	28.85 0.00	123.59	109,136.00	0.00	123
FELSENTHAL FSA INTEREST AR HOLLA BEND	** *	0.00		0.00							6,299. 123. 12,962. 26,815.

STATE AND UNIT	PUBLIC	D FROM DOMAIN		D BY OTHER AGENCY	DEVISE OR	PURCH	ASED	AGREEMENT	TOTAL
	SOLE OR PRIMARY	SECONDARY	SOLE OR PRIMARY	SECONDARY	GIFT	ACRES	COST (\$)	OR LEASE	
ARKANSAS				0.00	0.00	E (0) 47	1 754 (44 00	0.00	E (0) 47
WAPANOCCA WHITE RIVER	0.00 6.00	0.00	0.00 84,243.02	0.00 E 45.80	0.00 1,092.12	5,484.17 72,614.56	1,351,416.00 5,464,193.37	0.00 413.22	5,484.17 158,414.72
STATE TOTAL 10	8,881.60	0.00	163,974.36	745.80	3,841.20	183,061.94	64,298,701.98	711.40	361,216.30
CALIFORNIA									
ANTIOCH DUNES	0.00	0.00	0.00	0.00	0.00	55.38	2,135,000.00	0.00	55.38
BITTER CREEK	0.00	0.00	0.00	0.00	40.00	14,056.70	4,779,600.00	0.00	14,096.70
BLUE RIDGE	0.00	0.00	0.00	· 0.00	0.00	897.08	642,500.00	0.00	897.08
BUTTE SINK	0.00	0.00	0.00	0.00	0.00	732.86	3,850,700.00	10,310.64	11,043.50
CASTLE ROCK	0.00	0.00	0.00	0.00	0.00	13.89	41,250.00	0.00	13.89
CIBOLA (3) *	1,255.00	0.00	2,094.52	0.00	600.00	0.00	0.00	297.00	4,246.52
CLEAR LAKE	0.00	R 33,440.00	13,020.07	0.00	0.00	0.00	0.00	0.00	46,460.07
COACHELLA VALLEY	0.00	0.00	0.00	0.00	1,029.51	2,548.10	9,313,908.77	0.00	3,577.61
COLUSA	0.00	0.00	0.00	0.00	0.00	4,039.71	291,280.85	. 27	4,039.98
DELEVAN	0.00	0.00	0.00	0.00	0.00	5,796.54	2,345,739.00	0.00	5,796.54
DON EDWARDS SAN FRAN. BAY	0.00	0.00	37.26	0.00	449.34	19,601.16	35,716,134.00	2,301.98	22,389.74
ELLICOTT SLOUGH	0.00	0.00	0.00	0.00	0.00	164.44	971,000.00	35.11	199.55
FARALLON	91.00	CG 120.00	0.00	0.00	0.00	0.00	0.00	0.00	211.00
FSA INTEREST CA ** *	0.00	0.00	80.00	0.00	0.00	0.00	0.00	0.00	80.00
GRASSLANDS	0.00	0.00	0.00	0.00	0.00	13,064.85	13,811,228.00	67,479.07	80,543.92
GUADALUPE-NIPOMO DUNES	0.00	0.00	0.00	0.00	2,553.00	0.00	0.00	0.00	2,553.00
HAVASU (3) *	10.00	R 4,160.23	0.00	R 3,065.11	0.00	0.00	0.00	0.00	7,235.34
HOPPER MOUNTAIN	0.00	0.00	0.00	0.00	0.00	2,471.00	640,000.00	0.00	2,471.00
HUMBOLDT BAY	0.00	CG 1.00	0.00	0.00	485.48	2,425.24	5,244,610.00	0.00	2,911.72
IMPERIAL (3) *	0.00	R 6,309.05	0,00	R 1,649.14	0.00	0.00	0.00	0.00	7,958.19
KERN	0.00	0.00	0.00	0.00	0.00	10,618.17	579,912.00	0.00	10,618.17
LOWER KLAMATH (4)	39,315.72	0.00	0.00	0.00	447.89	4,530.53	3,390,123.00	0.00	44,294.14
MARIN ISLANDS	0.00	0.00	0.00	0.00	102, 59	28.70	1,010,000.00	0.00	131.29
MERCED	0.00	0.00	0.00	0.00	0.00	3,803.82	2,180,000.00	1.76	3,805.58
MODOC	40.00	0.00	0.00	0.00	310.00	6,670.62	1,548,854.19	. 61	7,021.23
NORTH CENTRAL VALLEY	0.00	0.00	0.00	0.00	0.00	586.63	1,565,531.00	6,543.76	7,130.39
PIXLEY	0.00	0.00	4,521.05	0.00	170.00	1,693.53	1,339,998.00	4.55	6,389.13
SACRAMENTO	0.00	0.00	0.00	0.00	0.00	10,783.34	162,998.00	0.00	10,783.34
SACRAMENTO RIVER	0.00	0.00	0.00	0.00	54.23	10,795.08	30,825,571.65	6,680.99	17,530.30
SALINAS RIVER	0.00	0.00	363.61	0,00	0.00	0.00	0.00	3.82	367.43
SAN DIEGO	0.00	0.00	88.00	0.00	2,371.16	5,352.06	21,181,920.00	2,201.01	10,012.23
SAN JOAQUIN RIVER	0.00	0.00	0.00	0.00	0.00	6,776.49	21,345,808.00	2,946.97	9,723.46
SAN LUIS	8.00	0.00	14,760.00	0.00	0.00	7,422.41	2,171,055.00	703.00	22,893.41
san pablo bay	0.00	0.00	0.00	0.00	248.72	1,741.00	6,742,600.00	11,200.00	13,189.72
SEAL BEACH	ú.00	0.00	0.00	N 852, 17	0.00	0.00	0.00	58.54	910.71
SONNY BOND SALTON SEA	0.00	R 23,424.58	360.98	0.00	0.00	9,342.14	294,461.80	4,531.17	37,658.87
STONE LAKES	0.00	0.00	0.00	0.00	510.27	627,99	4,113,089.00	1,705.56	2,843.82
SUTTER	0.00	0.00	0.00	0.00	0.00	2,590.16	291,281.80	0.00	2,590.16
SWEETWATER MARSH	0.00	0.00	0.00	0.00	315.80	0.00	0.00	D,00	315.80
TIJUANA SLOUGH	0.00	0.00	D.00	N 551.42	0.00	406.08	7,655,000.00	65.00	1,022.50
TULE LAKE	39,103.37	0.00	0.00	0.00	0.00	9.37	0.00	3.84	39,116.58
WILLOW CREEK-LURLINE	0.00	0.00	0.00	0.00	0.00	0.00	0.00	5,467.50	5,467.50
STATE TOTAL 38	79,823.09	67,454.86	35,325.49	6,117.84	9,687.99	149,645.07	186, 181, 154.06	122,542.15	470,596.49
COLORADO ALAMOSA	86.29	0.00	816.40	0.00	0.00	10,266.42	1,590,463.16	0.00	11,169.11
ARAPAHO	4,792.54	0.00	0.00	0.00	0.00	18,451.33	4,938,286.00	0.00	23,243.87
BROWNS PARK	6,794.30	0.00	0.00	0.00	0.00	5,355.53	642,976.00	1,305.47	13,455.30
COLORADO RIVER (45)*	0.00	0.00	17.64	0.00	0.00	0.00	0.00	161.31	178.95
	0.00								

STATE AND UNIT		RESERVI PUBLIC			d by other L Agency	DEVISE OR	PURCH	ASED	AGREEMENT EASEMENT	TOTAL
SIAL AND UILT		SOLE OR PRIMARY	SECONDARY	SOLE OR PRIMARY	SECONDARY	GIFT	ACRES	COST (\$)	OR LEASE	Noneo
COLORADO	** *	0.00	0.00	0.00	0.00	0.02	0.00	0.00	20(00	
FSA INTEREST CO	~ ^	0.00	0.00	D.00	0.00	0.00	0.00	0.00	296.00	296.00
MONTE VISTA		800.00	0.00	0.00	0.00	83.33	13,950.66	2,241,750.00	0.00	14,833.99
ROCKY MOUNTAIN ARSENAL		0.00	0.00	0.00	E 17,000.00	0.00	0.00	0.00	0.00	17,000.00
TWO PONDS		0.00	0.00	0.00	0.00	7.10	64.94	3,946,103.20	0.00	72.04
STATE TOTAL	6	12,473.13	0.00	834.04	17,000.00	90.43	48,088.88	13,359,578.36	1,762.78	80,249.26
CONNECTICUT STEWART B. MCKINNEY		0.00	0.00	0.00	CG 4.90	243.79	621.93	15,753,590.00	1.72	872.34
STATE TOTAL	1	0.00	0.00	0.00	4.90	243.79	621.93	15,753,590.00	1.72	872.34
elaware Bombay Hook		0.00	0.00	541.50	0.00	0.00	15,436.26	1,637,288.60	80.00	16,057.76
	** *	0.00								
FSA INTEREST DE			0.00	0.00	0.00	0.00	0.00	0.00	2.60	2.60
PRIME HOOK		0.00	0.00	0.00	0.00	29.60	9,165.90	6,219,464.16	870.59	10,066.09
STATE TOTAL	2	0.00	0.00	541.50	0.00	29.60	24,602.16	7,856,752.76	953.19	26,126.45
LORIDA ARCHIE CARR		0.00	0.00	1.42	0.00	76.99	42.64	11,778,928.00	112.98	234.03
ARTHUR R. MARSHALL		0.00	0.00	0.00	0.00	0.00	2,549.77	118,511.97	143,237.60	145,787.37
CALOOSAHATCHEE		40.00	0.00	0.00	0.00	0.00	0.00	0.00	0.00	40.00
CEDAR KEYS	,	378.61	0.00	0.00	0.00	0.00	342.54	681,190.00	170.00	891.15
CHASSAHOWITZKA		320.56	0.00	0.00	0.00	0.00	30,522.35	496,746.12	0.00	30,842.91
CROCODILE LAKE		0.00	0.00	0.00	0.00	40.63	6,521.65	13,092,844.00	125.76	6,688.04
		0.00		0.00		0.00				-
CRYSTAL RIVER			0.00		0.00		80.13	1,132,180.00	0.00	80.13
EGMONT KEY		328.30	0.00	0.00	0.00	0.00	0.00	0.00	0.00	328,30
FLORIDA PANTHER		Q.00	0.00	0.00	0.00	594.00	25,935.04	10,232,916.68	0,00	26,529.04
FSA INTEREST FL	** *	0.00	0.00	241.74	0.00	0.00	0.00	0.00	2,881.79	3,123.53
GREAT WHITE HERON		770.40	0.00	264.95	0.00	283.24	5,181.99	3,158,327.77	186,287.05	192,787.63
HOBE SOUND		0.00	0.00	0.00	0.00	1,020.94	4.28	18,000.00	8.50	1,033.72
ISLAND BAY		20.24	0.00	0.00	0.00	0.00	0.00	0.00	0.00	20.24
J. N. DING DARLING		407.02	0.00	0.00	0.00	366.20	4,440.42	4,826,381.50	1,174.64	6,388.28
key west	Í	1,865.17	CG 154.00	0.00	0.00	0.00	0.00	0.00	206,289.00	208,308.17
LAKE WALES RIDGE		0.00	0.00	0.00	0.00	0.00	1,840.40	3,291,600.00	0.00	1,840.40
LAKE WOODRUFF		0.00	0.00	7.00	0.00	642.66	18,502.36	1,404,690.75	2,407.00	21,559.02
LOWER SUWANNEE		0.00	0.00	0.00	0.00	75.00	49,124.38	13,652,060.00	1,831.14	51,030.52
MATLACHA PASS		277.61	0.00	0.00	0.00	115.03	0.00	0.00	0.00	392.64
MERRITT ISLAND		0.00	0.00	0.00	NA 138,262.70	0.00	925.70	1,335,689.00	1.00	139, 189. 40
NATIONAL KEY DEER		52.78	0.00	0.00	0.00	805.85	7,836.57	27,145,058.41	257.11	8,952.31
OKEFENOKEE	(1)	0.00	0.00	0.00	0.00	0.00	3,678.14	52,636.00	46.34	3,724.48
PASSAGE KEY		36.37	0.00	0.00	0.00	0.00	0.00	0.00	27.50	63.87
PELICAN ISLAND		43.00	0.00	0.00	0.00	0.00	345.63	22,029,210.00	4,987.30	5,375.93
PINE ISLAND		175.17	0.00	0.00	0.00	0.00	427.07	2,434,000.00	0.00	602.24
PINELLAS		0.00	0.00	0.00	0.00	0.00	17.35	23,000.00	377.00	394.35
ST. JOHNS		0.00	0.00	0.00	0.00	2.50	6,254.95	2,878,323.64	0.00	6,257.45
ST. MARKS		93,20	0.00	31,709.49	0.00	363.64	35,054.45	1,743,811.61	402.29	67,623.07
ST. VINCENT		45.33	0.00	0.00	0.00	0.00	12,444.60	2,035,000.00	0.00	12,489.92
TEN THOUSAND ISLANDS		0.00	0.00	0.00	0.00	0.00	35,000.00	0.00	33.60	35,033.60
STATE TOTAL	29	4,853.76	154.00	32,224.60	138, 262.70	4, 386. 68	247,072.41	123,561,105.45	550,657.60	977,611.75
EDRGIA										
BANKS LAKE		0.00	0.00	490.00	0.00	0.00	3,069.00	356,000.00	0.00	3,559.00
BLACKBEARD ISLAND		0.00	0.00	4,658.64	0.00	0.00	959.00	0.00	0.00	5,617.64
BOND SWAMP		0.00	0.00	0.00	0.00	0.00	5,490.25	2,758,250.00	0.00	5,490.25
EUFAULA	(5) *	0.00	0.00	0.00	E 3,231.00	0.00	0.00	0.00	0.00	3,231.00
FSA INTEREST GA	** *	0.00	0.00	886.38	0.00	0.00	0.00	0.00	3,909.19	4,795.57

	RESERVE PUBLIC) by other Agency	DEVISE	PURCH	ASED	AGREEMENT	TOTAL
STATE AND UNIT	SOLE OR PRIMARY	SECONDARY	SOLE OR PRIMARY	SECONDARY	OR GIFT	ACRES	COST (\$)	EASEMENT OR LEASE	ACRES
GEDRGIA									
HARRIS NECK	0.00	0.00	2,686.94	0.00	0.00	66.41	450,000.00	70.57	2,823.92
OKEFENDKEE (6) *	0.00	0.00	1,860.44	0.00	15,403.63	374,137.92	1,780,185.12	0.00	391,401.99
PIEDMONT	0.00	0.00	24,238.22	0.00	0.00	10,717.46	44,000.00	11.30	34,966.98
Savannah (7)	0.00	0.00	4,015.04	0.00	0.00	9,280.17	3,321,852.40	28.27	13,323.48
WASSAW	0.00	0.00	0.00	0.00	10,049.87	0.00	0.00	20.00	10,069.87
WOLF ISLAND	0.00	0.00	538.00	0.00	0.00	4,587.82	120,813.52	0.00	5,125.82
STATE TOTAL 8	0.00	0.00	39,373.66	3,231.00	25,453.50	408,308.03	8,831,101.04	4,039.33	480,405.52
HAWAII HAKALAU FOREST	0.00	0.00	0.00	0.00	0.00	38,005.12	26, 178, 265.00	25.32	38,030.44
HANALEI	0.00	0.00	0.00	0.00	0.00	917.42	1,289,080.60	0.00	917.42
HAWAIIAN ISLANDS	254,418.10	0.00	0.00	0.00	0.00	0.00	0.00	0.00	254,418.10
HULEIA	0.00	0.00	0.00	0.00	0.00	240.17	327,623.00	.94	241.11
JAMES CAMPBELL	0.00	0.00	0.00	0.00	0.00	0.00	0.00	165.51	165.51
каканата	0.00	0.00	0.00	0.00	0.00	44.61	684,550.00	-0.00	44.61
KEALIA POND	0.00	0.00	0.00	0.00	0.00	0.00	0.00	691.56	691.56
KILAUEA POINT	0,00	0.00	31.00	0.00	91.38	59.48	6,475,000.00	16.82	198.68
OAHU FOREST	Ú.00	0.00	0.00	0.00	0.00	4,524.66	3,620,000.00	44.90	4,569.56
PEARL HARBOR	0.00	0.00	37.37	N 61.15	0.00	0.00	0.00	0.00	98.52
STATE TOTAL 10	254,418.10	0.00	68.37	61.15	91.38	43,791.46	38, 574, 518. 60	945.05	299,375.51
IDAHO BEAR LAKE	16,977.61	0.00	0.00	0.00	0.00	1,107.97	339,879.30	0.00	18,085.58
CAMAS	0.00	0.00	0.00	0.00	0.00	10,578.34	202,700.84	0.00	10, 578.34
DEER FLAT (4)		R 9,993.28	0.00	0.00	21.26	242.89	26,415.50	0.00	11,265.39
FSA INTEREST ID ** *	0.00	0.00	998.60	0.00	0.00	0.00	0.00	112.00	1,110.60
GRAYS LAKE	80.00	0.00	0.00	0.00	160.00	3,903.93	1,833,100.00	15,421.15	19,565.08
KOOTENAI	0.00	0.00	0.00	0.00	0.00	2,774.15	708,100.00	.14	2,774.29
MINIDOKA	2,863.93	R 16,764.87	0.00	R 1,070.32	0.00	0.00	0.00	2.49	20,701.61
STATE TOTAL 6	20,929.50	26,758.15	998.60	1,070.32	181.26	18,607.28	3,110,195.64	15,535.78	84,080.89
ILLINOIS	0.00	0.00	0.00	0.00	1 709 57	/ /00 /1	70 502 80	2(8,72)	
Chautauqua Crab orchard	0.00	0.00	0.00 42,507.58	0.00	1,708.54	4,488.41	30,592.80	248.62	6,445.57
CYPRESS CREEK	0.00	0.00	42,507.58	0.00	0.00	1,380.94 15,099.47	436,103.50 11,233,328.20	0.00 .00	43,888.52 15,099.47
EKIQUON	0.00	0.00	0.00	0.00	0.00	2,154.94	3,145,400.00	0.00	2,154.94
FSA INTEREST IL ** *	0.00	0.00	335.40	0.00	0.00	0.00	0.00	0.00	335,40
GREAT RIVER (8)	0.00	0.00		E 5,490.81	59.95	1,559.87	353,202.72	0.00	7,110.63
MEREDOSIA	0.00	0.00	0.00	0.00	2,141.49	1,259.31	1,328,790.00	0.00	3,400.80
MIDDLE MISSISSIPPI RIVER (8)	0.00	0.00	0.00	0.00	0.00	2,237.53	399,795.00	0.00	2,237.53
PORT LOUISA (19)	0.00	0.00		E 1,466.00	0.00	4.60	11,500.00	.29	1,470.89
TWO RIVERS (8)	0.00	0.00		E 7,017.00	2.31	853.17	462,343.75	160.72	8,033.20
UPPER MISSISSIPPI RIVER (9)	65.15	0.00	322.66	E 20,120.00	0.00	· 2,924.73	48,619.97	. 19	23,432.73
STATE TOTAL 10	65.15	0.00	43,165.64	34,093.81	3,912.29	31,962.97	17,449,675.94	409.82	113,609.68
	0.00	0.00	0.00	A E1 000 00	0.00	0.00	0.00	0.00	E1 000 00
BIG CAKS FSA INTEREST IN ** *	0.00	0.00	219.03	A 51,000.00	0.00	0.00	0.00	0.00	51,000.00
	0.00	0.00	219.03 0.00	0.00	0.00 78.23	0.00	0.00	0.00	219.03
Muscatatuck Patoka River	0.00	0.00 0.00	0.00	0.00	334.35	7,723.99 5,257.89	3,612,837.72 4,293,354.88	0.00	7,802.22 5,592.24
STATE TOTAL 3	0.00	0.00	219.03	51,000.00	412.58	12,981.88	7,906,192.60	0.00	64,613.49
IOWA									
DESOTO (10)	0.00	0.00	0.00	0.00	0.00	3,499.16	735,409.28	3.61	3,502.77
DRIFTLESS AREA	0.00	0.00	0.00	0.00	0.00	776.84	429,718.50	0.00	776.84

		RESERVE PUBLIC			d by other L agency	DEVISE	PURCH	ASED	AGREEMENT	TOTAL
STATE AND UNIT	ſ	SOLE OR PRIMARY	SECONDARY	SOLE OR PRIMARY	SECONDARY	OR GIFT	ACRES	COST (\$)	EASEMENT OR LEASE	ACRES
ICHA										
NEAL SMITH		0.00	0,00	0.00	0.00	0.00	5,366.35	7,502,780.00	0.00	5,366.35
NORTHERN TALLGRASS PRAI		0.00	0.00	0.00	0.00	0.00	160.00	176,000.00	0.00	160.00
Port Louisa	(11)*	0.00	0.00		E 10,423.94	80.00	12,119.43	2,680,549.54	0.00	22,623.37
UNION SLOUGH	1	0.00	0.00	0.00	0.00	0.00	2,845.24	210,407.69	70.70	2,915.94
UPPER MISSISSIPPI RIVER	(13)*	333.66	0.00	0.00	E 30,315.00	.57	20,389.98	409,867.96	0.00	51,039.21
STATE TOTAL	5	333.66	0.00	0.00	40,738.94	80.57	45,157.00	12,144,732.97	74.31	86,384.48
KANSAS FLINT HILLS		0.00	0.00	0.00	E 18,463.21	0.00	0.00	0.00	.15	18,463.36
FSA INTEREST KS	** *	0.00	0.00	116.50	0.00	0.00	0.00	0.00	0.00	116.50
KIRWIN		0.00	0.00	0.00	R 10,778.00	0.00	0.00	0.00	0.00	10,778.00
MARAIS DES CYGNES		0.00	0.00	0,00	0.00	0.00	7,303.34	3,113,781.40	0.00	7,303.34
QUIVIRA		0.00	0.00	0.00	0.00	199.20	21,820.10	2,059,238.00	0.00	22,019.30
STATE TOTAL	4	0.00	D.00	116.50	29,241.21	199.20	29,123.44	5,173,019.40	.15	58,680.50
KENTUCKY CLARKS RIVER		0.00	0.00	0.00	0.00	0.00	6,613.61	5,818,751.00	0.00	6,613.61
	(38)*	0.00	0.00	0,00	0.00	0.00	404.56	288,640.00	0.00	404.56
ohio River Islands Reelfoot	(14)	0.00	0.00	0.00	0.00	0.00	2,039.64	418,450.15	0.00	2,039.64
STATE TOTAL	2	0.00	0.00	0.00	0.00	0.00	9,057.81	6,525,841.15	0.00	9,057.81
LOUISIANA	-									
ATCHAFALAYA		0.00	0.00	0.00	0.00	0.00	15,255.23	11,065,618.00	0.00	15,255.23
BAYOU COCODRIE		0.00	0.00	0.00	0.00	0.00	13,168.51	7,016,578.00	0.00	13,168.51
BAYOU SAUVAGE		0.00	0.00	0.00	0.00	0.00	22,263.05	10,959,000.00	0.00	22,263.05
BAYOU TECHE		0.00	0.00	0.00	0.00	0.00	9,073.50	2,234,000.00	0.00	9,073.50
BIG BRANCH MARSH		0.00	0.00	0.00	0.00	11,586.54	4,417.25	8,514,174.00	0.00	16,003.79
BLACK BAYOU LAKE		0.00	0.00	0.00	0.00	0.00	2,272.01	5,033,500.00	1,620.00	3,892.01
BOGUE CHITTO	(27)	0.00	0.00	0.00	0.00	35.00	28,755.79	13,438,223.85	762.00	29,552.79
BRETON		9,047.00	0.00	0.00	0.00	0.00	0.00	0.00	0.00	9,047.00
CAMERON PRAIRIE		0.00	0.00	0.00	0.00	0.00	9,621.30	5,090,650.00	0.00	9,621.30
CAT ISLAND		0.00	0.00	0.00	0.00	13.40	2,341.51	2,312,779.00	0.00	2,354.91
CATAHOULA		0.00	0.00	0.00	0.00	0.00	14,909.61	2,191,497.25	0.00	14,909.61
D'ARBONNE		C.00	0.00	17,419.63	0.00	0.00	0.00	0.00	0.00	17,419.63
DELTA		1,407.65	E 2,892.30	10,036.42	0.00	0.00	34,462.73	253, 324. 17	0.00	48,799.10
FSA INTEREST LA	** *	0.00	0.00	8,445.51	0.00	0.00	0.00	0.00	5,580.44	14,025.95
GRAND COTE		0.00	0.00	0.00	0.00	0.00	5,997.00	1,776,000.00	80.00	6,077.00
HANDY BRAKE		0.00	0.00	465.70	0.00	0.00	0.00	0.00	35.00	500.70
LACASSINE		0.00	0.00	22,991.51	0.00	0.00	10,734.75	1,558,256.43	652,51	34,378.77
LAKE OPHELIA		0.00	0.00	13.70	0.00	0.00	17,341.46	7,370,080.00	200.00	17,555.16
MANDALAY		0.00	0.00	0.00	0.00	4,416.00	0.00	0.00	203.00	4,619.00
RED RIVER		0.00	0.00	0.00	0.00	0.00	1,377.14	1,000,000.00	2,480.00	3,857.14
SABINE		0.00	0.00	138,870.15	0.00	0.00	566.66	14,000.51	1,280.00	140,716.81
SHELL KEYS		8.00	0.00	0.00	0.00	0.00	0.00	0.00	0.00	8.00
TENSAS RIVER		0.00	0.00	53, 174, 58	0.00	526.85	12,498.57	9,356,010.00	195.17	66,395.17
UPPER QUACHITA		0.00	0.00	0.00	0.00	0.00	42,594.98	20,596,936.00	3,265.83	45,860.81
STATE TOTAL	23	10,462.65	2,892.30	251,417.20	0.00	16,577.79	247,651.05	109,760,627.21	16,353.95	545,354.94
MAINE ARDOSTOOK		0.00	0.00	4,458.50	0.00	0.00	196.57	62,120.00	0.00	4,655.07
CROSS ISLAND	l	0.00	0.00	0.00	0.00	1,538.40	164.70	0.00	0.00	1,703.10
FRANKLIN ISLAND		0.00	0.00	11.94	0.00	0.00	0.00	0.00	0.00	11.94
FSA INTEREST ME	** *	0.00	0.00	394.08	0.00	0.00	0.00	0.00	228.00	622.08
LAKE UMBAGOG	(36)*	0.00	0.00	0.00	0.00	24.32	4,341.55	3,736,420.00	0.00	4,365.87
MOOSEHORN	1	0.00	0.00	6,490.33	0.00	332.84	20,776.96	5,032,399.19	80.32	27,680.45

- F				AGENCY	DEVISE		ASED	AGREEMENT	TOTAL ACRES
	SOLE OR PRIMARY	SECONDARY	SOLE OR PRIMARY	SECONDARY	OR GIFT	ACRES	COST (\$)	OR LEASE	ALKES
	0.00	0.00	106.42	0.00	1,650.02	3,625.46	5,005,445.00	274.96	5,656.86
	0.00	0.00	10.00	0.00	0.00	0.00	0.00	0.00	10.00
	0.00	0.00	0.00	0.00	581.11	4,356.03	14,782,906.75	150.54	5,087.68
	0.00	0.00	65.00	0.00	0.00	0.00	0.00	0.00	65.00
	0.00	0.00	0.00	0.00	126.30	10,064.00	2,249,950.00	0.00	10,190.30
9	0.00	0.00	11,536.27	0.00	4,252.99	43,525.27	30,869,240.94	733.82	60,048.35
	0.00	0.00	0.00	0.00	1,370.73	23,619.14	11,831,764.01	0.00	24,989.87
16)*	0.00	0.00	0.00	0.00	0.00	417.81	13,780.42	0.00	417.81
	0.00	0.00	0.00	0.00	0.00	2,286.27	1,606,145.09	0.00	2,286.27
** *									67.94
16)									4,423.43
							-		12,841.20
			-						3.79
	· · ·								,
5	0.00	0.00	11,855.89	0.00	3,940.59	29,165.62	14,823,503.23	68.21	45,030.31
	0.00	0.00	2,229.20	0.00	0.00	0.00	0.00	0.00	2,229.20
				0.00	284.53	3,399,73		27.33	3,711.59
									341.65
									198.11
	1								2,701.85
							· · · · ·		24.00
									628.00
		1							1,677.02
									4,652.51
(2)*									185.69
	0.00	0.00	22.00	0.00	0.00	0.00	0.00	0.00	22.00
10	0.00	0.00	4,454.53	0.00	295.62	11,539.89	17,820,348.74	81.58	16,371.62
							· · · · · · · · · · · · · · · · · · ·		
	304.47	0.00	0.00	0.00	21.15	0.00	0.00	0.00	325.62
** *	0.00	0.00	94.00	0.00	0.00	0.00	0.00	0.00	94.00
	0.00	0.00	0.00	0.00	0.00	695.00	197,000.00	0.00	695.00
	22.50	0.00	124.35	0.00	0.00	0.00	0.00	0.00	146.85
	0.00	0.00	0.00	0.00	0.00	6,684.46	3,526,886.40	0.00	6,684.46
	11.94	CG 121.70	229.70	0.00	234.05	0.00	0.00	0,00	597.39
	2,660.60	0.00	7,058.59	0.00	0.00	85,525.62	177, 178.95	0.00	95,244.81
	0.00	0.00	0.00	0.00	52.21	8,960.54	2,470,375.67	350.00	9,362.75
7	2,999.51	121.70	7,506.64	0.00	307.41	101,865.62	6,371,441.02	350.00	113,150.88
	6.00	0.00	60,091.88	0.00	0.00	954.30	40,226.04	448.75	61,500.93
	0.00	0.00			0.00	725.50	639,200.00	0.00	11,520.13
	0.00	0.00	0.00	0.00	20.00	1,667.50	1,155,965.00	0.00	1,687.50
** *	0.00	0.00	1,783.80	0.00	0.00	0.00	0.00	0.00	1,783.80
	0.00	0.00	0.00	0.00	0.00	3,120.45	1,787,872.00	73,40	3,193.85
	.60	0.00	0.00	0.00	0.00	0.00	0.00	0.00	.60
	0.00	0.00	364.98	0.00	1,268.51	7,347.20	19,912,153.63	1,703.44	10,684.13
(19)*	0.00	0.00	0.00	0.00	0.00	353.40	150,195.00	306.31	659.71
	0.00	0.00	9,831.57	0.00	0.00	6,640.71	265,329.77	0.00	16,472.26
	0.00	0.00	0.00	0.00	2,070.00	0.00	0.00	0.00	2,070.00
					0.00			0.00	29,607.44
								-	35,191.38
	((16)* ** * (16) 5 (42)* 10 10 *** *	0.00 0.00 0.00 0.00 0.00 9 0.00 9 0.00 4 0.00 16)* 0.00 16)* 0.00 10 0.00 10 304.47 0.00 10 304.47 0.00 10 304.47 0.00 10 304.47 0.00 10 0.00 11.94 2,660.60 0.00 1.194 2,660.60 0.00 0.00 0.00 0.00 0.00 0.00 0.00 0.00 0.00 0.00 0.00 0.00 0.00 0.00 <td>0.0000.0000.001<tr< td=""><td>0.00 0.00 106.42 0.00 0.00 0.00 0.00 0.00 0.00 0.00 0.00 0.00 0.00 0.00 0.00 9 0.00 0.00 0.00 10.1 0.00 0.00 0.00 11,536.27 0.00 0.00 0.00 10.00 0.00 0.00 0.00 11,536.27 0.00 0.00 0.00 0.00 0.00 0.00 0.00 11,535.27 0.00 0.00 0.00 0.00 0.00 0.00 0.00 11,855.10 0.00 0.00 0.00 0.00 0.00 0.00 0.00 0.00 0.00 0.00 0.00 0.00 0.00 0.00 0.00 0.00 0.00 0.00 0.00 11,855.10 0.00 0.00 0.00 0.00 0.00 0.00 0.00</td><td>0.00 0.00 106.42 0.00 0.00 0.00 0.00 0.00 0.00 0.00 0.00 0.00 0.00 0.00 0.00 0.00 0.00 0.00 0.00 0.00 0.00 0.00 0.00 0.00 10.00 0.00 0.00 0.00 10.00 0.00 0.00 0.00 11,556.27 0.00 0.00 0.00 16.4 0.00 0.00 0.00 0.00 16.5 0.00 0.00 0.00 0.00 16.6 0.00 0.00 0.00 0.00 16.5 0.00 0.00 0.00 0.00 16.0 0.00 0.00 0.00 0.00 16.0 0.00 0.00 0.00 0.00 16.0 0.00 0.00 0.00 0.00 16.0 0.00 0.00 0.00 0.00 0.00 <</td><td>0.00 0.00 106.42 0.00 1,650.02 0.00 0.00 10.00 0.00 0.00 0.00 0.00 0.00 0.00 0.00 0.00 0.00 0.00 0.00 0.00 9 0.00 0.00 0.00 11,556.27 0.00 4,252.99 16)* 0.00 0.00 0.00 0.00 0.00 0.00 16)* 0.00 0.00 0.00 0.00 0.00 0.00 16)* 0.00 0.00 0.00 0.00 0.00 0.00 16)* 0.00 0.00 0.00 0.00 0.00 0.00 16)* 0.00 0.00 11,555.89 0.00 0.00 0.00 1000 0.00 0.00 0.00 0.00 0.00 0.00 0.00 0.00 0.00 0.00 0.00 0.00 0.00 1000 0.00 11,555.89 0.00 0.00</td><td>No.00 No.00 <th< td=""><td>0.00 0.00 106.42 0.00 1,60.02 3,65.46 5,05,46.03 0.00 0.00 0.00 0.00 0.00 0.00 4,00.0</td><td>0.00 0.00 106.42 0.00 1,60.02 3,665.46 5,005,46.00 27.4 % 0.00 0.00 0.00 0.00 0.00 0.00 0.00 0.00 0.00 0.00 0.00 0.00 0.00 0.00 0.00 0.00 0.00 0.00 0.00 0.00 1.50 0.064.00 2,297.00 16* 0.00 0.00 0.00 0.00 1,507.75 25,697.41 11,817.42 0.00 0.00 0.00 0.00 0.00 0.00 1,507.75 25,697.41 11,817.42 0.00 0.00</td></th<></td></tr<></td>	0.0000.0000.001 <tr< td=""><td>0.00 0.00 106.42 0.00 0.00 0.00 0.00 0.00 0.00 0.00 0.00 0.00 0.00 0.00 0.00 9 0.00 0.00 0.00 10.1 0.00 0.00 0.00 11,536.27 0.00 0.00 0.00 10.00 0.00 0.00 0.00 11,536.27 0.00 0.00 0.00 0.00 0.00 0.00 0.00 11,535.27 0.00 0.00 0.00 0.00 0.00 0.00 0.00 11,855.10 0.00 0.00 0.00 0.00 0.00 0.00 0.00 0.00 0.00 0.00 0.00 0.00 0.00 0.00 0.00 0.00 0.00 0.00 0.00 11,855.10 0.00 0.00 0.00 0.00 0.00 0.00 0.00</td><td>0.00 0.00 106.42 0.00 0.00 0.00 0.00 0.00 0.00 0.00 0.00 0.00 0.00 0.00 0.00 0.00 0.00 0.00 0.00 0.00 0.00 0.00 0.00 0.00 10.00 0.00 0.00 0.00 10.00 0.00 0.00 0.00 11,556.27 0.00 0.00 0.00 16.4 0.00 0.00 0.00 0.00 16.5 0.00 0.00 0.00 0.00 16.6 0.00 0.00 0.00 0.00 16.5 0.00 0.00 0.00 0.00 16.0 0.00 0.00 0.00 0.00 16.0 0.00 0.00 0.00 0.00 16.0 0.00 0.00 0.00 0.00 16.0 0.00 0.00 0.00 0.00 0.00 <</td><td>0.00 0.00 106.42 0.00 1,650.02 0.00 0.00 10.00 0.00 0.00 0.00 0.00 0.00 0.00 0.00 0.00 0.00 0.00 0.00 0.00 9 0.00 0.00 0.00 11,556.27 0.00 4,252.99 16)* 0.00 0.00 0.00 0.00 0.00 0.00 16)* 0.00 0.00 0.00 0.00 0.00 0.00 16)* 0.00 0.00 0.00 0.00 0.00 0.00 16)* 0.00 0.00 0.00 0.00 0.00 0.00 16)* 0.00 0.00 11,555.89 0.00 0.00 0.00 1000 0.00 0.00 0.00 0.00 0.00 0.00 0.00 0.00 0.00 0.00 0.00 0.00 0.00 1000 0.00 11,555.89 0.00 0.00</td><td>No.00 No.00 <th< td=""><td>0.00 0.00 106.42 0.00 1,60.02 3,65.46 5,05,46.03 0.00 0.00 0.00 0.00 0.00 0.00 4,00.0</td><td>0.00 0.00 106.42 0.00 1,60.02 3,665.46 5,005,46.00 27.4 % 0.00 0.00 0.00 0.00 0.00 0.00 0.00 0.00 0.00 0.00 0.00 0.00 0.00 0.00 0.00 0.00 0.00 0.00 0.00 0.00 1.50 0.064.00 2,297.00 16* 0.00 0.00 0.00 0.00 1,507.75 25,697.41 11,817.42 0.00 0.00 0.00 0.00 0.00 0.00 1,507.75 25,697.41 11,817.42 0.00 0.00</td></th<></td></tr<>	0.00 0.00 106.42 0.00 0.00 0.00 0.00 0.00 0.00 0.00 0.00 0.00 0.00 0.00 0.00 9 0.00 0.00 0.00 10.1 0.00 0.00 0.00 11,536.27 0.00 0.00 0.00 10.00 0.00 0.00 0.00 11,536.27 0.00 0.00 0.00 0.00 0.00 0.00 0.00 11,535.27 0.00 0.00 0.00 0.00 0.00 0.00 0.00 11,855.10 0.00 0.00 0.00 0.00 0.00 0.00 0.00 0.00 0.00 0.00 0.00 0.00 0.00 0.00 0.00 0.00 0.00 0.00 0.00 11,855.10 0.00 0.00 0.00 0.00 0.00 0.00 0.00	0.00 0.00 106.42 0.00 0.00 0.00 0.00 0.00 0.00 0.00 0.00 0.00 0.00 0.00 0.00 0.00 0.00 0.00 0.00 0.00 0.00 0.00 0.00 0.00 10.00 0.00 0.00 0.00 10.00 0.00 0.00 0.00 11,556.27 0.00 0.00 0.00 16.4 0.00 0.00 0.00 0.00 16.5 0.00 0.00 0.00 0.00 16.6 0.00 0.00 0.00 0.00 16.5 0.00 0.00 0.00 0.00 16.0 0.00 0.00 0.00 0.00 16.0 0.00 0.00 0.00 0.00 16.0 0.00 0.00 0.00 0.00 16.0 0.00 0.00 0.00 0.00 0.00 <	0.00 0.00 106.42 0.00 1,650.02 0.00 0.00 10.00 0.00 0.00 0.00 0.00 0.00 0.00 0.00 0.00 0.00 0.00 0.00 0.00 9 0.00 0.00 0.00 11,556.27 0.00 4,252.99 16)* 0.00 0.00 0.00 0.00 0.00 0.00 16)* 0.00 0.00 0.00 0.00 0.00 0.00 16)* 0.00 0.00 0.00 0.00 0.00 0.00 16)* 0.00 0.00 0.00 0.00 0.00 0.00 16)* 0.00 0.00 11,555.89 0.00 0.00 0.00 1000 0.00 0.00 0.00 0.00 0.00 0.00 0.00 0.00 0.00 0.00 0.00 0.00 0.00 1000 0.00 11,555.89 0.00 0.00	No.00 No.00 <th< td=""><td>0.00 0.00 106.42 0.00 1,60.02 3,65.46 5,05,46.03 0.00 0.00 0.00 0.00 0.00 0.00 4,00.0</td><td>0.00 0.00 106.42 0.00 1,60.02 3,665.46 5,005,46.00 27.4 % 0.00 0.00 0.00 0.00 0.00 0.00 0.00 0.00 0.00 0.00 0.00 0.00 0.00 0.00 0.00 0.00 0.00 0.00 0.00 0.00 1.50 0.064.00 2,297.00 16* 0.00 0.00 0.00 0.00 1,507.75 25,697.41 11,817.42 0.00 0.00 0.00 0.00 0.00 0.00 1,507.75 25,697.41 11,817.42 0.00 0.00</td></th<>	0.00 0.00 106.42 0.00 1,60.02 3,65.46 5,05,46.03 0.00 0.00 0.00 0.00 0.00 0.00 4,00.0	0.00 0.00 106.42 0.00 1,60.02 3,665.46 5,005,46.00 27.4 % 0.00 0.00 0.00 0.00 0.00 0.00 0.00 0.00 0.00 0.00 0.00 0.00 0.00 0.00 0.00 0.00 0.00 0.00 0.00 0.00 1.50 0.064.00 2,297.00 16* 0.00 0.00 0.00 0.00 1,507.75 25,697.41 11,817.42 0.00 0.00 0.00 0.00 0.00 0.00 1,507.75 25,697.41 11,817.42 0.00 0.00

		RESERVE	d From Domain) by other . Agency	DEVISE OR	PURCH	ASED	AGREEMENT	TOTAL ACRES
STATE AND UNIT		SOLE OR PRIMARY	SECONDARY	SOLE OR PRIMARY	SECONDARY	GIFT	ACRES	COST (\$)	OR LEASE	AURES
IINNESOTA UPPER MISSISSIPPI RIVER	(18)*	241.58	0.00	0.00	e 15,420.77	140.92	17,772.56	385,404.80	92.97	33,668.8
STATE TOTAL	10	288.18	0.00	82,612.66	15,674.97	3,499.43	103,340.44	28,221,847.22	2,624.87	208,040.5
ISSISSIPPI BOGUE CHITTO	(28)*	0.00	0.00	0.00	0.00	0.00	6,949.08	6,695,784.00	0.00	6,949.0
COLDWATER RIVER	(2.5)	0.00	0.00	94.26	0.00	0.00	2,374.10	1,430,450.00	0.00	2,468.3
DAHOMEY		0.00	0.00	0.00	0.00	162.00	8,744.80	4,900,000.00	260.00	9,166.8
FSA INTEREST MS	** *	0.00	0.00	21,755.38	0.00	0.00	0.00	0.00	6,940.71	28,696.0
GRAND BAY	(5) *	0.00	0.00	0.00	0.00	4,456.63	2,656.53	2,228,383.00	0.00	7,113.
HILLSIDE		0.00	0.00	15,383.13	0.00	22.74	3,645.52	2,879,100.00	0.00	19,051.
MATHEWS BRAKE		0.00	0.00	0.00	0.00	0.00	2,418.74	1,691,446.00	0.00	2,418.
MISSISSIPPI SANDHILL CR	ANF	0.00	0.00	0.00	0.00	20.15	18,016.50	21,115,501.00	1,679.28	19,715.
MORGAN BRAKE	U.L.	0.00	0.00	0.00	0.00	131.83	7,241.28	4,517,482.20	0.00	7,373.
NOXUBEE		40.08	0.00	35,343.85	0.00	80.00	11,585.26	145,413.05	0.00	47,049.
PANTHER SWAMP		0.00	0.00	0.00	E 7,070.45	0.00	27,559.89	15,015,723.00	641.51	35,271.
ST. CATHERINE CREEK		0.00	0.00	0.00	0.00	0.00	24,429.29	12,925,167.00	502.10	24,931.
TALLAHATCHIE		0.00	0.00	0.00	0.00	0.00	2,207.00	1,171,000.00	470.00	2,677.
YAZOO		0.00	0.00	0.00	0.00	0.00	13,022.98	2,760,803.78	0.00	13,022.
STATE TOTAL	11	40.08	0.00	72,576.62	7,070.45	4,873.35	130,850.97	77,476,253.03	10,493.60	225,905.
ISSOURI										
BIG MUDDY		0.00	0.00	442.00	A 1,300.00	0.00	6,403.21	2,267,403.00	1.68	8,146.
CLARENCE CANNON		0.00	0.00	0.00	0.00	0.00	3,749.98	1,175,364.25	0.00	3,749.
FSA INTEREST MO	** *	0.00	0.00	1,673.06	0.00	0.00	0.00	0.00	111.62	1,784.
GREAT RIVER	(11)*	0.00	0.00	0.00	0.00	0.00	2,107.93	999,500.00	0.00	2,107.
MIDDLE MISSISSIPPI RIVE	R (11)*	0.00	0.00	0.00	0.00	0.00	1,704.17	1,914,805.00	0.00	1,704.
MINGO		0.00	0.00	0.00	0.00	0.00	21,676.06	317,365.82	69.80	21,745.
DZARK CAVEFISH		0.00	0.00	0.00	0.00	0.00	41.80	132,000.00	0.00	41.
PILOT KNOB		0.00	0.00	0.00	0.00	90.00 0.00	0.00	0.00	0.00	90.
SQUAW CREEK		0.00	0.00	3,049.10	0.00	0.00	4,300.96	573,149.19 355,194.19	64.83 0.00	7,414.
swan lake Two rivers	(11)*	0.00	0.00	5,923.42 0.00	E 232.00	0.00	5,569.55 0.00	0.00	0.00	11,492. 232.
STATE TOTAL	7	0.00	0.00	11,087.58	1,532.00	90.00	45,553.66	7,734,781.45	247.93	58,511.
ONTANA										
BENTON LAKE		12,234.92	0.00	0.00	0.00	0.00	147.64	5,315.00	76.88	12,459.
BLACK COULEE		640.00	0.00	0.00	0.00	0.00	0.00	0.00	668.88	1,308.
BLACKFOOT VALLEY		0.00	0.00	0.00	0.00	0.00	0.00	0.00	8,164.36	8,164.
BOWDOIN		14,7%.58	0.00	640.00	0.00	0.00	0.00	0.00	115.39	15,551.
CHARLES M. RUSSELL		358, 196.42		8,574.02	E 147,399.11	55.37	10,875.87	2,626,780.00	6,346.50	912,348.
CREEDMAN COULEE		80.00	0.00	0.00	0.00	0.00	0.00	0.00	2,648.00	2,728.
FSA INTEREST MT	** *	0.00	0.00	270.62	0.00	0.00	0.00	0.00	240.00	510.
HAILSTONE			GS 160.00	0.00	0.00	0.00	0.00	0.00	760.00	920.
HALFBREED LAKE		0.00	0.00	0.00	0.00	0.00	3,279.02	291,000.00	1,039.22	4,318
HEWITT LAKE			GS 400.00	320.49	0.00	0.00	0.00	0.00	640.43	1,360.
LAKE MASON		17.59	0.00	6,981.65	0.00	0.00	4,256.60	18,500.00	5,558.68	16,814.
LAKE THIBADEAU		19.42	0.00	0.00	0.00	0.00	0.00	. 0.00	3,849.06	3,868.
LAMESTEER		0.00	0.00	0.00	0.00	0.00	0.00	0.00	800.00	800.
LEE METCALF		0.00	0.00	0.00	0.00	0.00	2,792.52	868,080.00	0.00	2,792
LOST TRAIL		0.00	0.00	0.00	0.00	3,112.00	4,693.20	1,728,205.00	1,029.04	8,834
MEDICINE LAKE		1,520.99	0.00	27,419.81	0.00	3.64	2,513.26	25,460.00	26.31	31,484
NATIONAL BISON RANGE		0,00	0.00	18,479.50	0.00	0.00	320.34	477,200.00	0.00	18,799
NINE-PIPE		0.00	0.00	0.00	0.00	· 0.00	0.00	0.00	4,027.68	4,027
PABLO		0.00	0.00	0.00	0.00	0.00	0.00	0.00	2,541.95	2,541

PTATE AND 1819		RESERVE		ACQUIRED FEDERAL	by other Agency	DEVISE OR	PURCH	ASED	AGREEMENT	TOTAL
STATE AND UNIT		SOLE OR PRIMARY	SECONDARY	SOLE OR PRIMARY	SECONDARY	GIFT	ACRES	CDST (\$)	OR LEASE	ACK.23
MONTANA		0.040.74	r 50(70	20 (07 17	0.00	7/0 00	E 0/1 E/	2,658,859.00	6 1/6 70	51,744.41
RED ROCK LAKES		9,218.31	F 594.28	29,483.58	0.00	340.00	5,961.54		6,146.70	
SWAN RIVER		0.00	0.00	0.00	0.00	0.00	1,568.81	901,645.00	0.00	1,568.81
ul, Bend			E 6,897.46	1,299.79	E 7,925.90	0.00	9,688.19	577,280.00	560.00	56,049.56
WAR HORSE		0.00	0.00	3,192.24	0.00	0.00	0.00	0.00	0.00	3, 192. 24
STATE TOTAL	22	426,402.45	388,952.77	96,661.70	155,325.01	3,511.01	46,096.99	10,178,324.00	45,239.08	1,162,189.01
Nebraska Boyer Chute		0.00	0.00	0.00	0.00	1,953.85	1,346.42	3,486,960.92	0.00	3,300.27
CRESCENT LAKE		265.87	0.00	240.00	0.00	0.00	45,457.99	323,115.00	31.49	45,995.35
DESOTO	(19)*	0.00	0.00	0.00	0.00	0.00	4,324.20	761,275.20	0.00	4,324.20
FORT NIOBRARA		14,778.12	0.00	2,383.91	0.00	8.05	1,962.45	34,309.32	0.00	19, 132. 53
FSA INTEREST NE	** *	0.00	0.00	683.70	0.00	0.00	0.00	0.00	1,409.02	2,092.72
		0.00	0.00	0.00	0.00	2,400.00	0.00	0.00	0.00	2,400.00
JOHN W. & LOUISE SEIER	(20)+			0.00	0.00	2,400.00	0.00	0.00	0.00	2,400.00
KARL E. MUNOT	(20)*	0.00	0.00							
NORTH PLATTE			R 2,684.81	0.00	0.00	0.00	45.53	27,500.00	0.00	3,473.23
VALENTINE		0.00	0.00	65,114.00	0.00	0.00	6,599.84	78,572.00	1,324.25	73,038.09
STATE TOTAL	6	15,786.88	2,684.81	68,421.61	0.00	4,381.29	59,736.43	4,711,732.44	2,764.76	153,775.78
NEVADA ANAHO ISLAND		247.73	0.00	0.00	0,00	0.00	0.00	0.00	0.00	247.73
		0.00	0.00	0.00	0.00	0.00	13,359.34	6,462,600.00	382.00	13,741.34
ASH MEADOWS							760.00	592,800.00	0.00	1,588,818.55
DESERT		1,588,055.10	0.00	0.00	0.00	3.45				
FALLON			R 17,901.94	0.00	0.00	0.00	0.00	0.00	0.00	17,901.94
MOAPA VALLEY		0.00	0.00	0.00	0.00	0.00	104.26	2,060,000.00	0.00	104.26
PAHRANAGAT		1,466.39	0.00	0.00	0.00	0.00	3,915.60	500,000.00	.75	5,382.74
RUBY LAKE		7,565.53	LM 120.00	0.00	0.00	0.00	31,600.57	208,437.25	0.00	39,286.10
SHELDON	(4)	544,276.82	LM 80.00	0.00	0.00	2,535.66	25,983.67	582,502.00	0.00	572,876.15
STILLWATER		76,799.00	D.00	0.00	0.00	0.00	10,069.53	12,557,539.00	26.41	86,894.94
STATE TOTAL	9	2,218,410.57	18,101.94	0.00	0.00	2,539.11	85,792.97	22,963,878.25	409.16	2,325,253.75
NEW HAMPSHIRE GREAT BAY		0.00	0.00	1,054.00	0.00	0.00	0.00	0.00	28.90	1,082.90
JOHN HAY		0.00	0.00	0.00	0.00	164.60	0.00	0.00	.30	164.90
LAKE UMBAGOG	(37)	0.00	0.00	0.00	0.00	0.00	12,177.96	9,840,871.00	6.01	12,183.97
	(43)*	0.00	0.00	0.00	0.00	0.00	670.82	354, 192. 96	0.00	670.82
SILVIO D. CONTE WAPACK	(4,37**	0.00	0.00	0.00	0.00	1,672.00	0.00	0.00	0.00	1,672.00
STATE TOTAL	4	0.00	0.00	1,054.00	0.00	1,836.60	12,848.78	10,195,063.96	35.21	15,774.59
NBW JERSEY										
CAPE MAY		0.00	0.00	0.00	0.00	0.00	10,419.58	24, 116, 335. 22	490.80	10,910.38
EDWIN B. FORSYTHE		0.00	0.00	0.00	0.00	1,153.59	41,624.51	42,585,501.83	2,413.03	45, 191. 13
GREAT SWAMP		0.00	0.00	0.00	0.00	2,872.20	4,657.23	16,228,308.05	1.52	7,530.95
SUPAWINA MEADOWS		0.00	0.00	6.86	c 1.96	0.00	2,885.93	1,297,644.00	0.00	2,894.75
WALLKILL RIVER	(39)*	0.00	0.00	0.00	0.00	0.00	4,669.61	19,986,355.00	0.00	4,669.61
STATE TOTAL	4	0.00	0.00	6.86	1.%	4,025.79	64,256.86	104,214,144.10	2,905.35	71,196.82
NEW MEXICO										
BITTER LAKE		12,395.71	0.00	0.00	0.00	0.00	12,212.93	843,804.00	0.00	24,608.64
BOSQUE DEL APACHE		140.00	0.00	0.00	0.00	0.00	56,850.31	125,311.00	200.79	57,191.10
GRULLA	(12)	3,230.55	0.00	0.00	0.00	0.00	0.00	0.00	0.00	3,230.55
LAS VEGAS		0.00	0.00	0.00	. 0.00	0.00	8,672.08	2,121,150.00	0.00	8,672.08
MAXWELL		Ú.00	0.00	0.00	R 438.52	0.00	2,791.69	423,370.79	468.38	3,698.59
SAN ANDRES		0.00	LM 57,215.48	0.00	0.00	0.00	0.00	0.00	0.00	57,215.48
SEVILLETA		0.00	0.00	0.00	0.00	220,200.00	9,411.07	1,545,765.00	62.50	229,673.57
STATE TOTAL	7	15,766.26	57,215.48	0.00	438.52	220,200.00	89,938.08	5,059,400.79	731.67	384,290.01
SIAL TOTAL	'		1	L	L		L		l	1

	RESERVE) by other . Agency	DEVISE	PURCH	ASED	AGREEMENT	TOTAL
STATE AND UNIT	SOLE OR PRIMARY	SECONDARY	SOLE OR PRIMARY	SECONDARY	OR GIFT	ACRES	COST (\$)	EASEMENT OR LEASE	ACRES
NEW YORK									
AMAGANSETT	0.00	0.00	35.84	0.00	0.00	0.00	0.00	0.00	35.84
CONSCIENCE POINT	0.00	0,00	0.00	0.00	60.40	0.00	0.00	0.00	60.40
ELIZABETH A. MORTON	0.00	0.00	0.00	0.00	187.19	0.00	0.00	0.00	187.19
FSA INTEREST NY ** *	0.00	0.00	1,178.45	0.00	0.00	0.00	0.00	1,535.65	2,714.10
IROQUOIS	0.00	0.00	0.00	0.00	0.00	10,824.61	1,281,819.86	3.45	10,828.06
MONTEZUMA	0.00	0.00	0.00	0.00	12.31	8,036.88	2,449,050.01	407.85	8,457.04
OYSTER BAY	0.00	0.00	0.00	0.00	3,204.08	0.00	0.00	0.00	3,204.08
SEATUCK	0.00	0.00	0.00	0.00	209.23	0.00	0.00	0.00	209.23
SHAWANGUNK GRASSLANDS	0.00	0.00	566.53	0.00	0.00	0.00	0.00	0.00	566.53
TARGET ROCK	0.00	0.00	0.00	0.00	80.09	0.00	0.00	0.00	80.09
WALLKILL RIVER (40)	0.00	0.00	0.00	0.00	0.00	147.09	236,960.00	0.00	147.09
WERTHEIM	0.00	0.00	25.95	0.00	1,870.74	672.67	6,377,489.80	0.00	2,569.36
STATE TOTAL 11	0.00	0.00	1,806.77	0.00	5,624.04	19,681.25	10,345,319.67	1,946.95	29,059.01
NORTH CAROLINA									
ALLIGATOR RIVER	0.00	0.00	0.00	0.00	125,359.00	26,836.37	5,657,267.00	0.00	152, 195.37
CEDAR ISLAND	0.00	0.00	31.40	0.00	1,966.15	12,484.77	347, 171. 21	0.00	14,482.32
CURRITUCK	0.00	0.00	0.00	0.00	0.00	4,098.88	6,696,048.00	3,930.76	8,029.64
FSA INTEREST NC ** *	0.00	0.00	565.49	0.00	0.00	0.00	D,00	5,868.55	6,434.04
GREAT DISMAL SWAMP (16)	G.00	0.00	0.00	0.00	10,957.00	15, 152.70	5,682,554.47	0.00	26,109.70
MACKAY ISLAND (16)	0.00	0.00	0.00	0.00	841.88	6,421.46	1,046,906.95	.00	7,263.34
MATTAMUSKEET	0.00	0.00	49,925.05	0.00	0.00	252.04	1,285.35	3.09	50,180.18
PEA ISLAND	0.00	0.00	34.85	CG 11.38	0.00	5,787.97	40,401.86	0.00	5,834.20
PEE DEE	0.00	0.00	0.00	0.00	0.00	8,438.94	2,561,851.76	0.00	8,438.94
POCOSIN LAKES	0.00	0.00	0.00	0.00	97,718.29	12,350.35	1,682,157.99	37.90	110,106.54
ROANOKE RIVER	0.00	0.00	D.00	0.00	0.00	17,976.63	9,015,258.00	0.00	17,976.63
SWANQUARTER	0.00	0.00	0.00	0.00	910.33	15,500.76	61,000.93	0,00	16,411.09
STATE TOTAL 11	0.00	0.00	50,556.79	11.38	237,752.65	125,300.87	32,791,903.52	9,840.30	423,461.99
NORTH DAKOTA							н. 		
APPERT LAKE	0.00	0.00	0.00	0.00	0.00	0.00	0.00	907.75	907.75
ARDOCH	0.00	0.00	0.00	0.00	14.22	293.41	4,741.00	2,388.50	2,696.13
ARROWNOOD	4.28	0,00	11,248.72	0.00	3,34	2,097.51	46,906.58	2,589.01	15,942.86
AUDUBON	0.00	0.00	0.00	E 14,739.19	0.00	0.00	0.00	0.00	14,739.19
BONE HILL	0.00	0.00	0.00	0.00	0.00	0.00	0.00	640.00	640.00
BRUMBA	0.00	0.00	0.00	0.00	0,00	0.00	0.00	1,977.48	1,977.48
BUFFALO LAKE	23.80	0.00	0.00	0.00	0.00	0.00	0.00	1,539.92	1,563.72
CAMP LAKE	0.00	0.00	0.00	0.00	0.00	0.00	0.00	584.70	584.70
CANFIELD LAKE	0.00	0.00	0.00	0.00	0.00	3.10	100.00	310.13	313.23
CHASE LAKE	0.00	0.00	0.00	0.00	0.00	4,449.47	25,611.00	0.00	4,449.47
COTTONWOOD LAKE	0.00	0.00	0.00	0.00	0.00	0.00	0.00	1,013.47	1,013.47
DAKOTA LAKE	0.00	0.00	0.00	0.00	0.00	0.00	0.00	2,799.78	2,799.78
DAKOTA TALLGRASS PRAIRIE (20)	G.00	0.00	0.00	0.00	0.00	0.00	0.00	1,903.94	1,903.94
DES LACS	100.23	0.00	13,237.02	0.00	30.00	701.82	6,893.60	5,478.07	19,547.14
FLORENCE LAKE	0.00	0.00	0.00	0.00	0.00	1,468.40	31,485.00	419.80	1,888.20
FSA INTEREST ND ** *	0.00	0.00	0.00	0.00	0.00	0.00	0.00	6,591.40	6,591.40
HALF-WAY LAKE	0.00	0.00	0.00	0.00	0.00	0.00	0.00	160.00	160.00
HIDDENWOOD	0.00	0.00	0.00	0.00	0.00	0.00	0.00	568.35	568.35
HOBART LAKE	9.40	0.00	0.00	0.00	0.00	236.49	5,165.00	1,831.21	2,077.10
HUTCHINSON LAKE	0.00	0.00	0.00	0.00	0.00	0.00	0.00	478.90	478.90
J, CLARK SALYER	320.66	0.00	36,702.29	0.00	2.59	21,659.05	308,852.60	690.52	59,375.11
JOHNSON LAKE	0.00	0.00	0.00	0.00	4.49	0.00	0.00	2,003.42	2,007.91
KELLYS SLOUGH	680.00	0.00	0.00	0.00	0.00	0.00	0.00	589.50	1,269.50
LAKE ALICE	0.00	0.00	160.00	0.00	2.18	8,349.86	2,195,534.00	3,583.50	12,095.54
								1	

	RESERVE		ACQUIRED FEDERAL	BY OTHER AGENCY	DEVISE OR	PURCH	ASED ,	AGREEMENT EASEMENT	TOTAL ACRES
STATE AND UNIT	SOLE OR PRIMARY	SECONDARY	SOLE OR PRIMARY	SECONDARY	GIFT	ACRES	COST (\$)	OR LEASE	nun La
NORTH DAKOTA			0.00	0.00		0.00	0.00	7 090 44	7 119 01
LAKE GEORGE	29.20	0.00	0.00	0.00	0.00	0.00	0.00	3,089.61	3,118.81
LAKE ILO	0.00	0.00	0.00	0.00	10.71	3,186.50	116,422.98	835.91	4,033.12
LAKE NETTIE	0.00	0.00	0.00	0.00	0.00	2,420.60	148,245.00	634.30	3,054.90
LAKE OTIS	0.00	0.00	0,00	0.00	0.00	0.00	0.00	320.00	320.00
LAKE PATRICIA	0.00	0.00	0.00	0,00	0.00	0.00	0.00	800,23	800.23
LAKE ZAHL	40.00	0.00	0.00	0.00	0.00	3,178.98	53,275.00	604.21	3,823.19
LAMBS LAKE	0.00	0.00	0.00	0.00	0.00	0.00	0.00	1,206.67	1,206.67
LITTLE GOOSE	0.00	0.00	0.00	0.00	0.00	0.00	0.00	288.41	288.41
LONG LAKE	1,170.34	0.00	0.00	0.00	0.00	12,738.82	107,180.00	8,589.34	22,498.50
LORDS LAKE	0.00	0.00	0.00	0.00	0.00	0.00	0.00	1,915.29	1,915.29
LOST LAKE	0.00	0.00	0.00	0.00	0.00	0.00	0.00	960.21	960.21
LOSTWOOD	203.60	0.00	23,395.86	0.00	0.00	3,304.53	73,553.00	0.00	26,903.99
MAPLE RIVER	Ú.00	0.00	0.00	0.00	0.00	0.00	0.00	712.00	712.00
MCLEAN	0.00	0.00	0.00	0.00	0.00	344.00	12,516.00	416.00	760.00
NORTH DAKOTA	0.00	0.00	0.00	0.00	0.00	0.00	0.00	32,839.09	32,839.09
PLEASANT LAKE	0.00	0.00	0.00	0.00	0.00	0.00	0.00	897,80	897.80
PRETTY ROCK	0.00	0,00	0.00	0.00	0.00	0.00	0.00	800.00	800.00
RABB LAKE	0.00	0.00	0.00	0.00	0.00	0,00	0.00	260.80	260.80
ROCK LAKE	0.00	0.00	0.00	0.00	0.00	0.00	0.00	5,505.96	5,505.96
ROSE LAKE	0.00	0.00	0.00	0.00	0.00	0.00	0.00	836,30	836.30
SCHOOL SECTION LAKE	0.00	0.00	0.00	0.00	0.00	0.00	0.00	297.30	297.30
SHELL LAKE	0.00	0.00	0.00	0.00	0.00	785.20	38,902.00	1,124.90	1,910.10
SHEYENNE LAKE	0.00	0.00	0.00	0.00	0.00	0.00	0.00	797.30	797.30
SIBLEY LAKE	0.00	0.00	0.00	0.00	0.00	0.00	0.00	1,077.40	1,077.40
SILVER LAKE	0.00	0.00	0.00	0,00	0.00	0.00	0.00	3,347.64	3,347.64
SLADE	0.00	0.00	0.00	0.00	3,000.20	0.00	0.00	0.00	3,000.20
SNYDER LAKE	0.00	0.00	0.00	0.00	0.00	0.00	0.00	1,550.18	1,550.18
SPRINGWATER	0.00	0.00	0.00	0.00	0.00	0.00	0.00	640.00	640.00
STEJART LAKE	0.00	0.00	0.00	D.00	3.99	636.01	92,200.00	1,590.40	2,230.40
STONEY SLOUGH	0.00	0.00	0.00	0.00	0.00	0.00	0.00	880.00	880.00
STORM LAKE	0.00	0.00	0.00	0.00	0.00	1.70	161.00	684.20	685.90
STUMP LAKE	27.39	0.00	0.00	0.00	0.00	0.00	0.00	0.00	27.39
	1,673.85	0.00	0.00	0.00	0.00	0.00	0.00	1.29	1,675.14
SULLYS HILL			0.00	0.00	0.00	0.00	0.00	327,51	327.51
SUNBURST LAKE	0.00	0.00					460,124.00	1,505.49	8,363.62
TEWAUKON	1.48	0.00	0.00	0.00	0.00	6,856.65 0.00	460,124.00	440.00	440.00
TOMAHAWK	0.00	0.00	28,758.43				41,220.00	216.30	32,302.25
UPPER SOURIS	160.17	0.00		0.00	7.36	3,159.99 1,040.00		0.00	1,040.00
WHITE LAKE	0.00	0.00	0.00	0.00	0.00		28,800.00		
WILD RICE LAKE	0.00	0.00	0.00	0.00	0.00	0.00	0.00	778.80	778.80
WILLOW LAKE	0.00	0.00	0.00	0.00	.69	0.00	0.00	2,619.69	2,620.38
WINTERING RIVER	0.00	0.00	0.00	0.00	0.00	0.00	0.00	239.26	239.26
WOOD LAKE	0.00	0.00	0.00	0.00	0.00	0.00	0.00	280.00	280.00
STATE TOTAL 65	4,444.40	0.00	113,502.32	14,739.19	3,079.77	76,912.09	3,797,887.76	118,959.14	331,636.91
ohio Cedar Point	0.00	0.00	0.00	0.00	2,445.42	0.00	0.00	4.35	2,449.77
OTTAWA	0.00	0.00	0.00	0.00	0.00	5,754.14	3,931,593.55	590.85	6,344.99
WEST SISTER ISLAND	77.13	0.00	0.00	0.00	0.00	0.00	0.00	3.00	80.13
STATE TOTAL 3	77.13	0.00	0.00	0.00	2,445.42	5,754.14	3,931,593.55	598.20	8,874.89
oklahoma Deep Fork	0.00	0.00	0.00	0.00	0.00	8,386.51	2,032,300.00	0.00	8,386.51
LITTLE RIVER	0,00	0.00	0.00	0.00	0,00	13,600.04	10,701,445.31	0.00	13,600.04
OPTIMA	0.00	0.00	0.00	E 4,332.81	0.00	0.00	0.00	0.00	4,332.81
OPTIMA	0.00	0.00	0.00	E 4,332.81	0.00	0.00	0.00	0.00	4,332.8

		RESERVI PUBLIC) by other . Agency	DEVISE	PURCH	ASED	AGREEMENT EASEMENT	TOTAL
STATE AND UNIT		SOLE OR PRIMARY	SECONDARY	SOLE OR PRIMARY	SECONDARY	OR GIFT	ACRES	COST (\$)	OR LEASE	AURES
OKLAHOMA										
OZARK PLATEAU		0.00	0.00	255.00	0.00	420.00	2,558.04	587,165.00	403.53	3,636.57
SALT PLAINS		19,314.09	0.00	0.00	E 11,565.28	30.55	1,117.39	50,837.00	29.81	32,057.12
SEQUOYAH		0.00	0.00	0.00	E 20,800.00	0.00	0.00	0.00	0.00	20,800.00
TISHOMINGO		0.00	0.00	0.00	E 16,464.18	0.00	0.00	0.00	0.00	16,464.18
WASHITA		6.00	0.00	0.00	R 8,061.81	0.00	13.56	6,780.00	0.00	8,075.37
WICHITA MOUNTAINS		58,652.11	0.00	367.49	0.00	0.00	0.00	0.00	0.00	59,019.60
STATE TOTAL	9	77,966.20	0.00	622.49	61,224.08	450.55	25,675.54	13,378,527.31	433.34	166,372.20
DREGON ANKENY		0.00	0.00	0.00	0.00	0.00	2,796.33	893,600.00	0.00	2,7%.33
BANDON MARSH		0.00	0.00	0.00	0.00	0.00	714.47	1,443,000.00	1.70	716.17
BASKETT SLOUGH		0.00	0.00	0.00	0.00	0.00	2,492.33	941,985.00	0.00	2,492.33
BEAR VALLEY		0.00	0.00	0.00	0.00	0.00	4,198.08	3,298,024.00	2.18	4,200.26
CAPE MEARES		138.51	0.00	0.00	0.00	0.00	0.00	0.00	0.00	138.51
COLD SPRINGS		50.00	R 1,748.15	0.00	R 931.80	0.00	386.88	2,760.00	0.00	3,116.83
DEER FLAT	(21)*	162.44	0.00	0.00	0.00	0.00	0.00	0.00	0.00	162.44
FSA INTEREST OR	** *	0.00	0.00	269.00	0.00	0.00	0.00	0.00	338.05	607.05
HART MOUNTAIN		183,855.79	LM 1,951.76	837.95	0.00	606.16	82,671.92	2,814,274.58	0.00	269,923.58
JULIA BUTLER HANSEN	(26)	0.00	0.00	0.00	0.00	136.03	2,367.74	2,150,510.00	249.61	2,753.38
KLAMATH MARSH	(20)	0.00	0.00	0.00	0.00	0.00	40,884.98	11,921,907.00	0.00	40,884.98
LEWIS AND CLARK		0.00	0.00	4,530.14	0.00	247.08	2,850.63	469,250.00	4.00	7,631.85
LOWER KLAMATH	(2) *		0.00	0.00	0.00	67.50	0.00	407,2.0.00	0.00	6,618.13
	(2) ~	6,550.63	0.00	56,094.86	0.00	240.00	72,788.42	3,219,576.60	30.93	187,052.69
MALHEUR		57,898.48		-						
MCKAY CREEK		23.50	0.00	0.00	R 1,813.00	0.00	0.00	0.00	0.00	1,836.50
NESTUCCA BAY		0.00	0.00	30.70	0.00	0.00	619.94	1,524,403.00	0.00	650.64
OREGON ISLANDS	(45)	925.06	0.00	0.00	0.00	.41	151.82	2,580,000.00	2.32	1,079.61
SHELDON	(15)*	0.00	0.00	0.00	0.00	0.00	627.48	4,079.00	0.00	627.48
SILETZ BAY		00.U	0.00	0.00	0.00	39.84	415.70	1,632,400.00	57.22	512.76
THREE ARCH ROCKS		15.00	0.00	0.00	0.00	0.00	0.00	0.00	0.00	15.00
TUALATIN RIVER		0.00	0.00	0.00	0.00	42.50	1,153.70	8,277,358.12	2.20	1,198.40
UMATILLA	(26)	0.00	E 348.37	1,449.40	E 7,082.00	0,00	27.60	33,000.00	0.00	8,907.37
UPPER KLAMATH		10,655.31	0.00	0.00	0.00	0.00	4,310.85	123,476.00	0.00	14,966.16
WILLIAM L. FINLEY		0.00	0.00	0.00	0.00	0.00	5,665.96	2,480,800.00	7.15	5,673.11
STATE TOTAL	20	260,274.72	4,048.28	63,212.05	9,826.80	1,379.52	225,124.83	43,810,403.30	695.36	564,561.56
PENNSYLVANIA ERIE		0.00	0.00	0.00	0.00	0.00	8,777.21	1,595,755.64	0.00	8,777.21
JOHN HEINZ		0.00	0.00	87.26	0.00	243.14	662.77	8,146,763.80	0.00	993.17
OHIO RIVER ISLANDS	(34)*	0.00	0.00	0.00	0.00	0.00	55.20	82,500.00	0.00	55.20
STATE TOTAL	2	0.00	0.00	87.26	0.00	243.14	9,495.18	9,825,019.44	0.00	9,825.58
RHODE ISLAND										
BLOCK ISLAND		0.00	0.00	26.30	0.00	0.00	82.62	5,505,000.00	20.00	128.92
JOHN H. CHAFEE		0.00	0.00	0.00	0.00	41.39	290.81	5,390,900.00	0.00	332, 20
NINIGRET		0.00	0.00	398.66	0.00	0.00	299.61	3,588,000.00	.62	698.89
SACHUEST POINT		0.00	0.00	157.00	0.00	62.80	22.10	0.00	0.00	241.90
TRUSTOM POND		0.00	0.00	0.00	0.00	526.70	115.02	885,600.00	135.58	777.30
STATE TOTAL	5	0.00	0.00	581.96	0.00	630.89	810.16	15,369,500.00	156.20	2, 179. 21
SOUTH CAROLINA ACE BASIN		0.00	0.00	0.00	0.00	0.00	11,133.06	9,829,540.78	682.00	11,815.06
CAPE ROMAIN		ú.00	0.00	5,242.36	0.00	6,496.42	22,306.16	53,768.18	31,180.00	65,224.94
CAROLINA SANDHILLS		0.00	0.00	44,106.73	0.00	0.00	1,241.70	42,852.75	0.00	45,348.42
FSA INTEREST SC	** *	0.00	0.00	200.30	0.00	0.00	0.00	0.00	1,229.74	1,430.04
		0.00	0.00	0.00	0.00	1,324.70	0.00	0.00	2,728.00	4,052.70
PINCKNEY ISLAND		0.00	0.00	0.00	0.00	,,,,,,,,,,,,,,,,,,,,,,,,,,,,,,,,,,,,,,,	0,00	0.00	2,120.00	+,UJE.70

STATE AND UNIT		RESERVE PUBLIC) by other Agency	DEVISE OR	PURCH	ASED	AGREEMENT EASEMENT	TOTAL ACRES
SIATE AND UTT		SOLE OR PRIMARY	SECONDARY	SOLE OR PRIMARY	SECONDARY	GIFT	ACRES	COST (\$)	OR LEASE	
SOUTH CAROLINA					0.00	0.00	((47.50	540 OFT 17	0.070.00	411 / 107 - 20
SANTEE		0.00	0.00	0.00	0.00	0.00	4,413.28	569,953.57	8,070.00	12,483.28
	(1) *	0.00	0.00	5,634.88	0.00	37.10	9,176.17	1,555,935.54	24.30	14,872.45
TYBEE		0.00	0.00	0.00	E 100.00	0.00	0.00	0.00	0.00	100.00
WACCAMAW		0.00	0.00	0.00	0.00	870.50	6,497.52	7,750,449.00	1.12	7,369.14
STATE TOTAL	7	0.00	0.00	55, 184. 27	100.00	8,728.72	54,767.89	19,802,499.82	43,915.16	162,696.04
South Dakota Bear Butte		0.00	0.00	0.00	0.00	0.00	0.00	0.00	374.20	374.20
DAKOTA TALLGRASS PRAIRIE	(44)*	0.00	0.00	0.00	0.00	0.00	0.00	0.00	25,539.93	25,539.93
FSA INTEREST SD	** *	0.00	0.00	0.00	0.00	0.00	0.00	0.00	151.20	151.20
KARL E. MUNDT	(10)	0.00	0.00	0.00	0.00	738.82	0.00	0.00	305.00	1,043.82
LACREEK	1	0.00	0.00	6,807.47	0.00	223.11	9,379.75	788,491.00	445.00	16,855.33
LAKE ANDES		0.00	0.00	320.26	0.00	0.00	617.64	92,322.00	4,701.53	5,639.43
SAND LAKE	1	80.00	0.00	17,449.24	0.00	0.00	3,970.58	164,922.00	320.37	21,820.19
WAUBAY		0.00	0.00	3,965.92	0.00	0.00	683.77	23,838.00	90.53	4,740.22
								,		
STATE TOTAL	6	80.00	0.00	28,542.89	0.00	961.93	14,651.74	1,069,573.00	31,927.76	76,164.32
TENNESSEE										
CHICKASA		0.00	0.00	0.00	0.00	0.00	17,951.81	17,989,310.00	5,387.90	23,339.71
CROSS CREEKS		0.00	0.00	6,327.77	E 2,442.00	0.00	91,72	26,200.00	0.00	8,861.49
FSA INTEREST TN	** *	0.00	0.00	112.98	0.00	0.00	0.00	0.00	572.41	685.39
HATCHIE		0.00	0.00	0.00	0.00	0.00	11,556.10	1,862,329.25	0.00	11,556.10
LAKE ISOM		0.00	0,00	1,485.12	0.00	0.00	360.84	27,290.72	0.00	1,845.96
LOWER HATCHIE		0.00	0.00	0.00	0.00	8.26	8,955.15	11,374,126.00	1,872.96	10,836.37
REELFOOT	(22)*	0.00	0.00	0.00	0.00	0.00	563.43	279,531.78	7,847.31	8,410.74
TENNESSEE		D.DO	0.00	0.00	T 50,830.30	0.00	527.67	247,147.10	1.49	51,359.46
STATE TOTAL	6	0.00	0.00	7,925.87	53,272.30	8.26	40,006.72	31,805,934.85	15,682.07	116,895.22
Texas Anahuac		0.00	0.00	0.00	0.00	352.57	33,880.57	13,871,963.67	63.09	34,2%.23
ARANSAS		0.00	0.00	19,014.19	0.00	7,567.92	62,936.97	17,166,816.80	24,893.00	114,412.08
ATTWATER PRAIRIE CHICKEN		0.00	0.00	0.00	0.00	2,633.30	8,187.36	6,626,029.65	0.00	10,820.66
BALCONES CANYONLANDS		0.00	0.00	0.00	0.00	0.00	17,916.04	20,736,861.66	1,546.80	19,462.84
BIG BOGGY		0.00	0.00	0.00	0.00	0.00	4,216.29	2,457,398.19	309.88	4,526.17
BRAZORIA		0.00	0.00	0.00	0.00	25.00	44,220.20	14,664,988.26	168.68	44,413.88
BUFFALO LAKE		C.00	0.00	7,663.93	0.00	0.00	0.00	0.00	.23	7,664.16
CADDO LAKE		0.00	0.00	0.00		0.00	0.00	0.00	0.00	8,492.02
FSA INTEREST TX	** *	0.00	0.00	1,878.13	0.00	0.00	0.00	0.00	0.00	1,878.13
	(17)*	0.00	0,00	0,00	0.00	0.00	4.97	5,000.00	0.00	4.97
HAGERMAN		0.00	0.00		E 11,319.84	0.00	0.00	0.00	0.00	11,319.84
LAGUNA ATASCOSA		0.00	0,00	8,486.00	0.00	0.00	56,497.13	6,206,915.89	113.10	65,096.23
LITTLE SANDY		0.00	0.00	0,00	0.00	0.00	0.00	0,00	3,802.00	3,802.00
LOWER RID GRANDE VALLEY		0.00	0.00	46.18	0.00	1,640.41	59,996.62	61,014,028.32	22,930.00	84,613.21
MCFADDIN		0.00	0.00	0.00	0.00	0.00	48,431.82	10,219,300.00	7,748.88	56,180.70
MOODY		0.00	0.00	0.00	0.00	0.00	0.00	0.00	3,516.87	3,516.87
MULESHOE		0.00	0.00	3,654.30	0.00	0.00	2,154.80	25,740.00	0.00	5,809.10
SAN BERNARD		0.00	0.00	0.00	0.00	1,184.90	32,344.64	10,528,605.19	127.00	33,656.54
SANTA ANA		0.00	0.00	0.00	0.00	37.06	2,049.91	203,519.00	. 53	2,087.50
TEXAS POINT		0.00	0.00	0.00	0.00	0.00	8,952.02	1,719,000.00	0.00	8,952.02
TRINITY RIVER		0.00	0.00	0.00	0.00	0.00	12,920.08	7,410,570.00	0.00	12,920.08
STATE TOTAL	19	0.00	0.00	40,742.73	19,811.86	13,441.16	394,709.41	172,856,736.63	65,220.06	533,925.23
UTAH										
BEAR RIVER		43,442.89	0.00	0.00	0.00	4,272.21	25,883.64	2,888,119.47	46.64	73,645.38
COLORADO RIVER	(46)	0.00	0.00	0.00	0.00	0.00	0.00	0.00	553.00	553.00

STATE AND UNIT		RESERVE PUBLIC) by other . Agency	DEVISE	PURCH	IASED	AGREEMENT	TOTAL ACRES
STATE AND UNIT		SOLE OR PRIMARY	SECONDARY	SOLE OR PRIMARY	SECONDARY	GIFT	ACRES	COST (\$)	OR LEASE	AURES
UTAH							7 77 60	or 707 00		
FISH SPRINGS		14,217.42	0.00	0.00	0.00	0.00	3,774.82	93,325.00	0.00	17,992.24
FSA INTEREST UT	** *	0.00	0.00	0.00	0.00	0.00	0.00	0.00	280.84	280.84
OURAY		3,111.08	0.00	161.68	0.00	0.00	5,014.98	487,084.25	3,970.50	12,258.24
STATE TOTAL	4	60,771.39	0.00	161.68	0.00	4,272.21	34,673.44	3,468,528.72	4,850.98	104,729.70
VERMONT FSA INTEREST VT	** *	0.00	0.00	0.00	0.00	0.00	0.00	0.00	71.00	71.00
MISSISQUOI		0.00	0.00	0.00	0.00	264.50	6,256.98	291,134.27	0.00	6,521.48
SILVIO O. CONTE	(41)	0.00	0.00	0.00	0.00	81.86	26,452.25	6,888,433.10	0.00	26,534.11
STATE TOTAL	Z	0.00	0.00	0.00	0.00	346.36	32,709.23	7,179,567.37	71.00	33,126.59
						5 15 100	22,70712			55,120.5,
VIRGINIA BACK BAY		0.00	0.00	0.00	0.00	2.36	8,800.56	21,865,185.08	0.00	8,802.92
CHINCOTEAGUE	(23)	0.00	0.00	0.00	0.00	1,434.85	11,579.60	8,316,070.16	600.00	13,614.45
EASTERN SHORE OF VIRGINI	IA	0.00	0.00	175.33	0.00	70.35	872.32	3,882,443.00	5.27	1,123.27
FEATHERSTONE		0.00	0.00	0.00	0.00	161.92	163.90	486,800.00	0.00	325.82
FISHERMAN ISLAND	1	0.00	0.00	1,078.20	0.00	0.00	871.30	1,600,000.00	0.00	1,949.50
FSA INTEREST VA	** *	0.00	0.00	. 0.00	0.00	0.00	0.00	0.00	133.70	133.70
GREAT DISMAL SWAMP	(24)*	0.00	0.00	27.14	0.00	49,097.01	35,968.96	17,198,270.15	0.00	85,093.11
JAMES RIVER		0.00	0.00	0.00	0.00	0.00	4, 199. 58	6,966,072.00	0.00	4,199.50
MACKAY ISLAND	(24)*	0.00	0.00	0.00	0.00	0.00	874.40	26,855.75	0.00	874.40
MARTIN	(23)*	0.00	0.00	0.00	0.00	145.62	0.00	0.00	0.00	145.6
Mason Neck		0.00	0.00	0.00	0.00	0.00	1,487.72	7,235,359.50	789.06	2,276.78
NANSEMOND		0.00	0.00	422.99	0.00	0.00	0.00	11,350.00	0.00	422.99
OCCOQUAN BAY		0.00	0.00	642.07	0.00	0.00	0.00	0.00	0.00	642.07
PLUM TREE ISLAND		0.00	0.00	3,275.60	0.00	15.08	211.00	105,500.00	0.00	3,501.68
PRESQUILE		0.00	0.00	0.00	0.00	1,328.92	0.00	0.00	0.00	1,328.92
RAPPAHANNOCK RIVER		0.00	0.00	0.00	0,00	1,338.84	3,353.35	7,451,756.00	44.12	4,736.31
WALLOPS ISLAND		0.00	0.00	373.00	0.00	0.00	0.00	0.00	3,000.00	3,373.00
STATE TOTAL	13	0.00	0.00	5,994.33	0.00	53,594.95	68,382.69	75,145,661.64	4,572.15	132,544.12
WASHINGTON COLUMBIA		10,978.11	R 1,387.11	(.00)	R 1,274.89	0.00	15,062.09	458,001.04	894.07	29,5%.27
CONBOY LAKE		0.00	0.00	0.00	0.00	0.00	6,186.56	2,356,600.00	718.29	6,904.85
COPALIS		60.80	0.00	0.00	0.00	0.00	0.00	0.00	0.00	60.80
DUNGENESS			CG 32.50	0.00	0.00	128.66	84.22	756,300.00	324.64	772.52
FLATTERY ROCKS		125.00	0.00	0.00	0.00	0.00	0.00	0.00	0.00	125.00
FRANZ LAKE		0.00	0.00	0.00	0.00	0.00	550.33	1,143,700.00	1.40	551.73
FSA INTEREST WA	** *	0.00	0.00	466.43	0.00	0.00	0.00	0.00	472.55	938.96
GRAYS HARBOR		0.00	0.00	400.40	0.00	0.00	1,407.77	1,039,800.00	63.61	1,471.36
	10 +		0.00	0.00	0.00	0.00	2,888.78		155.66	
JULIA BUTLER HANSEN	(4) *	0.00						1,980,321.00 626,425.00	0.00	3,044.44
LITTLE PEND OREILLE		8,790.40	0.00	27,359.33	0.00	0.00	6,443.84			42,593.57
MCNARY		0.00	0.00	3,294.71	E 11,895.00	5.49	300.50	122,435.00	30.00	15,525.70
NISQUALLY		0.00	0.00	486.25	0.00	48.19	3,153.19	7,658,926.52	32.20	3,719.83
PIERCE		0.00	0.00	0.00	0.00	319.00	10.38	125,000.00	0.00	329.38
PROTECTION ISLAND		0.00	0.00	0.00	0.00	1.42	317.89	3,624,095.00	340.00	659.3
QUILLAYUTE NEEDLES		300.20	0.00	0.00	0.00	0.00	0.00	0.00	0.00	300.20
RIDGEFIELD		0.00	0.00	0.00	0.00	24.99	5,190.97	5,314,601.00	1.74	5,217.70
SADDLE MOUNTAIN			NR 440.00		NR 161,045.93	0.00	0.00	0.00	0.00	161,485.9
SAN JUAN ISLANDS		448.53	0.00	0.00	0.00	0.00	0.00	0.00	0.00	448.5
STEIGERWALD LAKE		0.00	0.00	632.44	0.00	0.00	413.58	2,763,000.00	0.00	1,046.0
TOPPENISH		0.00	0.00	0.00	0.00	0.00	1,977.55	715,137.00	1.29	1,978.8
TURNBULI.		0.00	0.00	0.00	0.00	0.00	15,656.29	888,880.48	2,155.78	17,812.0
UMATILLA	(4) *	0.00	€ 102, 5 0	1,465.83	E 13,107.00	0.00	0.00	0.00	200.50	14,875.8

STATE AND UNIT		RESERVE PUBLIC			D BY OTHER AGENCY	DEVISE	PURCH	ASED	AGREEMENT EASEMENT	TOTAL
SIATE AND UNIT		SOLE OR PRIMARY	SECONDARY	SOLE OR PRIMARY	SECONDARY	GIFT	ACRES	COST (\$)	OR LEASE	AURES
WASHINGTON WILLAPA		2,058.90	0.00	0.00	0.00	296.50	10,036.04	6,199,010.74	3,122.81	15,514.25
STATE TOTAL	20	22,964.44	1,962.11	33,704.99	187,322.82	824.25	69,679.98	35,772,232.78	8,514.54	324,973.13
VEST VIRGINIA CANAAN VALLEY		0.00	0.00	0.00	0.00	6.60	15,228.58	31, 184, 994.00	18.97	15,254.15
FSA INTEREST W	** *	0.00	0.00	0.00	0.00	0.00	0.00	0.00	8.37	8.37
OHIO RIVER ISLANDS	(35)	0.00	0.00	18.90	0.00	160.27	2,263.52	3,797,841.56	1.00	2,443.69
STATE TOTAL	2	0.00	0,00	18.90	0.00	166.87	17,492.10	34,982,835.56	28.34	17,706.2
VISCONSIN										
FOX RIVER		0.00	0.00	0.00	0.00	0.00	924.88	499,333.00	0.00	924.8
FSA INTEREST WI	** *	0.00	0.00	920.00	0.00	0.00	0.00	0.00	0.00	920.0
GRAVEL ISLAND		27.00	0.00	. 0.00	0.00	0.00	0.00	0.00	0.00	27.0
GREEN BAY		2.00	0.00	0.00	0.00	0.00	0.00	0.00	0.00	2.00
HORICON		0.00	0,00	0.00	0.00	5.44	21,142.58	709,987.42	33.83	21,181.8
NECEDAH		30.18	0.00	43,283.42	· 0.00	0.00	382.26	23,194.26	0.00	43,695.8
TREMPEALEAU		0.00	0.00	0.00	0.00	0.00	6,198.83	925, 392. 50	0,00	6,198.8
UPPER MISSISSIPPI RIVER	(25)*	655.57	0.00	4.23	E 40,341.00	119.18	48,213.06	804,916.27	2.50	89,335.5
WHITTLESEY CREEK		0.00	0.00	0.00	0.00	50.02	67.79	236,000.00	0.00	117.8
STATE TOTAL	7	714.75	0.00	44,207.65	40,341.00	174.64	76,929.40	3,198,823.45	36.33	162,403.77
WYOMING BAMFORTH		201.23	0.00	0.00	0.00	0.00	964.80	6,368.00	0.00	1,166.03
COKEVILLE MEADOWS		0.00	0.00	0.00	0.00	0.00	5,793.82	2,637,912.76	2,793.50	
	** *									8,587.3
FSA INTEREST WY	^^ ^	0.00	0.00	0.00	0.00	0.00	0.00	0.00	3,132.75	3,132.7
Hutton lake		152.85	0.00	0.00	0.00	0.00	1,815.49	7,943.00	0.00	1,968.3
MORTENSON LAKE		0.00	0.00	0.00	0.00	0.00	1,776.34	371,000.00	. 0.00	1,776.3
NATIONAL ELK		4,676.53	. 0.00	0.00	0.00	4,474.22	15,626.55	7,882,177.00	1.01	24,778.3
PATHFINDER		2,294.84	R 11,501.57	0.00	R 3,010.49	0.00	0.00	0.00	0.00	16,806.9
SEEDSKADEE		10,124.29	0.00	16,079.93	0.00	0.00	0.00	0.00	1,026.00	27,230.2
STATE TOTAL	7	17,449.74	11,501.57	16,079.93	3,010.49	4,474.22	25,977.00	10,905,400.76	6,953.26	85,446.2
AMERICAN SAMDA ROSE ATOLL		0.00	37,453.00	1,613.00	0.00	0.00	0.00	0.00	0.00	39,066.0
STATE TOTAL	1	0.00	37,453.00	1,613.00	0.00	0.00	0.00	0.00	0.00	39,066.0
BAKER ISLAND BAKER ISLAND		0.00	0.00	31,736.89	0.00	0.00	0.00	. 0.00	0.00	31,736.89
STATE TOTAL	1	0.00	0.00	31,736.89	0.00	0.00	0.00	0.00	0.00	31,736.8
guam Guam		0.00	0.00	772.10	0.00	0.00	0.00	0.00	22,456.00	23, 228.10
STATE TOTAL	1	0.00	0.00	772.10	0.00	0.00	0.00	0.00	22,456.00	23,228.10
KUWLAND ISLAND HOWLAND ISLAND		0.00	0.00	32,550.25	0.00	0.00	0.00	0.00	0.00	32,550.25
STATE TOTAL	1	0.00	0.00	32,550.25	0.00	0.00	0.00	0.00	0.00	32,550.2
JARVIS ISLAND JARVIS ISLAND		0.00	0.00	37,519.17	0.00	0.00	0.00	0.00	0.00	37,519.1
STATE TOTAL	1	0.D0	0.00	37,519.17	0.00	0.00	0.00	0.00	0.00	37,519.1
Johnston Atoll Johnston Island		0,00	0.00	0.00	0.00	0.00	0.00	0.00	100.00	100.00
STATE TOTAL	1	0.00	0.00	0.00	0.00	0.00	0.00	0.00	100.00	100.0
KINGMAN REEF KINGMAN REEF		0.00	0.00	426,392.00	0.00	0.00	0.00	0.00	0.00	426,392.00
STATE TOTAL	1	0.00	0.00	426,392.00	0.00	0.00	0.00	0.00	0.00	426,392.00

STATE AND UNIT	RESERVE PUBLIC			d by other Agency	DEVISE	PURCH	iased	AGREEMENT EASEMENT OR LEASE	TOTAL ACRES
SINE NO OUT	SOLE OR PRIMARY	SECONDARY	SOLE OR PRIMARY	SECONDARY	GIFT	ACRES	COST (\$)		
MIDWAY ISLANDS MIDWAY ATOLL	0.00	0.00	298, 362. 30	0.00	0.00	0.00	0.00	0.00	298,362.30
STATE TOTAL 1	0,00	0.00	298, 362. 30	0.00	0.00	0.00	0.00	0.00	298,362.30
NAVASSA ISLAND NAVASSA ISLAND	0.00	0.00	364,950.00	0.00	0.00	0.00	0.00	0.00	364,950.00
STATE TOTAL 1	Ú.00	0.00	364,950.00	0.00	0.00	0.00	0.00	0.00	364,950.00
PALMYRA ATOLL PALMYRA ATOLL	0.00	0.00	504,576.00	0.00	0.00	0.00	0.00	0.00	504,576.00
STATE TOTAL 1	0.00	0.00	504,576.00	0.00	0.00	0.00	0.00	0.00	504,576.00
puerto rico Cabo rojo	0.00	0.00	587.33	0.00	0.00	1,270.00	2,999,265.63	0.00	1,857.33
CULEBRA	0.00	0.00	1,478.35	N 68.00	0.00	0.00	0.00	14.21	1,560.56
DESECHED	0.00	0.00	360.00	0.00	0.00	0.00	0.00	0.00	360.00
LAGUNA CARTAGENA	0.00	0.00	262.86	0.00	0.00	0.00	0.00	772.89	1,035.75
PUERTO RICO VIEQUES	0.00	0.00	3,100.00	0.00	0.00	0.00	0.00	0.00	3,100.00
STATE TOTAL 5	0.00	0.00	5,788.54	68.00	0.00	1,270.00	2,999,265.63	787.10	7,913.64
, VIRGIN ISLANDS BUCK ISLAND	0.00	0.00	45,15	0.00	0,00	0.00	0,00	0.00	45.15
GREEN CAY	0.00	0.00	0.00	0.00	0.00	13.77	250,000.00	0.00	⁴ 13.77
SANDY POINT	0.00	0.00	0.00	0.00	0.00	512.17	3,132,470.00	0.00	512.17
STATE TOTAL 3	0.00	0.00	45.15	0.00	0.00	525,94	3,382,470.00	0.00	571.09
GRAND TOTAL 540	81,301,616.64	713, 174.61	3,115,807.54	941,661.35	703,140.82	4,054,794.60	1,662,780,890.69	1,273,885.82	92,104,081.38

- FOOTNOTES FOR TABLE 3
 FOOTNOTES FOR TABLE 3
 ALSO IN GEORGIA
 (2) ALSO IN CALLFORNIA
 (3) ALSO IN CALLFORNIA
 (4) ALSO IN OREGON
 (5) ALSO IN OREGON
 (5) ALSO IN FLORIDA
 (7) ALSO IN SOUTH CAPOLINA
 (8) ALSO IN FLORIDA
 (7) ALSO IN SOUTH CAPOLINA
 (8) ALSO IN IOLA, MINNESOTA AND WISCONSIN
 (10) ALSO IN NEWARASKA
 (11) ALSO IN ILLINOIS
 (12) ALSO IN ILLINOIS
 (12) ALSO IN ILLINOIS
 (12) ALSO IN ILLINOIS
 (13) ALSO IN NEWARA
 (14) ALSO IN TENNESSEE
 (15) ALSO IN NEWARA
 (15) ALSO IN NEWARA
 (16) ALSO IN NEWARA
 (17) ALSO IN NEW MEXICO
 (12) ALSO IN NEW MEXICO
 (12) ALSO IN NEWARA
 (13) ALSO IN NEWARA
 (14) ALSO IN NEWARAPHIRE
 (15) ALSO IN NEWARAPHIRE

- (47) ALSO IN MINESULA
 DEPARTMENT OF THE ARMY
 BLA BUREAU OF INDIA AFFAIRS, DEPARTMENT OF THE INTERIOR
 DEPARTMENT OF COMMERCE
 CAST GUARD, DEPARTMENT OF TRANSPORTATION
 CORPS OF ENGINEERS, DEPARTMENT OF THE ARMY
 F CREST SERVICE, DEPARTMENT OF TRANSPORTATION
 F AFREAL AVIATION ADMINISTRATION, DEPARTMENT OF TRANSPORTATION
 F AFREAL AVIATION ADMINISTRATION, DEPARTMENT OF THE INTERIOR
 GEOLOGICAL SURVEY
 L BUREAU OF LAND MANAGEMENT, DEPARTMENT OF THE INTERIOR
 MMS MINERALS MANAGEMENT, DEPARTMENT OF THE INTERIOR
 MMS MINERALS MANAGEMENT, DEPARTMENT OF THE INTERIOR
 MMS MINERALS MANAGEMENT SERVICE, DEPARTMENT OF THE INTERIOR
 MMS MINERALS MANAGEMENT SAMD SPACE ADMINISTRATION
 DEPARTMENT OF THE NAVY
 NA NATIONAL ARGONAUTICS AND SPACE ADMINISTRATION
 R BUREAU OF REGULATORY COMMISSION
 T TENNESSEE VALLEY AUTHORITY

- (#)* COUNTED IN ANOTHER STATE
- ** * SUMMARY BY STATE OF ALL OTHER ACRES, BOTH FEE AND LESS THAN FEE, ACQUIRED FROM THE FSA (FORMERLY FARMERS HOME ADMINISTRATION), NOT REPORTED WITHIN AN EXISTING PROJECT. SUMMARY MAY CONTAIN ONE OR MORE OWNERSHIPS. FSA INTEREST STATE SUMMARY ACRES ARE INCLUED IN THE TOTAL ACRES FOR EACH STATE BUT ARE NOT COUNTED AS SEPARATE UNITS IN THE NATIONAL WILDLIFE REFUGE STATE TOTALS.

TABLE 4 - WATERFOWL PRODUCTION AREA COUNTIES

STATE AND UNIT	RESERVED PUBLIC D	FROM OMAIN	ACQUIRED BY OTHER FEDERAL AGENCY		DEVISE OR	PURC	HASED	AGREEMENT	TOTAL. ACRES
	SOLE OR PRIMARY	SECONDARY	SOLE OR PRIMARY	SECONDARY	GIFT	ACRES	COST (\$)	OR LEASE	Nelles
IDAHO									
Oxford Slough	0.00	0.00	0.00	0.00	0.00	1,878.41	530,000.00	0.00	1,878.41
WMD TOTAL 1	0.00	0.00	0.00	0.00	0.00	1,878.41	530,000.00	0.00	1,878.41
STATE TOTAL 1	0.00	0.00	0.00	0.00	0.00	1,878.41	530,000.00	0.00	1,878.41
IOva									
ICHA WMD BOONE	0.00	0.00	0.00	0.00	0.00	391.33	599,600.00	0.00	391.33
BUENA VISTA	0.00	0.00	0.00	0.00	0.00	69.09	169,000.00	0.00	69.09
CERRO GORDO	0.00	0.00	0.00	0.00	0.00	2,494.25	2,832,677.82	5.70	2,499.95
CLAY	0.00	0.00	0.00	0.00	0.00	709.19	852, 206.85	0.00	709.19
DICKINSON	0.00	0.00	0.00	0.00	.65	4,895.82	5,897,137.00	98.00	4,994.47
emmet	0.00	0.00	0.00	0.00	0.00	1,653.84	2,081,075.00	58.00	1,711.84
GREENE	0.00	0.00	0.00	0.00	0.00	669.05	1,260,700.00	0.00	669.05
GUTHRIE	0.00	0.00	0.00	0.00	0.00	185.53	293,840.00	0.00	185.53
HANCOCK	0.00	0.00	0.00	0.00	0.00	802.70	545,480.26	7.00	809.70
KOSSUTH	0.00	0.00	0.00	0.00	0.00	2,013.65	3,480,438.23	23.00	2,036.65
OSCEOLA	0.00	0.00	0.00	0.00	0.00	0.00	0.00	41.00	41.00
Palo Alto	0.00	0.00	0.00	0.00	0.00	627.56	844,092.65	282.00	909.56
POCAHONTAS	0.00	0.00	0.00	0.00	0.00	223.76	455,000.00	0.00	223.76
POLK	0.00	0.00	0.00	0.00	- 0.00	110.00	241,500.00	0.00	110.00
SAC	0.00	0.00	0.00	0.00	0.00	296.52	363,880.00	0.00	296.52
WINNEBAGO	0.00	0.00	0.00	0.00	0.00	1,023.15	1,138,300.31	105.00	1,128.15
worth	0.00	0.00	0.00	0.00	0.00	1,491.84	1,088,329.87	18.00	1,509.84
WRIGHT	0.00	0.00	0.00	0.00	0.00	1,528.09	2,228,025.00	0.00	1,528.09
WMD TOTAL 18	0.00	0.00	0.00	0.00	.65	19,185.37	24,371,282.99	637.70	19,823.72
STATE TOTAL 18	0.00	0.00	0.00	0.00	.65	19,185.37	24,371,282.99	637.70	19,823.72
MAINE									
CARLTON POND	0.00	0.00	0.00	0.00	0.00	1,068.21	18,276.08	0.00	1,068.21
WMD TOTAL 1	0.00	0.00	0.00	0.00	0.00	1,068.21	18, 276.08	0.00	1,068.21
STATE TOTAL 1	0.00	0.00	0.00	0.00	0.00	1,068.21	18,276.08	0.00	1,068.21
MICHIGAN									
MICHIGAN WMD									
JACKSON	0.00	0.00	0.00	0.00	0.00	160.00	170,000.00	0.00	160.00
van Buren	0.00	0.00	0.00	0.00	0.00	77.08	43,600.00	0.00	77.08
WMD TOTAL 2	0.00	0.00	0.00	0.00	0.00	237.08	213,600.00	0.00	237.08
STATE TOTAL 2	0.00	0.00	0.00	0.00	0.00	237.08	213,600.00	0.00	237.08
MINNESOTA									
BIG STONE WMD LINCOLN	0.00	0.00	0.00	0.00	0.00	754.26	423,650.00	517.37	1,271.63
LYON	0.00	0.00	0.00	0.00	0.00	1,553.56	1,269,720.00	280.80	1,834.36
WMD TOTAL 2	0.00	0.00	0.00	0.00	0.00	2,307.82	1,693,370.00	798.17	3,105.99
DETROIT LAKES WMD BECKER	0.00	0.00	0.00	0.00	4.33	11,763.18	3,162,020.56	2,012.14	13,779.65
CLAY	0.00	0.00	0.00	0.00	0.00	10,385,89	2,979,545.18	3,338.42	13,724.31
MAHNDMEN	0.00	0.00	0.00	0.00	0.00	5,399.33	2,9/9,545.18 853,558.90	5,556.42 4,947.00	10,346.33
NORMAN	0.00	0.00	0.00	0.00	0.00	1,120.00	400,000.00	4,947.00	1,120.00
POLK	0.00	0.00	0.00	0.00	0.00	11,537.35	2,169,752.86	0.00 1,743.80	13,281.15

TABLE 4 - WATERFOWL PRODUCTION AREA COUNTIES

STATE AND UNIT	RESERVED PUBLIC D		ACQUIRED B FEDERAL	iy other . Agency	DEVISE OR	PURC	HASED	AGREEMENT EASEMENT OR LEASE	TOTAL ACRES
	SOLE OR PRIMARY	SECONDARY	SOLE OR PRIMARY	SECONDARY	GIFT	ACRES	COST (\$)		
MINNESOTA									
FERGUS FALLS WMD	0.00	0.00	0.00	0.00	0.00	0 (05 07	1 01/ 515 20	(100.07	15 727 71
DOUGLAS	0.00	0.00	0.00	0.00	0.00	9,605.07	1,916,515.20	6,128.24	15,733.31 13,657.93
GRANT	0.00	0.00	0.00	0.00	0.00 52.19	10,050.83 20,854.48	2,669,508.12 6,879,052.26	3,607.10 14,026.43	34,933.10
OTTER TAIL	0.00	0.00	0.00	0.00	0.00	20,034.40	702,564.35	309.00	2,505.43
WILKIN	0,00	0.00	0.00	0.00	0.00	2,170.40	102, 204.33	507.00	2,205.45
wad total	4 0.00	0.00	0.00	0.00	52.19	42,706.81	12,167,639.93	24,070.77	66,829.77
LITCHFIELD WMD AITKIN	0.00	0.00	0.00	0.00	0.00	69.86	28,000.00	0.00	69.86
KANDIYOHI	0.00	0.00	0.00	0.00	0.00	13,226.56	4,980,725.93	4,264.83	17,491.39
MCLEOD	0.00	0.00	0.00	0.00	0.00	951.66	1,136,793.00	739.27	1,690.93
MEEKER	0.00	0.00	0.00	0.00	0.00	4,708.99	3,972,224.10	2, 258. 14	6,967.13
REWILLE	0.00	0.00	0.00	0.00	0.00	1,133.03	1,396,340.00	0.00	1,133.03
STEARNS	0.00	0.00	0.00	0.00	0.00	9,069.71	2,710,733.87	1,516.33	10,586.04
торр	0.00	0.00	0.00	0.00	0.00	802.85	385,672.20	16.00	818.85
WRIGHT	0.00	0.00	0.00	0.00	0.00	2,500.92	2,527,820.90	437.50	2,938.42
WMD TOTAL	8 0.00	0.00	0.00	0.00	0.00	32,463.58	17,138,310.00	9,232.07	41,695.65
MINNESOTA VALLEY WMD BLUE EARTH	0.00	0.00	0.00	0.00	0.00	946.93	1,331,100.00	78.70	1,025.63
CARVER	0.00	0.00	0.00	0.00	0.00	219.00	321,000.00	47.57	266.57
DAKOTA	0.00	0.00	0.00	0.00	0.00	73.90	201,747.00	.05	73.95
LESUEUR	0.00	0.00	0.00	0.00	0.00	413.79	539, 254. 50	209.15	622.94
RICE	0.00	0.00	0.00	0.00	0.00	412.10	631,999.35	370.74	782.84
SCOTT	0.00	0.00	0.00	0.00	0.00	40.00	109,200.00	164.21	204.21
SIBLEY	0.00	0.00	0.00	0.00	43.48	862.40	1,079,789.73	253.25	1,159.13
STEELE	0.00	0.00	0.00	0.00	0.00	630,11	653,244.00	0.00	630.11
WASECA	0.00	0.00	0.00	0.00	0.00	248.78	408,000.00	0.00	248.78
WMD TOTAL	9 0.00	0.00	0.00	0.00	43.48	3,847.01	5,275,334.58	1,123.67	5,014.16
MORRIS WMD BIG STONE	0.00	0.00	0.00	0.00	0,00	11,502.69	2,294,645.83	8,065.43	19,568.12
CHIPPENA	0.00	0.00	0.00	0.00	0.00	244.10	127,050.00	57.00	301.10
LAC QUI PARLE	0.00	0.00	0.00	0.00	0.00	4,007.42	986,028.73	1,657.07	5,664.49
POPE	0.00	0.00	0.00	0.00	80.00	12,884.11	2,473,445.07	8,913.08	21,877.19
STEVENS	0.00	0.00	0.00	0.00	0.00	9,596.93	3,463,202.84	1,206.00	10,802.93
SWIFT	0.00	0.00	0.00	0.00	0.00	7,601.12	1,804,930.17	1,844.87	9,445.99
TRAVERSE	0.00	0.00	0.00	0.00	0.00	4,105.55	1,469,588.63	1,284.45	5,390.00
YELLOW MEDICINE	0.00	0.00	0.00	0.00	0,00	959.58	703,683.30	235.09	1,194.67
WMD TOTAL	8 0.00	0.00	0.00	0.00	80.00	50,901.50	13,322,574.57	23, 262. 99	74,244.49
TAMARAC WMD CASS	0.00	0.00	0.00	0.00	0.00	0.00	0,00	43.00	43.00
CLEARMATER	0.00	0.00	0.00	0.00	0.00	0.00	0.00	864.00	864.00
WMD TOTAL	2 0.00	0.00	0.00	0.00	0.00	0.00	0.00	907.00	907.00
WINDOM WMD COTTONWOOD	0.00	0.00	0.00	0.00	0.00	2,945.14	1,380,053.85	192.85	3,137,99
FARIBAULT	0.00	0.00	0.00	0.00	0.00	830.06	800,991.80	129.37	959.43
FREEBORN	0.00	0.00	0.00	0.00	0,00	1,631.99	1,833,367.25	143.26	1,775.25
JACKSON	0.00	0.00	0.00	0.00	0.00	4,169.56	2,835,810.28	383.09	4,552.65
MARTIN	0.00	0.00	0.00	0.00	0.00	70.89	45,369.60	271.65	342.54
MURRAY	0.00	0.00	0.00	0.00	0.00	1,921.18	2,265,977.00	21.00	1,942.18
NOBLES	0.00	0.00	0.00	0.00	0.00	521,65	580,802.00	26.00	547.65
ROCK	0.00	0.00	0.00	0.00	0.00	0.00	0.00	11.00	11.00
WATONWAN	0.00	0.00	0.00	0.00	0.00	56.65	31,157.50	168.42	225.07
WMD TOTAL	9 0.00	0.00	0.00	0.00	0.00	12,147.12	9,773,529.28	1,346.64	13,493.76
		.1	A.,	.l	J	4	L	A	

TABLE 4 - WATERFOWL PRODUCTION AREA COUNTIES

STATE AND UNIT		RESERVED PUBLIC D		ACQUIRED FEDERA	BY OTHER AGENCY	DEVISE OR	PUR	CHASED	AGREEMENT EASEMENT	TOTAL
		SOLE OR PRIMARY	SECONDARY	SOLE OR PRIMARY	SECONDARY	GIFT	ACRES	CDST (\$)	OR LEASE	ACALS
MINNESOTA										
WINDOM WMD										
STATE TOTAL	47	0.00	0.00	0.00	0.00	180.00	184,579.59	68,935,635.86	72,782.67	257, 542.26
······································										
MONTANA										
BENTON LAKE WMD CASCADE		0.00	0.00	0.00	0.00	0.00	727.46	299,606.00	78.00	805.46
CHOUTEAU		0.00	0.00	0.00	0.00	0.00	2,136.13	538,543.00	501.00	2,637.13
GLACIER		0.00	0.00	0.00	0.00	0.00	94.20	17,898.00	9,818.33	9,912.53
HILL		0.00	0.00	0.00	0.00	378.93	0.00	0.00	918.00	1,296.93
LEWIS AND CLARK		0.00	0.00	0.00	0.00	0.00	0.00	0.00	1,845.50	1,845.50
LIBERTY		0.00	0.00	0.00	0.00	0.00	0.00	0.00	428.00	428.00
PONDERA		0.00	0.00	0.00	0.00	0.00	640.00	93,000.00	8,487.01	9,127.01
POWELL		0.00	0.00	0.00	0.00	1,802.07	2,644.60	828,834.00	22,608.41	27,055.08
TETON	*	0.00	0.00	0.00	0.00	0.00	1,486.05	376,253.00	5,100.46	6,586.51
TOOLE		0.00	0.00	0.00	0.00	0.00	4,329.18	983,964.00	12,166.37	16,495.55
WMD TOTAL	10	0.00	0.00	0.00	0.00	2,181.00	12,057.62	3,138,098.00	61,951.08	76,189.70
BOWDOIN WMD BLAINE		0.00	0.00	0.00	0.00	0.00	2,435.26	167,340.00	2,604.20	5,039.46
PHILLIPS		0.00	0.00	0.00	0.00	0.00	6,328.83	1,206,863.00	24,372.55	30,701.38
VALLEY		0.00	0.00	0.00	0.00	0.00	0.00	0.00	201.00	201.00
WMD TOTAL	3	0.00	0.00	0.00	0.00	0.00	8,764.09	1,374,203.00	27,177.75	35,941.84
CHARLES M. RUSSELL WMD GOLDEN VALLEY		0.00	0.00	0.00	0.00	0.00	760.27	76,427.00	160.00	920.27
MUSSELSHELL		0.00	0.00	0.00	0.00	0.00	532.45	163,001.00	160.00	692.45
PETROLEUM		0.00	0.00	0.00	0.00	0.00	40.00	23,800.00	0.00	40.00
STILLWATER		0.00	0.00	0.00	0.00	0.00	1,828.10	207,625.00	. 38	1,828.48
YELLOWSTONE		0.00	0.00	0.00	0.00	0.00	486.42	55,600.00	0.00	486.42
WMD TOTAL	5	0.00	0.00	0.00	0.00	0.00	3,647.24	526,453.00	320.38	3,967.62
NORTHEAST MONTANA WMD										
DANIELS		0.00	0.00	0.00	0.00	7.85	1,080.58	97,669.00	1,011.32	2,099.75
ROOSEVELT	[D.00	0.00	0.00	0.00	0.00	179.20	14,000.00	7,402.42	7,581.62
SHERIDAN		39.10	0.00	0.00	0.00	0.00	10,491.58	1,244,031.08	10,231.16	20,761.84
WMD TOTAL	3	39.10	0.00	0.00	0.00	7.85	11,751.36	1,355,700.08	18,644.90	30,443.21
NORTHWEST MONTANA WMD FLATHEAD	1	0.00	0.00	0.00	0.00	807.92	4,410.31	2,246,518.00	0.00	5,218.23
LAKE	1	0.00	0.00	0.00	0.00	0.00	3,228.36	2,306,855.00	4,185.69	7,414.05
									.,	
WMD TOTAL	2	0.00	0.00	0.00	0.00	807.92	7,638.67	4,553,373.00	4,185.69	12,632.28
STATE TOTAL	23	39.10	0.00	0.00	0.00	2,996.77	43,858.98	10,947,827.08	112,279.80	159,174.65
NEBRASKA	Í									
RAINWATER BASIN WMD ADAMS		0.00	0.00	0.00	0.00	163.00	231.56	230,000.00	160.00	554.56
CLAY		0.00	0.00	1,052.19	0.00	0.00	5,308.14	2,348,258.85	4.25	6,364.58
FILLMORE		0.00	0.00	0.00	0.00	0.00	3,337.60	1,631,453.00	6.60	3,344.20
FRANKLIN		0.00	0.00	0.00	0.00	157.36	1,625.96	402,698.00	0.00	1,783.32
GOSPER		0.00	0.00	0.00	0.00	0.00	1,451.50	233,923.00	0.00	1,451.50
HALL	*	0.00	0.00	320.70	0.00	0.00	328.77	433,000.00	0.00	649.47
HAMILTON	*	0.00	0.00	160.00	0.00	80.00	880.00	1,271,250.00	6.00	1,126.00
KEARNEY	*	0.00	0.00	0.00	0.00	0.00	2,874.43	657,681.00	175.50	3,049.93
PHELPS		0.00	0.00	0.00	0.00	0.00	4,595.14	3,573,111.00	0.00	4,595.14
POLK FSA	** *	0.00	0.00	0.00	0.00	0.00	0.00	0.00	140.78	140.78
SALINE FSA	** *	0.00	0.00	61.35	0.00	0.00	0.00	0.00	43.00	104.35
SEWARD		0.00	0.00	0.00	0.00	0.00	471.14	309,010.45	0.00	471.14

STATE AND UNIT		RESERVED PUBLIC D		ACQUIRED E FEDERAL	By Other Agency	DEVISE OR	PUR	CHASED	AGREEMENT EASEMENT	TOTAL ACRES
SIME NO SIG		SOLE OR PRIMARY	SECONDARY	SOLE OR PRIMARY	SECONDARY	GIFT	ACRES	COST (\$)	OR LEASE	, ioneo
NEBRASKA										
RAINWATER BASIN WMD YORK	*	0.00	0.00	0.00	0.00	0.00	879.20	419,429.00	41.00	920.20
wmd total	11	0.00	0.00	1,594.24	0.00	400.36	21,983.44	11,509,814.30	577.13	24,555.17
STATE TOTAL	11	0.00	0.00	1,594.24	0.00	400.36	21,983.44	11,509,814.30	577.13	24,555.17
NORTH DAKOTA							•			
ARROWWOOD WMD	*	29.84	0.00	0.00	0.00	0.00	4,627.21	498,001.00	12,227.13	16,884.18
FOSTER		0.00	0.00	0.00	0.00	0.00	1,487.07	96,568.00	6,828.00	8,315.07
WMD TOTAL	2	29.84	0.00	0.00	0.00	0.00	6,114.28	594,569.00	19,055.13	25,199.25
AUDUBON WMD	-								17,033113	
HETTINGER	:	0.00	0.00	1,202.60	0.00	0.00	0.00	0.00	0.00	1,202.60
MCLEAN		515.00	0.00	7,600.91	0.00	159.00	4,068.29	420,234.00	24,941.91	37,285.11
SHERIDAN	*	229.20	0.00	3,999.13	0.00	334.49	7,661.50	468,427.00	41,020.45	53,244.77
WARD		120.00	0.00	0.00	0.00	0.00	5,868.09	489,211.00	43,281.98	49,270.07
WMD TOTAL	4	864.20	0.00	12,802.64	0.00	493.49	17,597.88	1,377,872.00	109, 244. 34	141,002.55
CHASE LAKE PRAIRIE PROJ STUTSMAN	IECT WMD	251.66	0.00	1,562.69	0.00	0.00	26,462.64	1,667,016.00	52, 175.42	80,452.41
WELLS	*	0.00	0.00	2,935.40	0.00	0.00	7,661.43	1,188,559.00	13,590.40	24,187.23
WMD TOTAL	2	251.66	0.00	4,498.09	0.00	0.00	34,124.07	2,855,575.00	65,765.82	104,639.64
CROSBY WMD BURKE		0.00	0.00	0.00	0.00	0.00	3,544.19	180,068.00	41,287.58	44,831.77
DIVIDE		1,244.83	0.00	0.00	0.00	0.00	9,444.62	474,790.00	34,647.09	45,336.54
WILLIAMS	*	320.00	0.00	0.00	0.00	0.00	4,163.17	278,057.00	8,584.00	13,067.17
WMD TOTAL	3	1,564.83	0.00	0.00	0.00	0.00	17,151.98	932,915.00	84,518.67	103,235.48
DEVILS LAKE WMD BENSON	*	1,660.85	0.00	232.15	0.00	0.00	7,322.66	607,908.00	38,474.67	47,690.33
CAVALIER	*	0.00	0.00	723.71	0.00	0.00	10, 129. 12	1,354,471.00	13,910.00	24,762.83
grand forks		18.30	0.00	0,00	0.00	21.77	6,195.27	1,279,208.85	1,505.90	7,741.24
NELSON	*	0.00	0.00	340.91	0.00	0.00	3,203.23	174,341.00	38,322.20	41,866.34
PEMBINA	*	0.00	0.00	0.00	0.00	0.00	2,258.56	218,678.00	391.30	2,649.86
RAMSEY	*	132.10	0.00	1,119.43	0.00	0.00	8,225.00	1,144,252.00	29,116.00	38, 592. 53
TOWNER	*	13,50	0.00	829.39	0.00	641.05	3,837.02	494,146.00	25,165.00	30,485.96
WALSH	*	5.50	0.00	387.52	0.00	0.00	1,393.19	98,128.00	9,096.61	10,882.82
WMD TOTAL	8	1,830.25	0.00	3,633.11	0.00	662.82	42,564.05	5,371,132.85	155,981.68	204,671.91
J. CLARK SALYER WMD BOTTINEAU	*	7.40	0.00	210.30	0.00	0.00	2,371.47	200,763.00	29,408.14	31,997.31
MCHENRY	*	993.59	0.00	0.00	0.00	0.00	4,888.80	374,404.50	43,123.90	49,006.29
PIERCE	*	3,276.00	0.00	1,054.56	0.00	1.20	8,417.74	922,115.00	41,620.61	54,370.11
RENVILLE	1	0.00	0.00	0.00	0.00	0.00	311.09	23,523.00	15,403.60	15,714.69
ROLETTE		105.96	0.00	0.00	0.00	0.00	5,694.03	759,347.00	20,510.01	26,310.00
WMD TOTAL	5	4,382.95	0.00	1,264.86	0.00	1.20	21,683.13	2,280,152.50	150,066.26	177,398.40
KULM WMD DICKEY	*	306.75	0.00	0.00	0.00	0.00	9,735.40	1,150,816.00	37,972.34	48,014.49
LA MOURE	*	0.00	0.00	634.89	0.00	0.00	4,799.96	505,095.00	14,076.70	19,511.55
LOGAN	*	835.00	0.00	160.03	0.00	0.00	11,226.24	1,006,598.00	40,287.11	52,508.38
MCINTOSH	*	297.58	0.00	0.00	· 0.00	9.60	17,373.48	1,368,865.00	30,023.90	47,704.56
WMD TOTAL	4	1,439.33	0.00	794.92	0.00	9.60	43,135.08	4,031,374.00	122,360.05	167,738.98
LONG LAKE WMD BURLEIGH	*	850.10	0.00	794.69	0.00	0.00	9,611.44	1,949,864.00	30, 528. 96	41,785.19
EMMONS	*	480.00	0.00	0.00	0.00	0.00	3,135.29	174,321.75	11,800.60	15,415.89
KIDDER	*	1,769.79	0.00	0.00	0.00	0.00	5,633.88	438,439.00	67,335.01	74,738.68
[

STATE AND UNIT		RESERVED PUBLIC D		ACQUIRED B FEDERAL	BY OTHER AGENCY	DEVISE OR	PURC	CHASED	AGREEMENT EASEMENT	TOTAL
STATE AND UNIT		SOLE OR PRIMARY	SECONDARY	SOLE OR PRIMARY	SECONDARY	GIFT	ACRES	COST (\$)	OR LEASE	ACRES
NORTH DAKOTA										
LONG LAKE WHD										
WMD TOTAL	3	3,099.89	0.00	794.69	0.00	0.00	18,380.61	2,562,624.75	109,664.57	131,939.76
LOSTWOOD WMD MOUNTRAIL	*	467.52	0.00	400.00	0.00	0.00	10,155.10	940,661.00	43,078.10	54,100.72
WMD TOTAL	1	467.52	0.00	400.00	0.00	0.00	10, 155. 10	940,661.00	43,078.10	54,100.72
TEWAUKON WMD RANSOM		0.00	0.00	0.00	0.00	0.00	4,315.02	617,357.00	23,194.06	27,509.08
RICHLAND		0.00	0.00	0.00	0.00	0.00	5,992.25	938,052.00	5,956.80	11,949.05
SARGENT	*	0.00	0.00	405.71	0.00	0.00	3,537.46	305,439.00	21,005.08	24,948.25
WMD TOTAL	3	0.00	0.00	405.71	0.00	0.00	13,844.73	1,860,848.00	50,155.94	64,406.38
VALLEY CITY WMD										
BARNES	*	1.26	0.00	338,63	0.00	15.61	6,661.68	958,087.00	18,999.70	26,016.88
CASS	ĺ	0.00	0.00	0.00	0.00	0.00	3,424.81	623,044.00	1,759.90	5,184.71
GRIGGS		158.05	0,00	0.00	0.00	0.00	3,069.46	373,990.00	16,742.00	19,969.51
STEELE		0.00	0.00	0.00	0.00	0.00	3,249.25	538,345.00	4,383.30	7,632.55
TRAILL		0.00	0.00	0.00	0.00	0.00	719.25	75,109.00	234.00	953.25
WMD TOTAL	5	159.31	0.00	338.63	0.00	15.61	17,124.45	2,568,575.00	42,118.90	59,756.90
STATE TOTAL	40	14,089.78	0.00	24,932.65	0.00	1,182.72	241,875.36	25,376,299.10	952,009.46	1,234,089.97
South Dakota						-				
HURON WMD	*	0.00	0.00	240.00	0.00	40.00	7,256.45	1,651,212.69	34,450.85	41,987.30
BEADLE		0.00	0.00	0.00	0.00	0.00	0.00	0.00	1,523.61	1,523.61
BUFFALO	*	80.00	0.00	0.00	0.00	79.00	3,671.31	580,260.35	46,857.65	50,687.96
HUGHES		0.00	0.00	0.00	0.00	0.00	455.99	82,800.00	744.50	1,200.49
HYDE	*	0.00	0.00	0.00	0.00	1,441.36	0.00	0.00	26,388.27	27,829.63
JERAULD	*	40.00	0.00	0.00	0.00	320.00	1,430.40	217,041.00	21,121.33	22,911.73
SANBORN	*	0.00	0.00	0.00	0.00	0.00	93.00	5,250.00	, 35,954.25	36,047.25
SULLY	*	0.00	0.00	0.00	0.00	0.00	266.48	9,993.00	3,809.51	4,075.99
wwd total	8	120.00	0.00	. 240.00	0.00	1,880.36	13,173.63	2,546,557.04	170,849.97	186,263.96
LACREEK WMD							·			-
HAAKON FSA	** *	0.00	0.00	0.00	0.00	0.00	0.00	0.00	1,806.10	1,806.10
JONES FSA	** **	0.00	0.00	0.00	0.00	0.00	0.00	0.00	232.00 1,404.80	232.00
STANLEY FSA		0.00								1,404.80
WMD TOTAL	0	0.00	0.00	0.00	0.00	0.00	0.00	0.00	3,442.90	3,442.90
lake andes wind Aurora	*	0.00	0.00	0.00	0.00	0.00	4,716.08	622,316.00	29,7%.38	34,512.46
BON HOMME	*	0.00	0.00	0.00	0.00	0.00	1,174.17	323,624.90	252.73	1,426.90
BRULE		0.00	0.00	0.00	0.00	0.00	1,074.13	89,404.00	17,566.69	18,640.82
CHARLES MIX	*	0.00	0.00	0.00	0.00	285.70	4,098.15	1,142,147.00	7,381.30	11,765.15
CLAY	*	0.00	0.00	0.00	0.00	0.00	40,00	8,000.00	59.50	99.50
DAVISON	*	0.00	0.00	0.00	0.00	0.00	229.92	24,540.00	354.10	584.02
DOUGLAS	*	0.00	0.00	0.00	0.00	449.73	3,852.05	647,691.00	3,450.61	7,752.39
HANSON	*	0.00	0.00	0.00	0.00	0.00	1,075.60	281,853.00	2,813.28	3,888.88
HUTCHINSON	*	0.00	0.00	0.00	0.00	0.00	789.51	227,646.25	1,185.50	1,975.01
LINCOLN		0.00	0.00	0.00	0.00	0.00	177,22	39,925.00	300.50	477.72
TRIPP FSA	** *	0.00	0.00	0.00	0.00	0.00	0.00	0.00	5.90	5.90
TURNER	*	0.00	0.00	0.00	0.00	0.00	850.09	430,044.90	479.90	1,329.99
UNION		0.00	0.00	0.00	0.00	0.00	96.02	22,331.00	0.00	96.02
YANKTON		0.00	0.00	0.00	0.00	0.00	294.63	128, 562.00	346.50	641.13
WMD TOTAL	13	0.00	0.00	0.00	0.00	735.43	18,467.57	3,988,085.05	63,992.89	83,195.89

STATE AND UNIT		RESERVED PUBLIC D		ACQUIRED B FEDERAL		DEVISE OR	PURC	HASED	AGREEMENT EASEMENT	TOTAL
SINCE NO UNI		SOLE OR PRIMARY	SECONDARY	SOLE OR PRIMARY	SECONDARY	GIFT	ACRES	COST (\$)	OR LEASE	
South Dakota										
MADISON WMD	*	0.00	0.00	0.00	0.00	158.25	6,075.80	1,430,276.70	7,309.58	13,543.63
BROOKINGS	*	0.00	0.00	0.00	0.00	0.00	3,186.37	459,022.00	22,305.83	25,492.20
DEUEL	*	0.00	0.00	0.00	0.00	0.00	3,400.89	954,563.00	6,319.14	9,720.03
HAMLIN	*	0.00	0.00	0.00	0.00	0.00	6,924.04	1,838,689.80	23,806.78	30,730.82
KINGSBURY	*	0.00	0.00	0.00	0.00	339.34	5,661.50	1,224,017.75	5,948.25	11,949.09
MCCOOK	*	0.00	0.00	0.00	0.00	0.00	3,362.96	680,845.60	7,129.37	10,492.33
MINER	*	40.00	0.00	0.00	0.00	0.00	1,537.04	151,040.00	19,533.92	21,110.96
MINNEHAHA	*	0.00	0.00	0.00	0.00	0.00	4,488.84	1,096,786.00	1,650.96	6,139.80
MOODY	*	0.00	0.00	0.00	0.00	277.22	2,903.78	927,478.85	1,203.67	4,384.67
WMD TOTAL	9	40.00	0.00	0.00	0.00	774.81	37,541.22	8,762,719.70	95,207.50	133,563.53
SAND LAKE WMD			0.00	0.00	0.00	(82.72	/ 00/ 07	910 222 00	19 53/ 67	EX 102 22
BROWN		0.00	0.00	0.00	0.00	482.62	4,094.93	819,223.80	48,524.67 21,272.71	53,102.22
CAMPBELL	** *	240.00	0.00	0.00	0.00	0.00 0.00	1,919.71 0.00	185,541.00 0.00	1,105.90	23,432.42 1,105.90
CORSON FSA	** *	0.00	0.00	0.00	0.00	0.00	0.00	0.00	956.80	956.80
DEWEY FSA	*	0.00	0.00	0.00	0.00	160.00	8,965.76	1,717,201.00	114,160.49	123, 286. 25
EDMUNDS	*	0.00	0.00	0.00	0.00	0.00	2,566.88	480,995.00	124,936.62	127,503.50
MCPHERSON	*	160.45	0.00	0.00	0.00	1,381.23	19,402.37	3,397,500.80	134,466.16	155,410.21
POTTER	*	0.00	0.00	0.00	0.00	0.00	652.63	71,179.00	23,201.33	23,853.96
SPINK	*	520.00	0.00	0.00	0.00	200.00	2,226.43	388,680.00	25,234.55	28,180.98
WALWORTH	*	335.71	0.00	0.00	0.00	0.00	1,524.54	191,800.00	17,010.71	18,870.96
www.total	8	1,256.16	0.00	0.00	0.00	2,223.85	41,353.25	7,252,120.60	510,869.94	555,703.20
WAUBAY WMD		05.77	0.00	0.00	0.00	0.00	6,033.11	843,303.90	44,686.02	50,814.86
CLARK	*	95.73	0.00	0.00	0.00	1,188.42	5,089.31	882,837.70	10,053.45	16,362.41
CODINGTON	Ŷ	31.23 208.75	0.00	0.00	0.00	0.00	6,411.50	466,966.00	44,809.51	51,429.76
DAY		0.00	0.00	0.00	0.00	0.00	5,362.99	1,005,000.00	15,254.87	20,617.86
GRANT MARSHALL	*	16.89	0.00	0.00	0,00	204.95	10,484.79	1,951,929.00	55,812.56	66, 519, 19
ROBERTS	*	0.00	0.00	0.00	0.00	0.00	5,032.73	625,710.80	50,762.48	55,795.21
WMD TOTAL	6	352.60	0.00	0.00	0.00	1,393.37	38,414.43	5,775,747.40	221,378.89	261,539.29
STATE TOTAL	44	1,768.76	0.00	240.00	0.00	7,007.82	148,950.10	28,325,229.79	1,065,742.09	1,223,708.77
WISCONSIN										
LEOPOLD WMD			0.00	0.00	0.00	0.00	7// 00	173 500 00	0.00	377.00
ADAMS		0.00	0.00	0.00	0.00	0.00	344.00	172,500.00	0.00	344.00 2,922.43
COLUMBIA		0.00	0.00	0.00	0.00	0.00	2,922.43 1,592.08	2,336,666.45	0.00	2,922.45
DANE		0.00	0.00	0.00	0.00	0.00	855.41	2,109,875.65 812,371.16	.43	855.84
DODGE		0.00	0.00	0.00	0.00	0.00	833.95	915,452.00	0.00	833.95
FOND DU LAC		0.00	0.00	0.00	0.00	0.00	249.79	241,239.00	0.00	249.79
JEFFERSON		0.00	0.00	0.00	0.00	0.00	120.00	88,000.00	0.00	120.00
MANITOWOC		0.00	0.00	0.00	0.00	0.00	259.97	119,480.00	0.00	259.97
MARQUETTE		0.00	0.00	0.00	0.00	0.00	536.30	679,413.40	0.00	536.30
ROCK		0.00	0.00	0.00	0.00	0.00	349.32	302,358.71	0.00	349.32
SHEBOYGAN		0.00	0.00	0.00	0.00	0.00	537.98	1,055,638.94	0.00	537.98
WAUSHARA		0.00	0.00	0.00	0.00	0.00	232.30	243,000.00	0.00	232.30
WINNEBAGO		0.00	0.00	0.00	0.00	0.00	1,918.27	1,331,300.00	0.00	1,918.27
wmd total	13	0.00	0.00	0.00	0.00	0.00	10,751.80	10,407,295.31	.43	10,752.23
ST. CROIX WMD		0.00	0.00	0.00	0.00	0.00	621.98	698,200.00	0.00	621.98
POLK		0.00	0.00	0.00	0.00	0.00	1,045.07	509,094.00	0.00	1,045.07
		0.00	0.00				1			

STATE AND UNIT		RESERVED FROM PUBLIC DOMAIN		ACQUIRED BY OTHER FEDERAL AGENCY		DEVISE	PURCHASED		AGREEMENT EASEMENT	TDTAL ACRES
		SOLE OR PRIMARY	SECONDARY	SOLE OR PRIMARY	SECONDARY	OR GIFT	ACRES	COST (\$)	OR LEASE	ACICS
WISCONSIN										
ST. CROIX WMD ST. CROIX		0.00	0.00	0.00	0.00	0.00	5,091.90	5,356,004.56	1.00	5,092.90
WMD TOTAL	3	0.00	0.00	0.00	0.00	0.00	6,758.95	6,563,298.56	1,00	6,759.95
STATE TOTAL	16	0.00	0.00	0.00	0.00	0.00	17,510.75	16,970,593.87	1.43	17,512.18
GRAND TOTAL	203	15,897.64	0.00	26,766.89	0.00	11,768.32	681,127.29	187,198,559.07	2,204,030.28	2,939,590.42

* - COUNTY WHERE WPA PROGRAM CURRENTLY EXISTS AND NEW FSA INTERESTS ARE ACQUIRED.

WMD - WETLANDS MANAGEMENT DISTRICT

FSA - FARM SERVICE AGENCY (FORMERLY FARMERS HOME ADMINISTRATION, DEPARTMENT OF AGRICULTURE)

^{** * -} SUMMARY BY COUNTY OF ALL OTHER ACRES, BOTH FEE AND LESS THAN FEE, ACQUIRED FROM THE FSA, NOT REPORTED WITHIN AN EXISTING PROJECT. SUMMARY MAY CONTAIN ONE OR MORE DAMERSHIPS. FSA COUNTY SUMMARY ACRES ARE INCLUDED IN THE TOTAL ACRES FOR EACH STATE BUT ARE NOT SEPARATE UNITS IN THE WATERFOWL PRODUCTION AREA STATE TOTALS.

Name Name <th< th=""><th>STATE AND UNIT</th><th>RESERVE PUBLIC</th><th></th><th>ACQUIRED FEDERAL</th><th>BY OTHER AGENCY</th><th>DEVISE OR</th><th>PURCH</th><th>ASED</th><th>AGREEMEN EASEMENT</th><th>TOTAL ACRES</th></th<>	STATE AND UNIT	RESERVE PUBLIC		ACQUIRED FEDERAL	BY OTHER AGENCY	DEVISE OR	PURCH	ASED	AGREEMEN EASEMENT	TOTAL ACRES
BLA BYER 4,885.4 0.00 </th <th>STATE AND UNIT</th> <th></th> <th>SECONDARY</th> <th></th> <th>SECONDARY</th> <th></th> <th>ACRES</th> <th>COST (\$)</th> <th></th> <th>nanco</th>	STATE AND UNIT		SECONDARY		SECONDARY		ACRES	COST (\$)		nanco
ALTONAL INSTAL	ARIZONA GILA RIVER	6,896.14	~~ 0.00	0.00	0.00	0.00	0.00	0.00	0.00	6,896.14
Inter (user) 1,95,75 0,00	STATE TOTAL 1	6,896.14	0.00	0.00	0.00	0.00	0.00	0.00	0.00	6,8%.14
International Internat	CALIFORNIA HONEY LAKE	1,050.29	0.00	0.00	0.00	0.00	0.00	0.00	0.00	1,050.29
CONVOLUDING T,115.00 O.00	TOPAZ LAKE	200.00	0.00	0.00	0.00	0.00	0.00	0,00	0.00	200.00
Inff Supering 1,15.00 0.00	STATE TOTAL 2	1,250.29	0.00	0.00	0.00	0.00	0.00	0.00	0.00	1,250.25
STATE TURN. 2 1,1% 1.0.00 0.000 <	COLORADO HOT SULPHUR	1,115.00	0.00	0.00	0.00	0.00	0.00	0.00	0.00	1,115.00
CAL TATE TAGE TAGE And And<	MACK MESA	37.53	0.00	0.00	0.00	0.00	0.00	0.00	0.00	37.52
c. J. STIME T.54.92 0.00	STATE TOTAL 2	1,152.53	0.00	0.00	0.00	0.00	0.00	0.00	0.00	1,152.53
CARLEY LARE: XB000 CO.00 CO.00 <thco.00< th=""> CO.00</thco.00<>	IDAHO		0.00	0.00	0.02	0.00	0.00	0.00	0.00	1 5// 02
INNERSIMA 0.00										1,544.90
NOTIFY LACE 2,705.32 0.00										219.78
ALL COLL		2,705.32	0.00	0.00	0.00	0.00	0.00	0.00	0.00	2,705.32
LINDIS INTENSISIPI RIVER 0.00 0.00 0.00 2 26,68.00 0.00 0.00 0.00 2.6,68.00 STATE TOTAL 1 0.00 0.00 0.00 26,640.00 0.00 0.00 0.00 26,646.00 CRAN 0.00 0.00 0.00 0.00 0.00 0.00 26,646.00 0.00 0.00 26,646.00 CRAN 0.00 0.00 0.00 0.00 0.00 0.00 26,646.00 0.00 0.00 26,646.00 0.00 0.00 26,646.00 0.00 0.00 2,646.00 0.00 0.00 0.00 2,646.00 0.00 0.00 0.00 2,646.00 0.00 0.00 0.00 0.00 0.00 0.00 2,646.00 0.00 0.00 0.00 0.00 0.00 0.00 2,646.00 0.00 0.00 0.00 0.00 0.00 0.00 0.00 0.00 0.00 0.00 0.00 0.00 0.00 0.00 0.00 0.00 0.00 </td <td>SAND CREEK</td> <td>1,000.00</td> <td>0.00</td> <td>0.00</td> <td>0.00</td> <td>0.00</td> <td>0.00</td> <td>0.00</td> <td>0.00</td> <td>1,000.00</td>	SAND CREEK	1,000.00	0.00	0.00	0.00	0.00	0.00	0.00	0.00	1,000.00
MINISTISTIPI RIVER 0.00 0.00 E 25,656.00 0.00 0.00 0.00 25,656.00 STATE TOTAL 1 0.00 0.00 0.00 25,656.00 0.00 0.00 0.00 26,666.00 CIDA GREN ISLAD 0.00 0.00 0.00 0.00 0.00 26,666.00 0.00 0.00 0.00 26,666.00 CIDA GREN ISLAD 0.00 0.00 0.00 0.00 0.00 26,666.00 0.00 0.00 26,666.00 0.00 0.00 26,666.00 0.00 0.00 0.00 2,655. CIDA GREN ISLAD 0.00	STATE TOTAL 5	5,570.22	0.00	0.00	0.00	0.00	219.78	13,070.00	0.00	5,790.00
LAND LAND <thland< th=""> LAND LAND <thl< td=""><td>ILLINOIS MISSISSIPPI RIVER</td><td>0.00</td><td>0.00</td><td>0.00</td><td>E 26,626.00</td><td>0.00</td><td>0.00</td><td>0.00</td><td>0.00</td><td>26,626.00</td></thl<></thland<>	ILLINOIS MISSISSIPPI RIVER	0.00	0.00	0.00	E 26,626.00	0.00	0.00	0.00	0.00	26,626.00
GREEN TRAND 0.00 0.00 0.00 0.00 E 2,971.00 0.00 82.00 440.00 0.00 0.00 2,665. LAKE DOESSA 0.00	STATE TOTAL 1	0.00	0.00	0.00	26,626.00	0.00	0.00	0.00	0.00	26,626.00
LAKE DOESSA 0.00		0.00	0.00	0.00	F 2 571 00	0.00	82.00	410 00	0.00	2 653 0
PRINETTON 0.00										3,134.00
HINNESTIA BELTAWIL PIPESTONE 0.00 0.00 81,720.88 0.00 0.00 0.00 0.00 0.00 0.00 117.72 STATE TOTAL 2 0.00 0.00 81,836.60 0.00 0.00 0.00 0.00 0.00 0.00 117.7 STATE TOTAL 2 0.00 0.00 81,836.60 0.00 0.00 0.00 0.00 0.00 81,836.60 CARSTALLE 0.00 0.00 81,836.60 0.00 0.00 0.00 0.00 282. CARSTALLE 0.00 0.00 0.00 0.00 0.00 0.00 0.00 282. CARSTALLE 0.00 0.00 0.00 0.00 0.00 0.00 0.00 0.00 282. ELSBERY 0.00<									1	794.00
BELTRANK 0.00 0.00 61,720.68 0.00 0.00 0.00 0.00 0.00 117.72 PIPESTORE 0.00 0.00 0.00 117.72 0.00 0.00 0.00 0.00 0.00 0.00 117.72 STATE TOTAL 2 0.00 0.00 0.00 81,858.60 0.00 0.00 0.00 0.00 0.00 0.00 81,858.71 CLARSYILLE 0.00 0.00 0.00 0.00 0.00 0.00 0.00 0.00 81,858.60 0.00 0.00 0.00 81,858.71 ELSSERFY 0.00 0	STATE TOTAL 3	G.00	0.00	0.00	6,499.00	0.00	82.00	410.00	0.00	6,581.0
PIPESTONE 0.00 0.00 117.72 0.00 0.00 0.00 0.00 0.00 117.72 STATE TOTAL 2 0.00 0.00 81,838.60 0.00 0.00 0.00 0.00 81,838.60 MISSDERI CLARSWILLE 0.00 0.00 0.00 81,838.60 0.00 0.00 0.00 0.00 81,838.60 MISSDERI CLARSWILLE 0.00 0.00 0.00 0.00 282.00 0.00 0.00 0.00 282.00 MISSDERI CLARSWILLE 0.00 0.00 0.00 0.00 282.00 0.00 0.00 0.00 282.00 MISSDERI MISSDERIPT RIVER 0.00	MINNESOTA									
NAME Image Image <th< td=""><td></td><td></td><td></td><td></td><td></td><td></td><td></td><td></td><td></td><td>81,720.8</td></th<>										81,720.8
HISSORI CARKSYLLE 0.00 1.286. HISSISTPT RIVER 0.00 <t< td=""><td></td><td>0.00</td><td>0.00</td><td>117.72</td><td></td><td></td><td></td><td></td><td></td><td></td></t<>		0.00	0.00	117.72						
CLARKSVILLE 0.00 0.00 0.00 E 282.00 0.00 0.00 0.00 0.00 1.282. ELSBERRY 0.00 0.00 0.00 1.266.00 0.00 0.00 0.00 1.282. MISSISSIPPI RIVER 0.00 0.00 0.00 10,265.00 0.00 0.00 0.00 0.00 12,075.00 0.00 0.00 0.00 242. STATE TOTAL 4 0.00 0.00 0.00 12,075.00 0.00 0.00 0.00 12,075.00 0.00 0.00 0.00 1,599. DOSON 1,599.32 0.00 0.00 0.00 0.00 0.00 0.00 0.00 1,599. DOSON 120.00 0.00 0.00 0.00 0.00 0.00 0.00 1,599. IDDISON 120.00 0.00 0.00 0.00 0.00 0.00 0.00 0.00 1.00.0 1.120.0 IDDISON 120.00 0.00 0.00 0.	STATE TOTAL 2	0.00	0.00	81,838.60	0.00	0.00	0.00	0.00	0.00	81,838.6
MISSISSIPPI RIVER 0.00 0.00 0.00 0.00 e 10,265. 0.00 0.00 0.00 10,265. WEST QUINCY 0.00		0.00	0.00	0.00	ε 282.00	0.00	0.00	0.00	0.00	282.00
WEST QUINCY 0.00 <td>ELSBERRY</td> <td>0.00</td> <td>0.00</td> <td>. 0.00</td> <td>E 1,286.00</td> <td>0.00</td> <td>0.00</td> <td>0,00</td> <td>0.00</td> <td>1,286.0</td>	ELSBERRY	0.00	0.00	. 0.00	E 1,286.00	0.00	0.00	0,00	0.00	1,286.0
STATE TOTAL 4 0.00 0.00 12,075.00 0.00 0.00 0.00 12,075.00 NONTANA BULL MOUNTAIN 1,599.32 0.00 0.00 0.00 0.00 0.00 0.00 12,075.00 0.00 0.00 0.00 12,075.00 0.00 0.00 0.00 0.00 12,075.00 0.00 0.00 0.00 0.00 0.00 0.00 12,075.00 0.00	MISSISSIPPI RIVER	0.00	0.00	0.00	E 10,265.00	0.00	0.00	0.00	0.00	10,265.0
MONTANA BULL MONTAIN 1,599.32 0.00 0.00 0.00 0.00 0.00 0.00 0.00 1,599. DOSSN 120.00 0.00 0.00 0.00 0.00 0.00 0.00 0.00 120.00 0.00 120.00 0.00 120.00 0.00	WEST QUINCY	0.00	0.00	0.00	E 242.00	0.00	0.00	0.00	0.00	242.00
BULL MOUNTAIN 1,599.32 0.00 0.00 0.00 0.00 0.00 0.00 0.00 1,599.32 DODSON 120.00 0.00 0.00 0.00 0.00 0.00 0.00 0.00 120.00 FOX LAKE 160.00 0.00 0.00 0.00 0.00 0.00 0.00 0.00 120.00 FREEZEDUT LAKE 434.80 0.00 0.00 0.00 0.00 0.00 0.00 0.00 0.00 120.00 JUDITH RIVER 234.49 0.00	STATE TOTAL 4	0.00	0.00	0.00	12,075.00	0.00	0.00	0.00	0.00	12,075.00
DODSON 120.00 0.00	MONTANA BILLI MOLINITATIN	1 599.32	0.00	0.00	0.00	0.00	0.00	0.00	0.00	1,599.3
FOX LAKE 160.00 0.00										120.00
FREEZEDUT LAKE 434.80 0.00 0.00 0.00 0.00 0.00 0.00 0.00 434.30 JUDITH RIVER 254.49 0.00 0.00 0.00 0.00 0.00 0.00 0.00 234.30 SUN RIVER 4,144.83 0.00 0.00 0.00 0.00 0.00 0.00 0.00 4,144.33 STATE TOTAL 6 6,693.44 0.00<										160.0
JUDITH RIVER 254.49 0.00<										434.8
SUN RIVER 4,144.83 0.00 0.00 0.00 0.00 0.00 0.00 4,144.83 STATE TOTAL 6 6,693.44 0.00 0.00 0.00 0.00 0.00 0.00 0.00 6,693.44 NEVADA STILLWATER 0.00 0.00 0.00 0.00 0.00 0.00 0.00 63,544.00 63,544.00 63,544.00 63,544.00 63,544.00 63,544.00 63,544.00 63,544.00 63,544.00 63,544.00 63,544.00 63,544.00 64,144.83 63,544.00 64,144.83 64,144.8				· · ·						234.4
NEVADA STILLWATER D.00 0.00 0.00 0.00 0.00 0.00 0.00 0.0		4,144.83	0.00	0.00	0.00	0.00	0.00	0.00	0.00	4,144.8
STILLWATER 0.00 0.00 0.00 0.00 0.00 0.00 0.00 63,544.00 63,544.	STATE TOTAL 6	6,693.44	0.00	0.00	0.00	0.00	0.00	0.00	0.00	6,693.4
STATE TOTAL 1 0.00 0.00 0.00 0.00 0.00 0.00 63,544.00 63,544.00		0.00	0.00	0.00	0.00	0.00	0.00	0.00	63,544.00	63,544.00
	STATE TOTAL 1	. 0.00	0.00	0.00	0.00	0.00	0.00	0.00	63,544.00	63,544.00

TABLE 5 - COORDINATION AREAS

STATE AND UNIT	RESERVE		ACQUIRED FEDERAL	BY OTHER AGENCY	DEVISE OR	PURCH	ASED	AGREEMEN EASEMENT	TOTAL ACRES
SIAL AND UTLI	SOLE OR PRIMARY	SECONDARY	SOLE OR PRIMARY	SECONDARY	GIFT	ACRES	COST (\$)	OR LEASE	ACRES
NEW YORK LIDO BEACH	0.00	0.00	22.42	0.00	0.00	0.00	0.00	0.00	22.42
STATE TOTAL 1	0.00	0.00	22.42	0.00	D.00	0.00	0.00	0.00	22.42
North Dakota Lake Washington	3.68	0.00	0.00	0.00	0,00	0.00	0.00	0.00	3.68
STATE TOTAL 1	3.68	0.00	0.00	0.00	0.00	0.00	0.00	0.00	3.68
OREGON GOVERNMENT ISLAND	1.79	0.00	0.00	0.00	0.00	0.00	0.00	0.00	1.79
OCHOCO RESERVOIR	40.00	0.00	0.00	0.00	0.00	0.00	0.00	0.00	40.00
SUMMER LAKE	7,127.65	0.00	0.00	0.00	0.00	0.00	0.00	0.00	7,127.65
STATE TOTAL 3	7,169.44	0.00	0.00	0.00	0.00	0.00	0.00	0.00	7,169.44
utah Desert lakes	880.00	0.00	1,741.23	0.00	0.00	0.00	0.00	0.00	2,621.23
ROCK ISLAND	1.74	0.00	0.00	0.00	0.00	0.00	0.00	0.00	1.74
TOPAZ LAKE	3,662.13	0.00	480.00	0.00	0.00	0.00	0.00	0.00	4,142.13
STATE TOTAL 3	4,543.87	0.00	2,221.23	0.00	0.00	0.00	0.00	0.00	6,765.10
WASHINGTON		0.00	0.00	0.00	0.00	0.00	0.00	0,00	4,957.23
COLOCKUM	4,957.23 5,787.00	0.00	0.00	0.00	0.00	0.00	0.00	0.00	5,787.00
MARROWSTONE	16.25	0.00	0.00	0.00	0.00	0.00	0.00	0.00	16.25
METHOW	3,037.97	0.00	0.00	0.00	0.00	0.00	0.00	0.00	3,037.97
PHALON LAKE	, 9.70	0.00	0.00	0.00	0.00	0.00	0.00	0.00	9.70
SHERMAN CREEK	560.00	0.00	0.00	0.00	0.00	0.00	0.00	0.00	560.00
SINLAHEKIN	2,833.83	0.00	0.00	0.00	0.00	0.00	0.00	0.00	2,833.83
SUNNYSIDE	320.00	0.00	0.00	0.00	0.00	0.00	0.00	0.00	320.00
STATE TOTAL 8	17,521.98	0.00	0.00	0.00	0.00	0.00	0.00	0.00	17,521.98
WISCONSIN NECEDAH	33.18	0.00	55,260.72	0.00	0.00	379.35	0.00	0.00	55,673.25
STATE TOTAL 1	33.18	0.00	55,260.72	0.00	0.00	379.35	0.00	0.00	55,673.25
WYOMING EAST FORK	3,432.04	0.00	0.00	0.00	0.00	0.00	0.00	0.00	3,432.04
GREYS RIVER	927.31	0.00	0.00	0.00	0.00	0.00	0.00	0.00	927.31
OCEAN LAKE	0.00	0.00	0.00	R 10,539.14	0.00	0.00	0.00	0.00	10,539.14
SHERIDAN	160.00	0.00	0.00	0.00	0.00	0.00	0.00	0.00	160.00
SYBILLE	681.44	0.00	0.00	0.00	0.00	0.00	0.00	0.00	681.44
TONGUE RIVER	551.05	0.00	0.00	0.00	0.00	.00	0.00	0.00	551.05
STATE TOTAL 6	5,751.84	0.00	0.00	10,539.14	0.00	0.00	0.00	0.00	16,290.98
GRAND TOTAL 50	56,586.61	0.00	139,342.97	55,739.14	0.00	681.13	13,480.00	63,544.00	315,893.85

E - CORPS OF ENGINEERS - DEPARTMENT OF THE ARMY P. - BUREAU OF RECLAMATION - DEPARTMENT OF THE INTERIOR

TABLE 6 - ADMINISTRATIVE SITES

	RESERVE		ACQUIRED E		DEVISE	PURCI	HASED	AGREEMENT	TOTAL
STATE AND UNIT	SOLE OR PRIMARY	SECONDARY	SOLE OR PRIMARY	SECONDARY	OR GIFT	ACRES	COST (\$)	EASEMENT OR LEASE	ACRES
ALASKA									
BETHEL	5.08	0.00	0.00	0.00	0.00	2.08	63,600.00	0.00	7.16
BETTLES	0.00	0.00	0.00	0.00	0.00	0.00	0.00	1.74	1.74
COLD BAY HANGAR	0.00	0.00	0.00	0.00	0.00	0.00	0.00	. 39	. 39
DILLINGHAM	0.00	0.00	0.00	0.00	0.00	13.73	499,900.00	0.00	13.73
EMMONAK	0.00	0.00	0.00	0.00	0.00	0.00	0.00	. 17	. 17
FAIRBANKS HANGAR	0.00	0.00	0.00	0.00	0.00	0,00	0.00	2.04	2.04
FAIRBANKS OFFICE WILDLIFE	0.00	0.00	1.89	0.00	0.00	. 26	2,024.05	0.00	2.15
FAIRBANKS WAREHOUSE	.64	0.00	0.00	0.00	0.00	0.00	0.00	0.00	.64
FORT YUKON	.52	0.00	0.00	0.00	0.00	0.00	0.00	.19	.71
GALENA	.44	0.00	0.00	0.00	0.00	2.99	50,100.00	0.00	3.43
HOMER	0.00	0.00	0.00	0.00	.75	57.80	1,009,000.00	0.00	58.55
JUNEAU DOCK	0.00	0.00	0.00	0.00	0.00	0.00	0.00	. 67	. 67
JUNEAU HANGAR	0.00	0.00	0.00	0.00	0.00	0.00	0.00	1.06	1.06
	0.00	0.00	0.00	0.00	0.00	0.00	0.00	. 46	. 46
KENAI HANGAR KETCHIKAN	0.00	0.00	0.00	0.00	0.00	0.00	0.00	. 91	.91
KING SALMON	0.00	0.00	0.00	0.00	0.00	0.00	0.00	.31	.31
KODIAK	6.29 2.04	0.00	0.00	0.00	0.00	5.42	64,800.00	0.00	11.71
KODIAK FLOAT PLANE		0.00	0.00	0.00	0.00	0.00	0.00	0.00	2.04
	0.00	0.00	0.00	0.00	0.00	0.00	0.00	. 06	.06
KODIAK OFFICE	0.00	0.00	0.00	0.00	36.00	0.00	0.00	0.00	36.00
KOTZEBUE	0.00	0.00	0.00	0.00	0.00	. 50	209,500.00	0.00	. 50
KUSTATAN RIVER	0.00	0.00	0.00	0.00	0.00	0.00	0.00	7.00	7.00
LAKE HOOD SEAPLANE BASE	14.90	0.00	0.00	0.00	0.00	0.00	0.00	2.26	17.16
LEWIS RIVER	0.00	0.00	0.00	0.00	0.00	0.00	0.00	6.00	6.00
MCGRATH	0.00	0.00	0.00	0.00	0.00	2.44	51,000.00	0.00	2.44
MCLEES LAKE	0.00	0.00	D.00	0.00	0.00	0.00	0.00	.01	.01
MORTENSENS CREEK	0.00	0.00	0.00	0.00	0.00	0.00	0.00	1.50	1.50
PILOT POINT	0.00	0.00	0.00	0.00	0.00	0.00	0.00	5.00	5.00
SOLDOTNA AIRPORT	0.00	0.00	0.00	0.00	0.00	0.00	0.00	3.92	3.92
ST. GEORGE	D.00	0.00	0.00	0.00	0.00	0.00	0.00	1.00	1.00
ST. PAUL	0.00	0.00	0.00	0.00	0.00	0.00	0.00	1.11	1.11
ток	0.00	0.00	0.00	0.00	0.00	17.88	45,000.00	0.00	17.88
WHITEFISH LAKE	D.DO	0.00	0.00	0.00	0,00	0.00	0.00	. 50	. 50
STATE TOTAL 33	29.91	0.00	1.89	0.00	36.75	103.10	1,994,924.05	36.30	207.95
ARIZONA CABEZA PRIETA	10.00	0.00	0.00	0.00			OF 700 00	0.00	10.77
KOFA	10.00	0.00	0.00	0.00	0.00	. 44	25,300.00	0.00	10.44
KUFA	0.00	0,00	0.00	0.00	0.00	1.00	2.00	0.00	1.00
STATE TOTAL 2	10.00	0.00	0.00	0.00	0.00	1.44	25,302.00	0.00	11.44
CALIFORNIA SAN SIMEON (B) *	0.00	0.00	0.00	0.00	0.00	0.00	0.00	0.00	0.00
STATE TOTAL 0	0.00	0.00	0.00	0.00	0.00	0.00	0.00	0.00	0.00
COLORADO NAT'L BLACK-FOOTED FERRET	c.oo	0.00	0.00	0.00	0.00	40.05	32,000.00	0.00	40.05
STATE TOTAL 1	0.00	0.00	0.00	0.00	0.00	40.05	32,000.00	0.00	40.05
AWAII HAWAII	0.00	0.00	. 23	0.00	0.00	0.00	0.00	0.00	. 23
MAKENA BEACH	0.00	0.00	0.00	0.00	0.00	0.00	0.00	. 50	. 50
OLINDA	0.00	0.00	4.20	0.00	0.00	0.00	0.00	0,00	4.20
STATE TOTAL 3	0.00	0.00	4,43	0.00	0.00	0.00	0.00	. 50	4.93

TABLE 6 - ADMINISTRATIVE SITES

STATE AND UNIT	RESERVE		ACQUIRED B FEDERAL A		DEVISE OR	PURCI	ASED	AGREEMENT EASEMENT	TOTAL
STATE AND UNIT	SOLE OR PRIMARY	SECONDARY	SOLE OR PRIMARY	SECONDARY	GIFT	ACRES	CDST (\$)	OR LEASE	AURLS
IOWA MCGREGOR	0.00	0.00	0.00	0.00	0,00	4.33	155,000.00	0.00	4.33
STATE TOTAL 1	0.00	0.00	0.00	0.00	0.00	4.33	155,000.00	0.00	4.33
KANSAS GREAT PLAINS NATURE CTR	0.00	0.00	0.00	0.00	0.00	8.33	400,000.00	6.22	14.55
STATE TOTAL 1	0.00	0.00	0.00	0.00	0.00	8.33	400,000.00	6.22	14.55
MICHIGAN LAMPREY EEL	0.00	0.00	0.00	0.00	0.00	0.00	0.00	1.00	1.00
STATE TOTAL 1	0.00	0.00	0.00	0.00	0.00	0.00	0.00	1.00	1.00
NEW MEXICO SAN ANDRES	0.00	0.00	0.00	0.00	0.00	2.16	14,000.00	0.00	2.16
STATE TOTAL 1	0.00	0.00	0.00	0.00	0.00	2.16	14,000.00	0.00	2.16
OREGON CLARK R. BAVIN (A)	0.00	0.00	0.00 0.00	D.00 0.00	0.00	0.00	0.00 0.00	4.02	4.02
KLAMATH LAKEVI EW	0.00	0,00	. 25	0.00	0.00	0.00	0.00	0.00	. 25
STATE TOTAL 3	10.04	0.00	. 25	0.00	0.00	0.00	0.00	4.02	14.31
WASHINGTON MOSES LAKE	0.00	0.00	. 83	0.00	0.DD	0.00	0.00	0.00	. 83
STATE TOTAL 1	0.00	0,00	. 83	0.00	0.00	0.00	0.00	0.00	. 83
WEST VIRGINIA NCTC/TRAINING CENTER	0.00	0.00	0.00	0.00	0.00	865.74	7,949,045.00	0.00	865.74
STATE TOTAL 1	0.00	0.00	0.00	0.00	0.00	865.74	7,949,045.00	0.00	865.74
GRAND TOTAL 48	49.95	0.00	7.40	0.00	36.75	1,025.15	10,570,271.05	48.04	1,167.29

(A) - FISH AND WILDLIFE FORENSICS LAB (B) - OPERATED BY USGS/BRD * - NOT COUNTED

STATE AND UNIT	RESERVED PUBLIC D		ACQUIRED FEDERAL		DEVISE OR	PURCH	ASED	AGREEMENT	TOTAL. ACRES
STATE AND UNIT	SOLE OR PRIMARY	SECONDARY	SOLE OR PRIMARY	SECONDARY	GIFT	ACRES	COST (\$)	OR LEASE	
ARIZONA									
ALCHESAY	0.00	0.00	0.00	0.00	0.00	0.00	0.00	20.83	20.83
WILLIAMS CREEK	0.00	0.00	0.00	0.00	0.00	0.00	0,00	91.89	91.89
WILLOW BEACH	0.00	R 47.81	0.00	0.00	0.00	0.00	0.00	0.00	47.81
STATE TOTAL 3	0.00	47.81	0.00	0.00	0.00	0.00	0.00	112.72	160.53
ARKANSAS									
GREERS FERRY	0.00	0.00	0.00	E 31.97	0.00	D.00	0.00	0.00	31.97
MAMMOTH SPRING	0.00	0.00	0.00	0.00	0.00	36.84	55,925.00	0.00	36.84
NORFORK	0.00	0.00	0.00	E 46.00	0.00	0.00	0.00	0.00	46.00
STATE TOTAL 3	0.00	0.00	0.00	77.97	0.00	36.84	55,925.00	0.00	114.81
CALIFORNIA									
COLEMAN	0.00	0.00	55.28	0.00	0.00	. 22.52	153,221.00	62.97	140.77
LIVINGSTON STONE	0.00	0.00	0.00	0.00	0.00	0.00	0.00	.04	.04
TEHAMA-COLUSA (D) *	0.00	0.00	0.00	R 350.00	0.00	0.00	0.00	0.00	350.00
STATE TOTAL 2	0.00	0.00	55.28	350.00	0.00	22.52	153,221.00	63.01	490.81
COLORADO	40.00	0.00	100.17	0.00	0.00	0.00	0.00	7.57	1/1 71
HOTCHKISS	10.00	0.00	129.17	0.00	0.00	0.00	0.00	2.54	141.71
LEADVILLE	2,966.34	0.00	0.00	0.00	0.00	98.79	14,400.00	.75	3,065.88
STATE TOTAL 2	2,976.34	0.00	129.17	0.00	0.00	98.79	14,400.00	3.29	3,207.59
FLORIDA									
WELAKA	0.00	0.00	385.04	0.00	0.00	0.00	0.00	0.00	385.04
STATE TOTAL 1	0.00	0.00	385.04	0.00	0.00	0.00	0.00	0.00	385.04
GEORGIA									
BOGINN (A)*	0.00	0.00	0.00	0.00	106.89	20.12	10.00	0.00	127.01
CHATTAHOOCHEE FOREST	0.00	0.00	0.00	F 44.80	0.00	0.00	0.00	0.00	44.80
WARM SPRINGS (H)	0.00	0.00	0.00	0.00	18.97	37.24	24,916.00	0.00	56.21
STATE TOTAL 2	0.00	0.00	0.00	44.80	125.86	57.36	24,926.00	0.00	228.02
IDAHO									
CLEARWATER FISH HATCHERY (A) *	0.00	0.00	17.62	0.00	0.00	0.00	0.00	1.33	18.95
DWORSHAK	0.00	0.00	0.00	0,00	0.00	0.00	0.00	23.54	23.54
EAGLE FISH (I) *	0.00	0.00	1.21	0.00	0.00	0.00	0.00	. 18	1.39
HAGERMAN	0.00	0.00	0.00	0.00	0.00	78.79	4,566.22	0.00	78.79
KOOSKIA	125.20	0.00	0.00	0.00	0.00	3,25	1.00	8.99	137.44
MAGIC VALLEY (A) *	0.00	0.00	25.46	0.00	0.00	0.00	0.00	16.98	42.44
MCCALL (A) *	0.00	0.00	10.91	0.00	0.00	0.00	0.00	19.05	29.96
SAWTOOTH (A) *	0.00	0.00	71.66	0.00	0.00	0.00	0.00	11.63	83.29
STATE TOTAL 3	125.20	0.00	126.86	0.00	0.00	82.04	4,567.22	81.70	415.80
KENTUCKY					-				
WOLF CREEK	0.00	0.00	0.00	E 20.47	0.00	0.00	0.00	0.00	20.47
STATE TOTAL 1	0.00	0.00	0.00	20.47	0.00	0.00	0.00	0.00	20.47
LOUISIANA	0.00	0.00	0.00	0.00	0.00	96.99	3,954.95	0.00	96.99
STATE TOTAL 1		0.00	0.00	0.00	0.00	96.99	3,954.95	0.00	96.99

STATE AND UNIT	RESERVED PUBLIC D		ACQUIRED FEDERAL		DEVISE OR	PURCH	ASED	AGREEMENT	TOTAL
	SOLE OR PRIMARY	SECONDARY	SOLE OR PRIMARY	SECONDARY	GIFT	ACRES	COST (\$)	OR LEASE	
MAINE									
CRAIG BROOK	0.00	0.00	0.00	0.00	0.00	134.65	2,000.00	0.00	134.65
GREEN LAKE	0.00	0.00	0.00	0.00	0.00	128.86	32,000.00	1.00	129.86
	2 0.00	0.00	0.00	0.00	0.00	263.51	34,000.00	1.00	264.51
MASSACHUSETTS									
BERKSHIRE	0.00	0.00	0.00	0.00	136.90	0.00	2,500.00	0.00	136.90
NORTH ATTLEBORD	0.00	0.00	0.00	0.00	228,48	.06	1,500.00	0.00	228.54
RICHARD CRONIN	0.00	0.00	0.00	0.00	59.69	0.00	0.00	D.00	59.69
STATE TOTAL	2 0.00	0.00	0.00	0.00	425.07	.06	4,000.00	0.00	425.13
MICHIGAN	0.00	0.00	0.00	- 17	0.00	0.00	0.00	0.00	1. 17
HIAWATHA FOREST	0.00	0.00	0.00	F 6.67 0.00	0.00 116.84	0.00	0.00	0.00	6. <i>6</i> 7 116.84
JORDAN RIVER PENDILLS CREEK	0.00	0.00	0.00	F 1,646.65	0.00	84.81	4,000.00	0.00	1,731.46
	5 D.00	0.00	0.00	1,653.32	116.84	84.81	4,000.00	0.00	1,854.97
SIME ISIAL		0.00	0.00	1,033152			.,,,,,,,,,,,,,,,,,,,,,,,,,,,,,,,,,,,,,,		
MISSISSIPPI							4		
MERIDIAN (A)	* 0.00	0.00	0.00	0.00	105.86	0.00	0.00	0.00	105.86
PRIVATE JOHN ALLEN	D.00	0.00	0.00	0.00	0.00	28.40	1,990.00	0.00	28,40
STATE TOTAL	1 0.00	0.00	0.00	0.00	105.86	28.40	1,990.00	0.00	134.26
MISSOURI NEOSHO	0.00	0.00	0.00	0.00	0.00	261.33	46,027.97	11.50	272.83
	1 0.00	0.00	0.00	0.00	0.00	261.33	46,027.97	11.50	272.83
	0.00	0.00	0.00	0.00	0.00	201.33	-10,027.37		
MONTANA									
BOZEMAN (F)	* 0.00	0.00	0.00	0.00	42.79	130.30	4,565.00	. 28	173.37
CRESTON	0.00	0.00	73.56	0.00	0.00	0.00	0.00	0.00	73.56
ENNIS	0.00	0.00	0.00	0.00	0.00	160.00	4,000.00	9.32	169.32
STATE TOTAL	2 0.00	0.00	73.56	0.00	42.79	290.30	8,565.00	9.60	416.25
NEVADA									
ARMAGOSA PUPFISH (D)	* 0.00	LM 159,28	0.00	0.00	0.00	0.00	0.00	0.00	159.28
LAHONTAN	0.00	0.00	0.00	0.00	0.00	24.84	12,200.00	11.06	35.90
MARBLE BLUFF (D)	* 0.00	0.00	0.00	R 623.20	0.00	0.00	0.00	0.00	623.20
STATE TOTAL	1 0.00	159.28	0.00	623.20	0.00	24.84	12,200.00	11.06	818.38
NEW HAMPSHIRE									
MERRIMACK RIVER (D)	* 0.00	0.00	0.00	0.00	0.00	8.00	24,000.00	0.00	8.00
NASHUA	0.00	0.00	0.00	0.00	0.00	39.40	4,000.00	0.00	39.40
	1 0.00	0.00	0.00	0.00	0.00	47.40	28,000.00	0.00	47.40
NEW MEXICO									
DEXTER (G)	0.00	0.00	0.00	0.00	0.00	640.00	3,265.90	. 93	640.93
MORA (G)	0.00	0.00	0.00	0.00	0.00	116.79	241,000.00	2.00	118.79
STATE TOTAL	2 0.00	0.00	0.00	0.00	0.00	756.79	244,265.90	2.93	759.72
				1					
NORTH CAROLINA EDENTON	0.00	0.00	0.00	0.00	0.00	63.59	30,000.00	0.00	63.59
EDENTION MCKINNEY LAKE (A)		0.00	408.07	0.00	0.00	14,20	72,000.00	0.00	422.27
LIGNATIONAL (A)	0.00	0.00	-100.07	0.00	0.00	17.64	,	0.00	10-0-0 mil

	1	RESERVE	D FROM	ACQUIRED	BY OTHER		[
STATE AND UNIT		PUBLIC		FEDERAL		DEVISE OR	PURCH	ASED	AGREEMENT	TOTAL ACRES
SIAL AND ONLY		SOLE DR PRIMARY	SECONDARY	SOLE OR PRIMARY	SECONDARY	GIFT	ACRES	COST (\$)	OR LEASE	Nones
North Dakota	1									
BALDHILL DAM	(D) *	0.00	0.00	. 0.00	E 37.10	0.00	0.00	0.00	0.00	37.10
GARRISON DAM		0.00	0.00	0.00	E 186.40	0.00	0.00	0.00	0.00	186.40
VALLEY CITY		0,00	0.00	0.00	0.00	71.49	0.00	0.00	. 93	72.42
STATE TOTAL	2	0.00	0.00	0.00	223.50	.71.49	0.00	0.00		295.92
OKLAHOMA										
TISHOMINGO		0.00	0.00	0.00	0.00	0.00	230.95	99,137.00	3,428.55	3,659.50
STATE TOTAL	1	0.00	0.00	0.00	0.00	0.00	230.95	99,137.00	3,428.55	3,659.50
OREGON										
EAGLE CREEK		40.00	LM 560.00	0.00	0.00	0.00	126.37	17,000.00	1.03	727.40
IRRIGON SATELLITES	(A) *	0.00	0.00	18.14	0.00	0.00	0.00	0.00	1.27	19.41
LOOKINGGLASS	(A) *	0.00	0.00	13.49	0.00	0.00	0.00	0.00	0.00	13.49
WARM SPRINGS		0.00	0.00	0,00	0.00	0.00	0.00	0.00	84.79	84.79
STATE TOTAL	2	40.00	560,00	31.63	0.00	0.00	126.37	17,000.00	87.09	845.09
PENNSYLVANIA										
ALLEGHENY		0.00	0.00	0.00	E 45.04	0.00	0.00	0.00	0.00	45.04
LAMAR STATE TOTAL	(H) 2	0.00	0.00	0.00	0.00	0.00	177.21	30,557.31	0.00	222.25
STATE TUTAL	2	0.00	0.00	0.00	43.04	0.00	(77.2)	16. 160,00	0.00	
SOUTH CAROLINA										
BEARS BLUFF		0.00	0.00	30,40	0.00	0.00	0.00	0.00	0.00	30.40
ORANGEBURG		0.00	0.00	0.00	0.00	0.00	50.65	6,578.40	0.00	50.65
ORANGEBURG COUNTY	(D) *	0.00	0.00	0.00	0.00	134.01	46.65	7,500.00	0.00	180.66
STATE TOTAL	2	0.00	0.00	30.40	0.00	134.01	97.30	14,078.40	0.00	261.71
South Dakota										
D.C. BOOTH	(E) *	0.00	0.00	0.00	0.00	0,00	10.67	4,100.00	.12	10.79
GAVINS POINT		C.00	0.00	0.00	E 581.00	0.00	0.00	0.00	0.00	581.00
STATE TOTAL	1	0.00	0.00	0.00	581.00	0.00	10.67	4,100.00	.12	591.79
TENNESSEE										
DALE HOLLOW	1	0.00	0.00	0.00	E 38.51	0.00	0.00	0.00	0.00	38.51
ERWIN		0.00	0.00	0.00	0.00	0.00	32.25	2,693.34	0.00	32.25
STATE TOTAL	2	0.00	0.00	0.00	38.51	0.00	32,25	2,693.34	0.00	70.76
TEXAS										
INKS DAM		0.00	0.00	0.00	0.00	84.70	0.00	0.00	89.20	173.90
SAN MARCOS	(G)	0.00	0.00	0.00	0.00	115.78	0.00	0.00	2.79	118.57
UVALDE		0.00	0,00	0.00	0.00	100.00	0.00/	0.00	1.06	101.06
STATE TOTAL	3	0.00	0.00	0.00	0.00	300.48	0.00	0.00	93.05	393.53
UTAH										
JONES HOLE		465.55	0.00	0.00	0.00	0.00	0.00	0.00	66.30	531.85
OURAY	(3)	0.00	0.00	0.00	0.00	0.00	0.00	0.00	0.00	0.00
STATE TOTAL	2	465.55	0.00	0.00	0.00	0.00	0.00	0.00	66.3D	531.85
VERMONT										
PITTSFORD		0.00	0.00	0.00	0.00	0.00	35.09	13,010.00	0.00	35.09
WHITE RIVER		0.00	0.00	0.00	0.00	0.00	53.50	133,320.00	15.00	68.50

STATE AND UNIT		RESERVED PUBLIC D		ACQUIRED FEDERAL		DEVISE OR	PURCH	IASED	AGREEMENT EASEMENT	TOTAL ACRES
SINE NO UNI		SOLE OR PRIMARY	SECONDARY	SOLE OR PRIMARY	SECONDARY	GIFT	ACRES	COST (\$)	OR LEASE	ACRES
VERMONT									×	
STATE TOTAL	2	0.00	0.00	0.00	0.00	0.00	88.59	146,330.00	15.00	103.59
VIRGINIA										
HARRISON LAKE		0.00	0.00	0.00	0.00	0.00	444.73	116,368.50	0.00	444.73
PAINT BANK	(A) *	0.00	0.00	0.00	0.00	0.00	0.00	51,500.00	0.00	0.00
WYTHEVILLE	(A) *	0.00	0.00	0.00	0.00	0.00	(.00)	52,000.00	0.00	(.00
STATE TOTAL	1	0.00	0.00	0.00	0.00	0.00	444.73	219,868.50	0.00	444.73
WASHINGTON										
ABERNATHY	(C) *	0.00	0.00	0.00	0.00	0.00	98.52	10,789.00	3.10	101.62
CARSON		0.00	F 220.00	0.00	0.00	0.00	0.00	0.00	0.00	220.00
ENTIAT		0.00	0.00	34.27	0.00	0.00	0.00	0.00	.08	34.35
LEAVENWORTH		0.00	0.00	861.15	0.00	11.40	4.07	84,000.00	.43	877.05
LITTLE WHITE SALMON		0.00	0.00	211.39	0.00	0.00	203.78	474,563.00	17.42	432.59
LYONS FERRY	(A) *	0.00	0.00	110.28	0.00	0.00	0.00	0.00	28.61	138.89
MAKAH		0.00	0,00	0.00	0.00	0.00	0.00	0.00	81.85	81.85
NISQUALLY	(B) *	0.00	0.00	0.00	0.00	0.00	0.00	0.00	155.81	155.81
QUILCENE		0.00	0.00	0.00	0.00	3.38	29.36	341,530.00	12.52	45.26
QUINAULT		0.00	0.00	81.37	0.00	0.00	0.00	6,510.00	15.06	96.43
SPRING CREEK		0.00	0.00	0.00	E 24.20	0.00	55.70	87,475.00	9.67	89.57
TUCANNON	(A) *	0.00	0.00	16.82	0.00	0.00	0.00	0.00	32.10	48.92
WILLARD		0.00	0.00	0.00	0.00	0.00	80.10	6,750.00	3.70	83.80
WINTHROP		0.00	0.00	41.56	0.00	0.00	0.00	0.00	12.37	53.93
STATE TOTAL	10	0.00	220.00	1,356.84	24.20	14.78	471.53	1,011,617.00	372.72	2,460.07
WEST VIRGINIA				÷						
WHITE SULPHUR SPRINGS		0.00	0.00	0.00	0.00	0.00	23.24	2,500.00	0.00	23.24
STATE TOTAL	1	0.00	0.00	0.00	0.00	0.00	23.24	2,500.00	0.00	23.24
WISCONSIN	(1)	0.00	0.00	0.00	0.00	0.00	0.05	0.02	0.00	0.00
genda Iron River	(1)	0.00	0.00	0.00	0.00	0.00	0.00 880.83	0.00	0.00	0.00 880.83
		0.00	0.00					285,480.00		
STATE TOTAL	2	0.00	0.00	0.00	0.00	0.00	880.83	285,480.00	0.00	880.83
WYOMING										
JACKSON	(2)	0.00	0.00	0.00	0.00	0.00	0.00	0.00	0.00	0.00
SARATOGA		0.00	0.00	0.00	0.00	0.00	118.73	174,800.00	1.21	119.94
STATE TOTAL	2	0.00	0.00	0.00	0.00	0.00	118.73	174,800.00	1.21	119.94
GRAND TOTAL	69	3,607.09	987.09	2,596.85	3,682.01	1,337.18	4,932.17	2,750,204.59	4,361.78	21,504.17

(A) - HATCHERY MANAGED/OPERATED BY STATE
 (B) - HATCHERY MANAGED/OPERATED BY TRIBE
 (C) - FISH TECHOLOGY CENTER
 (D) - OTHER NON-MATIONAL FISH HATCHERY OR FISHERIES FACILITY
 (E) - HISTORIC NATIONAL FISH HATCHERY
 (F) - FISH TECHOLOGY AND FISH HATCHERY
 (G) - NATIONAL HATCHERY AND FISH TECHNOLOGY CENTER
 (H) - NATIONAL FISH HATCHERY, FISH TECHNOLOGY CENTER
 (H) - NATIONAL FISH HATCHERY, FISH TECHNOLOGY CENTER AND FISH HEALTH CENTER
 (I) - FISH HEALTH LAB MANAGED/OPERATED BY STATE

(1) - LOCATED ON THE UPPER MISSISSIPPI REFUGE
 (2) - LOCATED ON THE NATIONAL ELK REFUGE
 (3) - LOCATED ON THE OURAY NATIONAL WILDLIFE REFUGE

E - CORPS OF ENGINEERS, DEPARTMENT OF THE ARMY F - FOREST SERVICE, DEPARTMENT OF AGRICULTURE LM - BUREAU OF LAND MANGEMENT, DEPARTMENT OF THE INTERIOR R - BUREAU OF RECLAMATION, DEPARTMENT OF THE INTERIOR

* - NOT COUNTED AS A NATIONAL FISH HATCHERY

TABLE 8 - WILDERNESS AREAS IN NATIONAL WILDLIFE REFUGES

UNITS ALSO INCLUDED IN TABLE 3

WILDERNESS NAME	WILDERNESS ACRES 1,300,000.00 81,340.00 175.00 455.00 2,832.00 32.00 250,000.00 25,855.00 65.00	REFUGE ACRES 3,465,246.79 0.00 0.00 0.00 0.00 0.00 0.00 0.00 0	NUMBER 96-487 91-504 91-504 93-632 91-504 91-504 96-487	DATE 12-02-80 10-23-70 10-23-70 01-03-75 10-23-70 10-23-70
SEA) ER ISLAND AND	81,340.00 175.00 455.00 2,832.00 32.00 250,000.00 25,855.00	0.00 0.00 0.00 0.00 0.00 0.00	91-504 91-504 93-632 91-504 91-504	10-23-70 10-23-70 01-03-75 10-23-70
SEA) ER ISLAND AND	81,340.00 175.00 455.00 2,832.00 32.00 250,000.00 25,855.00	0.00 0.00 0.00 0.00 0.00 0.00	91-504 91-504 93-632 91-504 91-504	10-23-70 10-23-70 01-03-75 10-23-70
:) :R ISLAND :AND	175.00 455.00 2,832.00 32.00 250,000.00 25,855.00	0.00 0.00 0.00 0.00	91–504 93–632 91–504 91–504	10-23-70 01-03-75 10-23-70
) ER ISLAND AND	455.00 2,832.00 32.00 250,000.00 25,855.00	D.00 0.00 0.00	93-632 91-504 91-504	01-03-75
R ISLAND AND	2,832.00 32.00 250,000.00 25,855.00	0.00 0.00 0.00	91–504 91–504	10-23-70
AND	32.00 250,000.00 25,855.00	0.00	91-504	
-	250,000.00 25,855.00	0.00		10-22 7
	25,855.00		96-487	10-23-71
		0.00	1	12-02-80
RIA	65.00		94-557	10-19-76
		0.00	91-504	10-23-70
	5,566.00	0.00	91-504	10-23-70
	910,000.00	0.00	96-487	12-02-80
BEATTIE	8,000,000.00	19,285,922.40	96-487	12-02-80
	400,000.00	1,200,017.75	96-487	12-02-80
	1,240,000.00	3,850,321.21	96487	120280
	307,981.76	311,075.78	96-487	12-02-8
	1,354,247.00	1,908,178.23	96-487	12-02-80
	400,000.00	3,550,000.53	96487	12-02-8
	240,000.00	2,150,002.01	96-487	12-02-80
	2,270,799.79	4,098,740.94	96-487	12-02-80
SKY	1,300,000.00	19,166,094.48	96-487	12-02-80
,			96-487	12-02-80
	18,689,348.55	58,985,600.12		<u> </u>
RIETA	803,418.00	860,041.32	101-628	11-28-90
	14,606.00	30,279.82	101-628	11-28-90
REFUGE WILDERNESS	9,220.00	17,809.76	101-628	11-28-90
			101-628	11-28-90
				1
				Γ
	2,143.80	11,036.10	94-557	10-19-76
	2,143.80	11,036.10		1
I	141.00	211,00	93-550	12-26-74
				10-31-94
	5,836.00		103-433	10-31-94
				I
SSIVE	2,560.00	3,065.88	96-560	12-22-80
	2,560.00	3,065.88		1
· · · · · · · · · · · · · · · · · · ·				T
EYS	379.00	891.15	92-364	08-07-77
WITZKA	23, 578. 93	30,842.91	94-557	10-19-76
	1,900.00	192,787.68	93-632	01-03-75
	20.24	20.24	91-504	10-23-70
		6,388.28	94-557	10-19-70
				01-03-7
				10-19-7
				01-03-7
				10-23-7
			1	10-23-7
ISLAND	17,350.00	5,575,95	21-304	10-23-/1
	SKY PRIETA PRIETA REFUGE WILDERNESS	400,000.00 240,000.00 2,270,799.79 1,300,000.00 600,000.00 600,000.00 18,689,348.55 PRIETA 803,418.00 14,606.00 . REFUGE WILDERNESS 9,220.00 516,200.00 1,343,444.00 E 2,143.80 2,143.80 9,172.00 ASSIVE 2,560.00 EYS 379.00 SAY 20.24 ING* 1,900.00 SAY 2,560.00 EYS 379.00 SAY 20.24 ING* 2,560.00 EYS 379.00 SAY 20.24 ING* 2,560.00 EYS 379.00 SAY 20.24 ING* SAY 20.24 <td>400,000.00 3,550,000.53 240,000.00 2,150,002.01 2,270,799.79 4,098,740.94 5KY 1,300,000.00 18,689,348.55 58,985,600.12 PRIETA 803,418.00 860,041.32 30,279.82 . REFUGE WILDERNESS 9,220.00 11,343,444.00 1,574,610.90 2,143.80 11,036.10 2,143.80 11,036.10 2,143.80 11,036.10 2,143.80 11,036.10 2,143.80 11,036.10 2,143.80 11,036.10 2,143.80 11,036.10 2,143.80 11,036.10 2,143.80 11,036.10 2,143.80 11,036.10 3,195.00 7,235.34 5,836.00 7,998.19 9,172.00 15,404.53 MITZKA 23,578.93 30,842.91 KEYS 3,799.00 891.15 MITZKA 23,578.93 30,842.91 KEYS 1,900.00 192,787.68 AY <t< td=""><td>400,000.00 3,550,000.53 96-487 240,000.00 2,150,002.01 96-487 2,270,799.79 4,098,740.94 96-487 600,000.00 19,166,094.48 96-487 600,000.00 96-487 96-487 13,609,348.55 58,985,600.12 96-487 2010,000.00 96-487 96-487 14,606.00 30,279.82 101-628 14,606.00 30,279.82 101-628 1,343,444.00 1,574,610.90 101-628 2,143.80 11,036.10 94-557 2,143.80 11,036.10 94-557 3,195.00 7,255.34 103-433 3,195.00 7,255.41 103-433 9,172.00 15,404.53 103-433 3,195.00 7,255.19 103-433 9,172.00 3,065.88 96-560 2,560.00 3,065.88 96-560 2,560.00 3,065.88 96-560 2,560.00 3,065.88 96-560 2,560.00 3,065.88 96-560</td></t<></td>	400,000.00 3,550,000.53 240,000.00 2,150,002.01 2,270,799.79 4,098,740.94 5KY 1,300,000.00 18,689,348.55 58,985,600.12 PRIETA 803,418.00 860,041.32 30,279.82 . REFUGE WILDERNESS 9,220.00 11,343,444.00 1,574,610.90 2,143.80 11,036.10 2,143.80 11,036.10 2,143.80 11,036.10 2,143.80 11,036.10 2,143.80 11,036.10 2,143.80 11,036.10 2,143.80 11,036.10 2,143.80 11,036.10 2,143.80 11,036.10 2,143.80 11,036.10 3,195.00 7,235.34 5,836.00 7,998.19 9,172.00 15,404.53 MITZKA 23,578.93 30,842.91 KEYS 3,799.00 891.15 MITZKA 23,578.93 30,842.91 KEYS 1,900.00 192,787.68 AY <t< td=""><td>400,000.00 3,550,000.53 96-487 240,000.00 2,150,002.01 96-487 2,270,799.79 4,098,740.94 96-487 600,000.00 19,166,094.48 96-487 600,000.00 96-487 96-487 13,609,348.55 58,985,600.12 96-487 2010,000.00 96-487 96-487 14,606.00 30,279.82 101-628 14,606.00 30,279.82 101-628 1,343,444.00 1,574,610.90 101-628 2,143.80 11,036.10 94-557 2,143.80 11,036.10 94-557 3,195.00 7,255.34 103-433 3,195.00 7,255.41 103-433 9,172.00 15,404.53 103-433 3,195.00 7,255.19 103-433 9,172.00 3,065.88 96-560 2,560.00 3,065.88 96-560 2,560.00 3,065.88 96-560 2,560.00 3,065.88 96-560 2,560.00 3,065.88 96-560</td></t<>	400,000.00 3,550,000.53 96-487 240,000.00 2,150,002.01 96-487 2,270,799.79 4,098,740.94 96-487 600,000.00 19,166,094.48 96-487 600,000.00 96-487 96-487 13,609,348.55 58,985,600.12 96-487 2010,000.00 96-487 96-487 14,606.00 30,279.82 101-628 14,606.00 30,279.82 101-628 1,343,444.00 1,574,610.90 101-628 2,143.80 11,036.10 94-557 2,143.80 11,036.10 94-557 3,195.00 7,255.34 103-433 3,195.00 7,255.41 103-433 9,172.00 15,404.53 103-433 3,195.00 7,255.19 103-433 9,172.00 3,065.88 96-560 2,560.00 3,065.88 96-560 2,560.00 3,065.88 96-560 2,560.00 3,065.88 96-560 2,560.00 3,065.88 96-560

TABLE 8 - WILDERNESS AREAS IN NATIONAL WILDLIFE REFUGES

UNITS ALSO INCLUDED IN TABLE 3

		WILDERNESS	REFUGE	PUBLIC LAW	
STATE AND UNIT	WILDERNESS NAME	ACRES	ACRES	NUMBER	DATE
FLORIDA	· .			1	
STATE TOTAL		51,252.17	542,812.58		
GEORGIA					
BLACKBEARD ISLAND	BLACKBEARD ISLAND	3,000.00	5,617.64	93-632	10-23-70
OKEFENOKEE	OKEFENOKEE	353,981.00	391,401.99	93-429	10-01-74
WOLF ISLAND	WOLF ISLAND	5,125.82	5,125.82	93-632	01-03-75
STATE TOTAL		362,106.82	402,145.45		
ILLINOIS					
CRAB ORCHARD	CRAB ORCHARD	4,050.00	43,888.52	94-557	10-19-76
STATE TOTAL		4,050.00	43,888.52		
LOUISIANA					
BRETON	BRETON	5,000.00	9,047.00	93-632	01-01-75
LACASSINE	LACASSINE	3,345.60	34,378.77	94-557	10-19-76
STATE TOTAL		8,345.60	43,425.77		
MAINE					
MODSEHORN	BARING UNIT	4,680.00	27,680.45	93-632	01-03-75
	BIRCH ISLANDS UNIT	6.00		91-504	10-23-70
	EDMUNDS UNIT	2,706.00		91-504	10-23-70
STATE TOTAL		7,392.00	27,680.45		
MASSACHUSETTS					
MONOMOY	MONOMOY	2,420.00	2,701.85	91-504	10-23-70
STATE TOTAL		2,420.00	2,701.85		
MICHIGAN			· ·		
HURON	HURON ISLANDS	147.50	146.85	91-504	10-23-70
MICHIGAN ISLANDS	MICHIGAN ISLANDS	12.00	597.39	91-504	10-23-70
SENEY	SENEY	25,150.00	95,244.81	91-504	10-23-70
STATE TOTAL		25,309.50	95,989.05		-1
MINNESOTA	· ·				
AGASSIZ	AGASSIZ	4,000.00	61,500.93	94-557	10-19-76
TAMARAC	TAMARAC	2,180.00	35, 191.38	94557	10-19-76
STATE TOTAL		6,180.00	96,692.31		- I
MISSOURI					
MINGO	MINGD	7,730.00	21,745.86	94~557	10-19-76
STATE TOTAL		7,730.00	21,745.86	1	-1
MONTANA					Τ
MEDICINE LAKE	MEDICINE LAKE	11,366.00	31,484.01	94-557	10-19-76
RED ROCK LAKES	RED ROCK LAKES	32,350.00	51,744.41	94-557	10-19-76
UL BEND	UL BEND	20,819.00	56,049.56	94-557	10-19-76
				98140	10-31-83
STATE TOTAL		64,535.00	139,277.98		- J
NEBRASKA					[
FORT NIOBRARA	FORT NIOBRARA	4,635.00	19,132.53	94-557	10-19-76
STATE TOTAL		4,635.00	19,132.53		
NEW JERSEY				1	
EDWIN B. FORSYTHE	BRIGANTINE	6,681.00	45,191.13	93-632	01-03-75
GREAT SWAMP	GREAT SWAMP	3,660.00	7,530.95	90~532	09-28-68
STATE TOTAL		10,341.00	52,722.08		
NEW MEXICO		*****		+	
BITTER LAKE	SALT CREEK	9,621.00	24,608.64	91-504	10-23-70
BOSQUE DEL APACHE	CHUPADEA WILDERNESS AREA	5,289.00	57,191.10	93-632	01-03-75
	INDIAN WELL WILDERNESS AREA	5,139.00		93-632	01-03-75

TABLE 8	3 -	WILDERNESS	ARE	AS IN	NATION	NAL 1	√ILDLIFE	REFUGES
		UNITS A	LSO 1	INCLUE	ED IN	TAB	LE 3	

		WILDERNESS	REFUGE	PUBLIC LAW	
STATE AND UNIT	WILDERNESS NAME	ACRES	ACRES	NUMBER	DATE
NEW MEXICO					
	LITTLE SAN PASCUAL WILDERNESS	19,859.00		93-632	01-03-75
STATE TOTAL	L,,,,,,,,	39,908.00	81,799.74	-	
NORTH CAROLINA					
SWANQUARTER	SWANQUARTER ,	8,784.93	16,411.09	94-557	10-19-7
STATE TOTAL		8,784.93	16,411.09		- F
NORTH DAKOTA			******		
CHASE LAKE	CHASE LAKE	4,155.00	4,449.47	93632	01037
LOSTWOOD	LOSTWOOD	5,577.00	26,903.99	96-632	01-03-7
STATE TOTAL		9,732.00	31,353.46		1
OHIO				1	
WEST SISTER ISLAND	WEST SISTER ISLAND	77.00	80.13	93-632	01-03-7
STATE TOTAL	······································	77.00	80.13		
OKLAHOMA					
WICHITA MOUNTAINS	CHARONS GARDEN UNIT	5,723.00	59,019.60	91-504	10-23-7
	NORTH MOUNTAIN UNIT	2,847.00		91-504	10-23-7
STATE TOTAL	<u></u>	8,570.00	59,019.60		1
OREGON					
OREGON ISLANDS	OREGON ISLANDS	925.06	1,079.61	91-504	10-23-7
				95-450	10-11-7
				104-333	11-12-9
THREE ARCH ROCKS	THREE ARCH ROCKS	15.00	15.00	91-504	10-23-7
STATE TOTAL	· · · · · · · · · · · · · · · · · · ·	925.06	1,094.61		
SOUTH CAROLINA					
CAPE ROMAIN	CAPE ROMAIN	29,000.00	65,224.94	93~632	01-03-7
STATE TOTAL	······································	29,000.00	65,224.94		
WASHINGTON					
COPALIS	WASHINGTON ISLANDS	60.80	60.80	91-504	10-23-7
FLATTERY ROCKS	WASHINGTON ISLANDS	125.00	125.00	91-504	10-23-7
QUILLAYUTE NEEDLES	WASHINGTON ISLANDS	300.20	300.20	91-504	10-23-7
SAN JUAN ISLANDS	SAN JUAN ISLANDS	353.00	448.53	94-557	10-19-7
STATE TOTAL	1	839.00	934.53		
WISCONSIN					
GRAVEL ISLAND	WISCONSIN ISLANDS	27.00	27.00	91-504	10-23-7
GREEN BAY	WISCONSIN ISLANDS	2.00	2.00	91-504	10-23-7
STATE TOTAL		29.00	29.00		
GRAND TOTAL		20,698,845.43	62,290,453.29		

* Located on the Leadville National Fish Hatchery

TABLE 9 - MIGRATORY WATERFOWL REFUGES ON FEDERAL WATER RESOURCE PROJECTS UNITS ALSO INCLUDED IN TABLE 3

STATE AND UNIT	CORPS OF ENGINEERS	BUREAU OF RECLAMATION	TENNESSEE VALLEY AUTHORITY	FISH AND WILDLIFE SERVICE	TOTAL ACRES	
ALABAMA						
CHOCTAW	4,218.00	0.00	0.00	0.00	4,218.00	
EUFAULA	7,929.00	0.00	0.00	24.19	7,953.19	
WHEELER	0.00	0.00	25,674.62	8,756.04	34,430.66	
STATE TOTAL	12,147.00	0.00	25,674.62	8,780.23	46,601.85	
ARIZONA		4 (00.07	0.00	(755 (0)	(05(7)	
BILL WILLIAMS	0.00	1,699.07	0.00	4,355.69	6,054.76	
CIBOLA	0.00	623.38	0.00	7,982.66	8,606.04	
HAVASU	0.00	20,235.28	0.00	10,044.54	30,279.82	
IMPERIAL	0.00	17,166.14	0.00	643.62	17,809.76	
STATE TOTAL	0.00	39,723.87	0.00	23,026.51	62,750.38	
ARKANSAS	15.00	0.00		450 7(0 00	450 (41 7	
WHITE RIVER	45.80	0.00	0.00	158,368.92	158,414.72	
STATE TOTAL	45.80	0.00	0.00	158,368.92	158,414.72	
CALIFORNIA						
CLEAR LAKE	0.00	33,440.00	0.00	15,020.07	46,460.07	
HAVASU	0.00	7,225.34	0.00	10.00	7,235.34	
IMPERIAL	0.00	7,958.19	0.00	0.00	7,958.19	
SONNY BONO SALTON SEA	0.00	23,424.58	0.00	14,234.29	37,658.87	
STATE TOTAL	0.00	72,048.11	0.00	27,264.36	99,312.47	
GEDRGIA						
EUFAULA	3,231.00	0.00	0.00	0.00	3,231.00	
STATE TOTAL	3,231.00	0.00	0.00	0.00	3,231.00	
IDAHO						
DEER FLAT	0.00	9,993.28	0.00	1,272.11	11,265.39	
MINIDOKA	0.00	17,835.19	0.00	2,866.42	20,701.61	
STATE TOTAL	0.00	27,828.47	0.00	4,138.53	31,967.00	
ILLINOIS						
GREAT RIVER	5,490.81	0.00	0.00	1,619.82	7,110.63	
PORT LOUISA	1,466.00	0.00	0.00	4.89	1,470.89	
TWO RIVERS	7,017.00	0.00	0.00	1,016.20	8,033.20	
UPPER MISSISSIPPI RIVER	20,120.00	0.00	0.00	3,312.73	23,432.73	
STATE TOTAL	34,093.81	0.00	0.00	5,953.64	40,047.45	
IDWA						
PORT LOUISA	10,423.94	0.00	0.00	12,199.43	22,623.37	
UPPER MISSISSIPPI RIVER	30,315.00	0.00	0.00	20,724.21	51,039.21	
STATE TOTAL	40,738.94	0.00	0.00	32,923.64	73,662.58	
KANSAS						
FLINT HILLS	18,463.21	0.00	0.00	.15	18,463.36	
KIRWIN	0.00	10,778.00	0.00	0.00	10,778.00	
STATE TOTAL	18,463.21	10,778.00	0.00	. 15	29,241.30	
MINNESOTA						
BIG STONE	254.20	0.00	0.00	11,265.93	11,520.13	
UPPER MISSISSIPPI RIVER	15,420.77	0.00	0.00	18,248.03	33,668.80	
STATE TOTAL	15,674.97	0.00	0.00	29,513.96	45,188.9	
MISSISSIPPI						
PANTHER SWAMP	7,070.45	0.00	0.00	28,201.40	35,271.8	
STATE TOTAL	7,070.45	0.00	0.00	28,201.40	35,271.8	
MISSOURI						
TWO RIVERS	232.00	0.00	0.00	0.00	232.0	
STATE TOTAL	232.00	0.00	0.00	0.00	232.0	
			· · · · · · · · · · · · · · · · · · ·			

TABLE 9- MIGRATORY WATERFOWL REFUGES ON FEDERAL WATER RESOURCE PROJECTS UNITS ALSO INCLUDED IN TABLE 3

STATE AND UNIT	CORPS OF ENGINEERS	BUREAU OF RECLAMATION	TENNESSEE VALLEY AUTHORITY	FISH AND WILDLIFE SERVICE	TOTAL ACRES
MONTANA					
UL BEND	14,823.36	0.00	0.00	41,226.20	56,049.56
STATE TOTAL	543, 123. 50	0.00	0.00	425, 274. 38	968,397.83
NEBRASKA					
NORTH PLATTE	0.00	2,684.81	0.00	788.42	3,473.23
STATE TOTAL	0.00	2,684.81	0.00	788.42	3,473.23
NEVADA					
FALLON	0.00	17,901.94	0.00	0.00	17,901.94
STATE TOTAL	0.00	17,901.94	0.00	0.00	17,901.94
NEW MEXICO					
MAXWELL	0.00	438.52	0.00	3,260.07	3,698.59
STATE TOTAL	0.00	438.52	0.00	3,260.07	3,698.59
NORTH DAKOTA			· · · · · · · · · · · · · · · · · · ·		· · · · · · · · · · · · · · · · · · ·
AUDUBON	14,739.19	0.00	0.00	0.00	14,739.19
STATE TOTAL	14,739.19	0.00	0.00	0.00	14,739.19
OKLAHOMA					
OPTIMA	4,332.81	0.00	0.00	0.00	4,332.81
SALT PLAINS	11,565.28	0.00	0.00	20,491.84	32,057.12
SEQUOYAH	20,800.00	0.00	0.00	0.00	20,800.00
TISHOMINGO	16,464.18	0.00	0.00	0.00	16,464.18
WASHITA	0.00	8,061.81	0.00	13.56	8,075.37
STATE TOTAL	53,162.27	8,061.81	0.00	20,505.40	81,729.48
OREGON			· · · · · · · · · · · · · · · · · · ·		
COLD SPRINGS	0.00	2,679.95	0.00	436.88	3,116.83
MCKAY CREEK	0.00	1,813.00	0.00	23,50	1,836.50
UMATILLA	7,430.37	0.00	0.00	1,477.00	8,907.37
STATE TOTAL	7,430.37	4,492.95	0.00	1,937.38	13,860.70
SOUTH CAROLINA			·····		
TYBEE	100.00	0.00	0.00	0.00	100.00
STATE TOTAL	100.00	0.00	0.00	0.00	100.00
TENNESSEE					···· · · · · · · · · · · · · · · · · ·
CROSS CREEKS	2,442.00	0.00	0.00	6,419.49	8,861.49
TENNESSEE	0.00	0.00	50,830.30	529.16	51,359.46
STATE TOTAL	2,442.00	0.00	50,830.30	6,948.65	60,220.95
TEXAS					
HAGERMAN	11,319.84	0.00	0.00	0.00	11,319.84
STATE TOTAL	11,319.84	0.00	0.00	0.00	11,319.84
WASHINGTON		****			
COLUMBIA	0.00	2,662.00	0.00	26,934.27	29,596.27
MCNARY	11,895.00	0.00	0.00	3,630.70	15,525.70
UMATILLA	13, 209. 50	0.00	0,00	1,666.33	14,875.83
STATE TOTAL	25,104.50	2,662.00	0.00	32,231.30	59,997.80
WISCONSIN					
UPPER MISSISSIPPI	40,341.00	0.00	0.00	48,994.54	89,335.54
STATE TOTAL	40,341.00	0.00	0.00	48,994.54	88,335.54
WYOMING					
PATHFINDER	0.00	14,512.06	0.00	2,294.84	16,806.90
STATE TOTAL	0.00	14,512.06	0.00	2,294.84	16,806.90
GRAND TOTAL	829,459.85	201,132.54	76,504.92	860,406.32	1,967,503.63

Notes

In addition to the changes noted in the accomplishments on page 6 and those noted below, the figures in our tables may show some changes from previous annual reports. For example, decreases in acreage figures may reflect expired leases, real property disposals made in land exchanges, or property transfers. An increase or decrease may be noted after new property surveys are completed or when additional information is entered into the database after the data has been transmitted from the regions for publication. Other changes result from corrections that are made when errors are found in the historical data previously entered into the database systems or when information was not previously entered into the database (e.g., see Table 3, Don Edwards San Francisco Bay NWR in California where the total acreage is corrected by deleting double entries and Palmyra Atoll NWR in Palmyra Atoll where the calculation of the submerged lands within the 12-mile limit changed).

Table 2A: Negative acreage will appear in Table 2A when we dispose of or transfer more acres than we acquire in that state during the fiscal year. For example, two leases totaling 3,930 acres expired on Alligator River NWR in North Carolina.

Table 3: Four additional refuges were established: Detroit River International Wildlife Refuge in Michigan, Bayou Teche National Wildlife Refuge and Red River National Wildlife Refuge in Louisiana, and Cahaba River National Wildlife Refuge in Alabama. Public Law 107-91 includes the existing 327-acre Wyandotte NWR in the boundary of the Detroit River International Wildlife Refuge. The Wyandotte Refuge will no longer appear in this report but the acreage is included in the Detroit River IWR (also see Accomplishments section of this report). In addition to establishing four new refuges, the Service expanded the existing Northern Tallgrass Prairie National Wildlife Refuge in Minnesota into the State of Iowa. Although the new acreage will appear under Iowa, it is not counted as a new refuge.

Tables 3 and 4: The report summarizes Farm Service Agency (formerly Farmers Home Administration), Department of Agriculture, units in Table 3 by state and in Table 4 by state and county. These entries, identified as "FSA Interest" consist of lands or interests in lands acquired from the Farm Service Agency that are not located within existing project boundaries. We include FSA units in state and county acreage totals, but do not count them as separate units.

Table 4: The Waterfowl Production Areas are units of the National Wildlife Refuge System established under the Migratory Bird Conservation Act. For purposes of this report, the acreage of the WPAs are rolled up by county in each state and the total number of NWRS Waterfowl Production Area units are shown as the total number of approved counties with WPA acres.

A new Minnesota Waterfowl Production Area County, Waseca, is added to Table 4 under the Minnesota Valley Wetland Management District.

Table 6: We conveyed an excess bunkhouse building in the village of Kaktovik to the local community. The bunkhouse is on land owned by the village.

Table 7: The Ouray hatchery in Utah is counted as a National Fish Hatchery but it is located on the Ouray National Wildlife Refuge and the acreage is included in Table 3 rather than Table 7.

The Hagerman National Fish Hatchery in Idaho is managed by the Service, but the remainder of the land is managed by the State and appears in Table 5 as the Hagerman Coordination Area. In Fiscal Year 1996 the majority of real property at the 130-acre New London National Fish Hatchery (NFH) was transferred to the State of Minnesota to be used by the State for fishery resources management in accordance with Public Law 104-25. The remaining 2.5 acres were transferred in Fiscal Year 2002 and no longer appear in this report (not previously counted as a national fish hatchery). Also, a 32.07-acre lease from the Mescalero Tribe was terminated, and the Mescalero NFH in New Mexico will no longer appear in this report.

Table 8: An additional 4,247 acres were acquired within the Wilderness area of the Kenai National Wildlife Refuge in Alaska.

U.S. Fish & Wildlife Service Division of Realty http://realty.fws.gov

January 2003

